# TOWN OF VERNON CONSERVATION COMMISSION

Meeting Notice

Monday, August 16, 2021, 7:00 P.M.

Town Hall
14 Park Place, Third Floor

Town Council Chambers

Vernon, CT

### **AGENDA**

1.	Call	to	Order	and	roll	call

- 2. <u>Administrative Actions/Requests</u>
  - 2.1 Amendment(s) to Agenda, if any
  - 2.2 Approval of the Minutes of the March 15, 2021 meeting
  - 2.3 Communications received not related to Agenda items, if any
  - 2.4 Letters sent by Conservation Commission last month, if any
  - 2.5 Organizational considerations
- 3. Open Space Program Update
- 4. New Business
  - 4.1 Pending Inland Wetlands Applications, if any

**IWC 2021-06**, an Application of Ute Winebrenner for a Wetlands Permit at 5 Miller Rd, to install rain garden, rock garden, reconstruction of lake wall, and other landscaping elements in a regulated area.

- 4.2 Pending Planning & Zoning Applications, if any
- 4.3 Natural Resources
  - Vernal Pools
  - Bolton Lakes Issues
  - Non-Point Source Pollution
  - -Open Space/Greenways
- 5. Other Business/Goals/Discussion
  - 5.1 Draft Plan of Conservation and Development (POCD)
- 6. Adjournment

C. Ryan Goad, Chairman Conservation Commission

# **Draft Minutes**

### Town of Vernon, CT Conservation Commission Regular Meeting via Zoom Teleconference Monday, March 15, 2021 at 7:00 PM

RECEIVED VERNON TOWN CLERK

#### **Zoom Weblink Information**

21 APR 13 PM 3: 53

https://us02web.zoom.us/j/87961298391?pwd=N2NZeHpvM2JNdStTMWNza1ZsSlNUdz09

Meeting ID: 879 6129 8391 Passcode: A2j1nF

Dial In Information:

Phone Number: (646) 876-9923 Meeting ID: 879 6129 8391 Passcode: 758750

#### **DRAFT MEETING MINUTES**

1. Call to Order and Roll Call Chairperson Ryan Goad called the meeting to order at 7:00PM.

Regular members present: Ryan Goad, Richard Clark, James Simon

Members absent: Jason Seacat

Staff members present: George McGregor, Town Planner

Recording Secretary: Kathleen Minor

- 2. Administrative Actions/Requests
  - 2.1. Amendment(s) to Agenda none
  - 2.2. Approval of the Minutes of the January 25, 2020 2021 Meeting

Ryan Goad, seconded by James Simon, made a motion to approve the minutes from the January 25, 2021 regular meeting as presented. Motion carried unanimously.

- 2.3. Communications received not related to Agenda items none
- 2.4. Letters sent by Conservation Commission last month

Ryan Goad has had email correspondence with Marty Sitler, Director of Parks and Recreation, regarding commission recruitment posters

- 2.5. Organizational considerations no discussion
- 3. Open Space Program Update

Discussion ensued regarding the future vision of the Conservation Commission's roll in Open Space now that it is maxed.

- 4. New Business
  - 4.1. Review of Pending Planning & Zoning Applications

Application IWC-2101-01, of Richard and Julie Clay for a wetlands permit by commission, for the construction of a +- 2,400 s.f. single-family home located at 58 Wildwood Rd., (Assessors ID: Map 52, Block 0139, Parcel 00050)

James Simon, seconded by Richard Clark, made a motion for Ryan Goad to send an email to the Town Planner with the commission's recommendation to leave existing vegetation along the lake side. Motion carried unanimously.

Application IWC-2101-02, of Pamela Gieras for a wetlands permit by Commission, for the construction of a +2,200 s.f. single-family home located at 7 Beechwood Rd. (Assessors ID: Map 52, Block 140F, Parcel 00005)

No action taken by commission

Application **PZ-2021-02**, of Krause Realty Trust, requesting a zone change for two parcels, one located at 34 Acorn Rd. (Assessor's ID: Map 01, Block 159A, Parcel 00002) and the other located at 42 Acorn Rd. (Assessor's ID: Map 01, Block 159A, Parcel 00001). Both parcels are currently zoned R-27. The requested change is to rezone 1.1457 acres of the

parcels to Commercial, in order to merge that portion into adjacent Commercial land to provide additional inventory parking at an automobile dealership, and to rezone 1.2407 acres of the parcels to Open Space Zone.

Town Planner provided updates to project. No action taken.

#### 4.2. Natural Resources -

- 4.2.1. Vernal Pools No discussion
- 4.2.2. Bolton Lake Issues

Ryan Goad provided updates regarding the status of the Watershed Management Plan and the Small Town Economic Assistance Program (STEAP) Grant being used. An email will be sent to the commission.

Discussion ensued regarding the trails throughout town. Town Planner George McGregor will reach out to the Director of Parks and Recreation, Marty Sitler, and ask him to join a future meeting.

4.2.3. Non-Point Source Pollution - No discussion

#### 5. Other Business/Goals/Discussion

- 5.1. Future Activities No discussion
  - 5.1.1. Annual Goals
  - 5.1.2. Potential Activities
- 5.2. POCD Updates

Town Planner George McGregor updated the commission on the status and progress of the POCD.

**6.** Adjournment – Richard Clark, seconded by James Simon, made a motion to adjourn the meeting at 7:53 PM. Motion carried unanimously.

Respectfully submitted,

Lathleen Munor

Kathleen Minor Recording Secretary

# **APPLICATION 1**



## TOWN OF VERNON

## **INLAND WETLANDS COMMISSION (IWC)**

## **APPLICATION**

This form is to be used to apply to the Vernon Inland Wetlands Commission (IWC) for approval for a redesignation of a wetlands area, a change to the Inland Wetlands and Watercourses Regulations, and/or a permit to conduct a regulated activity in a wetland, watercourse, or upland review area (URA), which are defined as areas within one hundred (100) feet from the boundary of a wetland, watercourse, or intermittent watercourse and areas within two hundred (200) feet from the boundary of Gage's Brook, Hockanum River, Ogden Brook, Railroad Brook, Tankerhoosen River, Valley Falls Pond, Walker Reservoir East, Walker Reservoir West. Any activity that the Commission determines is likely to impact or affect wetlands or watercourses may be considered a regulated activity. **Provide all the information requested.** 

The Applicant must be the property owner, the property owner's agent, the Town of Vernon, or someone with a direct financial interest in the subject property. Said interest shall be explained. If the applicant is not the property owner, written permission for this Application must be obtained from the property owner and submitted by letter signed by the property owner authorizing submission of the Application.

The Applicant understands that the Application is complete only when all information and documents required by IWC have been submitted and that any approval by the IWC relies upon complete and accurate information being provided by the Applicant. Incorrect information provided by the Applicant may make the approval invalid. The IWC may require additional information to be provided by the Applicant.

#### I. APPLICANT (S)

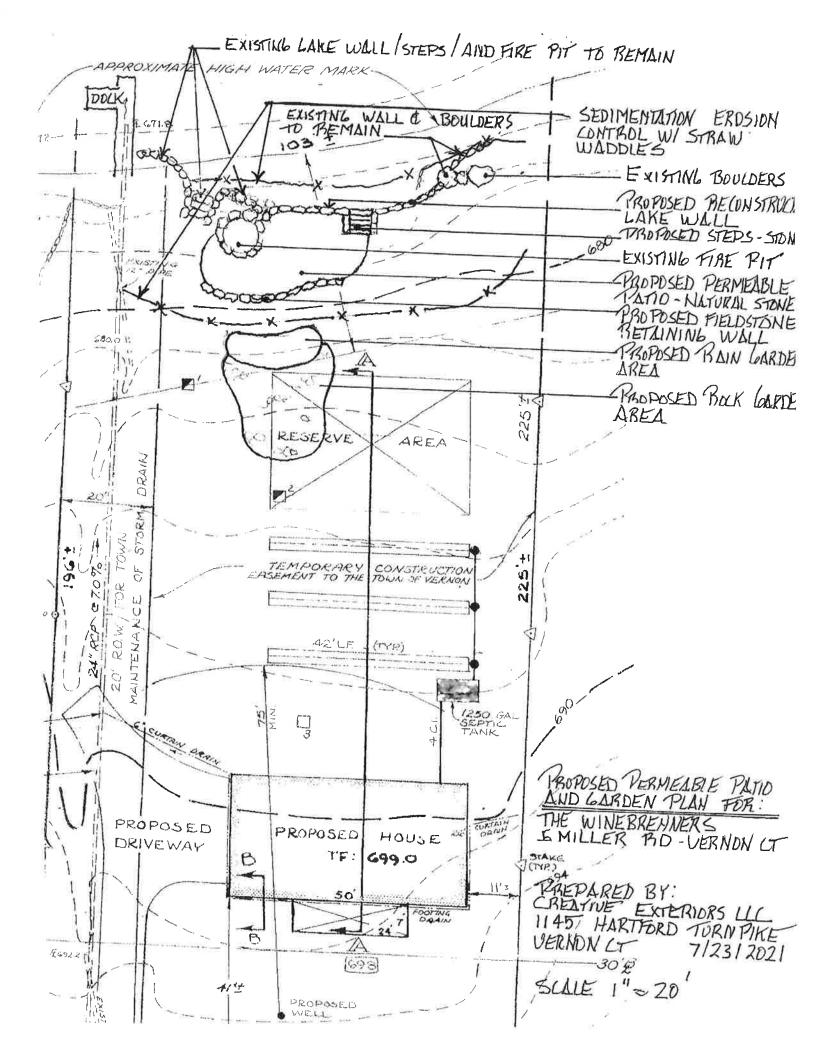
Name:	Ute Winebrenner
Title:	
Company: _	
Address:	5 Miller Rd, Vernon CT 06084
Telephone:	860-791-7938 Fax:
	utebru@hotnail.com
	II. PROPERTY OWNERS
Name:	Ute & Brian Winebreuner
Title:	
Company: _	
Address:	5 Miller Rd
	Vernon CT 06084
	860-791-7938 Fax:
E-mail:	utebvw @ hotmail.com

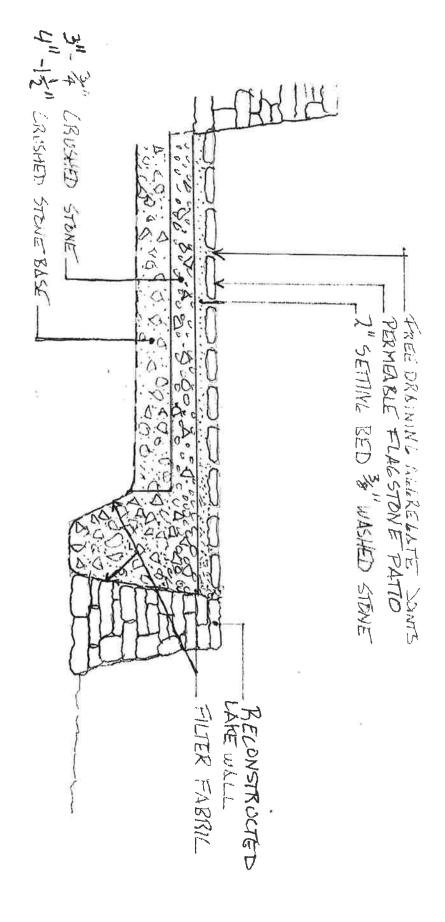
#### III. PROPERTY

Address: 5 Miller Rd, Vernon				
Assessor ID Code: Map # 53 Block # 140 A Lot/Parcel # 0000 4 and				
Land Record Reference to Deed Description: Volume: Page				
USGA Location:				
Circle the Map Quadrangle Name: Manchester # 38 Rockville #39				
Circle the Sub regional Drainage Basin #: 3108 4500 4502 4503				
Zoning District: R-27				
IV. PROJECT				
Project Name:				
Project Contact Person:				
Name:				
Title:				
Company: Creative Exteriors LLC				
Address: 1145 Hartford Turnpike				
Vernon, CT 06066				
Telephone: 860-870-8789 Fax:				
E-mail: creativextile @ sbcglobal, net				
V. PROJECT SUMMARY				
Describe the project briefly in regard to the purpose of the project and the activities that will occur. Attach to this application a complete and detailed description with maps and documentation as required by the "The Town of Vernon Inland Wetlands and Watercourses Regulations".				
Purpose: land scaping				
General Activities: 2 retaining wells, permeable patio, rock garden,				
rain garden				
Regulated Activities:				
Watercourse disturbance (linear feet):				
Wetlands disturbance (acres or sq. ft.):				
Upland Review Area (URA)disturbance:				
Nonregulated activities & activities outside URA:				

## VI. APPLICATION

	Redesignation of Wetlands					
	Amendment of Inland Wetlands and Watercourses Regulations					
	Modification of a Wetlands Redesignation					
-	Wetlands Permit					
	Non-significant activity					
	Significant activity with less than ½ acre site disturbance					
	Significant activity with site disturbance from ½ acre to and including 2 acres					
	Significant activity with site disturbance greater than 2 acres					
	Commission modification of a wetland permit in effect					
	Modification of a wetland permit by ;the Wetlands Agent					
	Approval of a license by the Wetlands Agent for activities in an upland					
-	Appeal of a decision by the Wetlands Agent					
	Subdivision review per CGS Section 8-26					
	Jurisdictional ruling regarding permitted and nonregulated uses					
	Waiver, reduction, or delayed payment of fees (attach statement of justification)					
	Waiver					
	Reduction to \$					
	Delay of payment to					
	VII. CERTIFICATION AND SIGNATURE					
I, the undersigned Applicant or applicant's Agent, hereby certify that I have reviewed the "Town of Vernon Inland Wetlands and Watercourses Regulations" and have prepared this Application with complete and accurate information.						
Property	Owner/Applicant, or Applicant's Agent:					
	whe Winebsenser 7/23/21					
Ар	plicant or Agent Signature Printed Name Date					
Ow	ner's Signature, if different Printed Name Date					
	*					
	TO BE FILLED IN BY THE PLANNING DEPARTMENT					
DATE APPLICATION SUBMITTED						
DATE APPLICATION RECEIVED BY COMMISSION						
IWC F	ILE:					

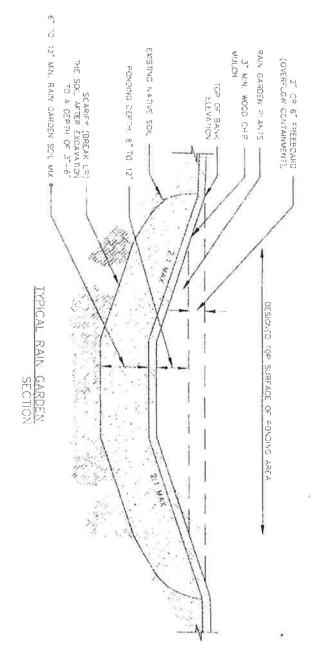


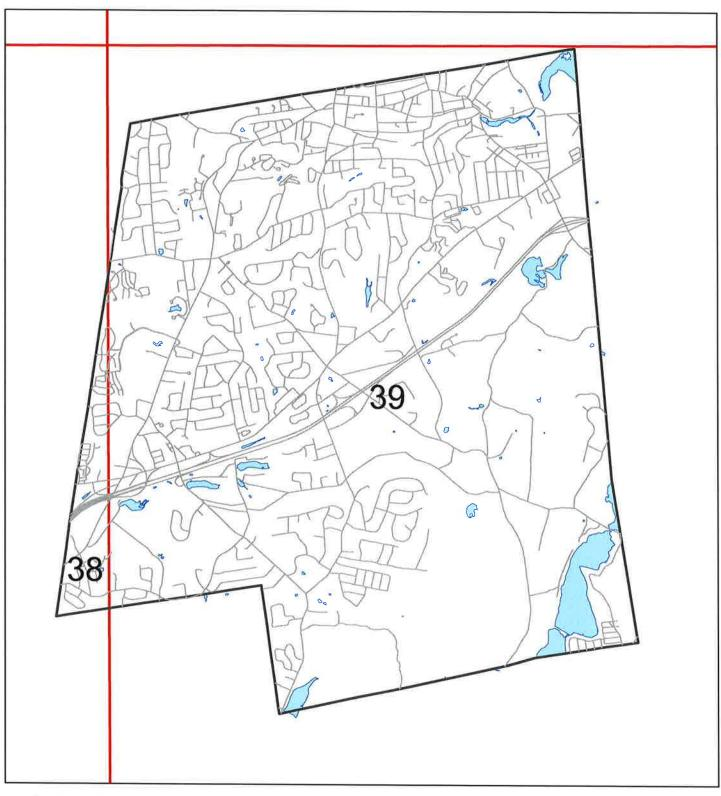


PERMEASIE FLAGSIGNEPATIC SECTION - DETAIL
NOT TO SCALE

# Rain Outden Garling

The following details provide the required dimensions and depths for the construction of the rain garden.





## Legend

Street Center Line

Town Line

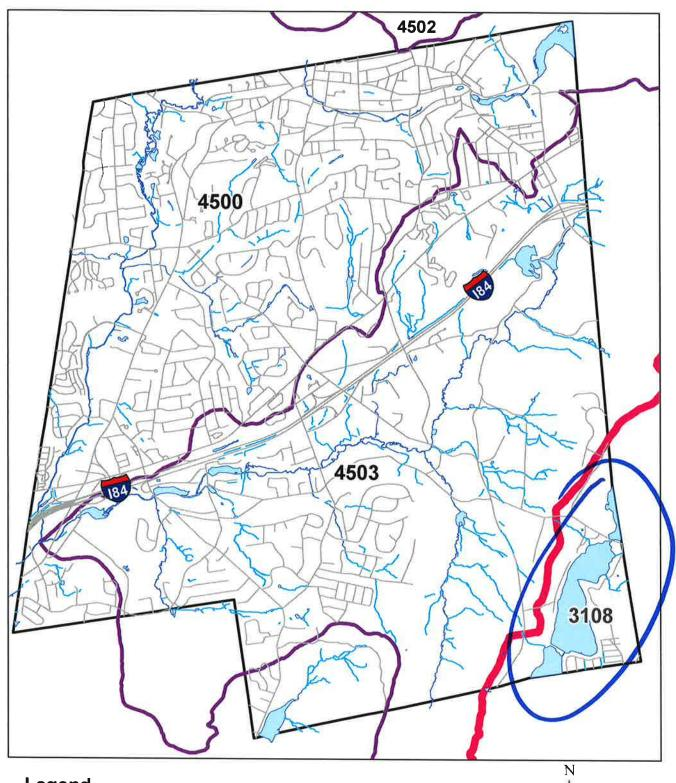
Water Bodies

Quad Index NAD83

**USGS Quadrangles for Vernon, CT** 

38 - Manchester 39 - Rockville





## Legend



Subregional Basin

4503 Basin ID#

## Town of Vernon Subregional Drainage Basins

Source: CT DEP

This map was createdby the Vernon Planning Department June 2010



This map is for information only, and its utilization and verification shall be the sole responsibility of the user. No warranty, expressed or implied, is made by the Town of Vernon as to the accuracy or completeness of this map, nor shall the fact of distribution constitute any such warranty.