



Citizens Block 28-36 Park Place Vernon, Connecticut

Phase I Environmental Site Assessment

Prepared For:

Capitol Region Council of Governments

March 2016

C-10773 March 21, 2016



Mary Ellen Kowalewski Director of Policy and Planning Capitol Region Council of Governments 241 Main Street Hartford, CT 06106

Re: Phase I Environmental Site Assessment Citizens Block 28-36 Park Place Vernon, Connecticut

Dear Ms. Kowalewski,

Please find enclosed the Phase I Environmental Site Assessment (ESA) report for the Citizens Block property located at 28-36 Park Place in Vernon, Connecticut.

We appreciate the opportunity to provide our services. If you have any questions or comments, please contact Jim Olsen at (860) 704-4761 or at JTOlsen@tighebond.com.

Very truly yours,

TIGHE & BOND, INC.

4/220

Harley Langford, LEP Senior Environmental Scientist

James T. Olsen, LEP Vice President

Cover Letter

Section 1 Introduction

1.1	Purpose	1-	1
1.2	Scope of Work	1-	1

Section 2 Site Description

2.1	Location and Legal Description	2-1
2.2	Site and Vicinity Characteristics	2-1
2.3	Current Use	2-1
2.4	Site Improvements	2-1
2.5	Surrounding Area Uses	2-1

Section 3 User Provided Information

3.1	Land Records	3-1
3.2	Specialized Knowledge	3-1
3.3	Common Information	3-1
3.4	Value Reduction of Environmental Issues	3-1
3.5	Owner and Occupant Information	3-1

Section 4 Previous Environmental Reports

Section 5 Records Review

5.1	Standard Environmental Records Search		5-1
	5.1.1	Subject Site	5-2
	5.1.2	Surrounding Properties	5-2
	5.1.3	Orphan Site Summary	5-2
5.2	Additi	onal Environmental Records Sources	5-3
5.3	Physic	cal Setting	5-3
		Soil Information	
	5.3.2	Geology	5-3
		Flood Plain, Wetlands, Aquifer Protection Area, and Natural	
		Diversity Information	
		Groundwater Classification and Flow	
5.4	Histor	ic Use Information	5-4
	5.4.1	Directories	5-4
	5.4.2	Aerial Photographs	5-5
	5.4.3	Topographic Maps	5-6
	5.4.4	Sanborn Fire Insurance Maps	5-6
5.5	Histor	ic Adjoining Property Use	5-7

Section 6 Site Reconnaissance

6.1	Methodology	6-1
6.2	Site Setting	6-1
6.3	Observations	6-1
6.4	PCB and Petroleum Containing Equipment	6-2
6.5	Hazardous Substances and Waste	6-2
6.6	Adjoining Property Observations	6-3

Section 7 Interviews

7.1	Owner .		7-1
7.2	Occupar	nts	7-1
7.3	Local Go	overnment	7-1
	7.3.1 T	Tax Assessor	7-1
	7.3.2 E	Building/Planning/Zoning, and Health Department	7-1
	7.3.3 F	Fire Department	7-2

Section 8 Additional Services

Hazardous Building Materials	8-1
Regulatory Compliance	8-1
Cultural and Historic Resources	8-1
Industrial Hygiene, Indoor Air, and Mold	8-1
Health and Safety	8-1
Ecological Resources and Endangered Species	8-1
	Industrial Hygiene, Indoor Air, and Mold Health and Safety

Section 9 Summary and Recommendations

9.1	Summary	9-1
9.2	Recommendations	9-2

Section 10 Environmental Certification

10.1	Deviations	10-1
10.2	Limitations	10-1
10.3	Reliance	10-2
10.4	Environmental Professional Signature	10-3

Appendices

Appendix A

Figure 1	•
Figure 2	Aerial Photograph
Figure 3	Soils Map
Figure 4	Surficial Material Map
Figure 5	Bedrock Geology Map
Figure 6	Environmental Resources Map
Figure 7	Water Classification Map
Appendix B	Property Cards and User Questionnaire
Appendix C	Site Photographs
Appendix D	EDR Report
Appendix E	Historic Topographic Maps and Historic Aerial Photographs

List of Acronyms and Definitions

AAI	All Appropriate Inquiries
AOC	Area of Concern
MSL	Mean Sea Level
APA	Aquifer Protection Area
AST	Aboveground Storage Tank
ASTM	American Society for Testing and Materials
Bgs	Below Ground Surface
BRRP	Brownfields Remediation and Revitalization Program
CERCLIS	Comprehensive Environmental Response, Compensation
	and Liability Information System
CERC-NFRAP	Comprehensive Environmental Response Compensation and
	Liability Information System Archived sites
CFR	Code of Federal Regulations
CGS	Connecticut General Statute
CL&P	Connecticut Light & Power
COC	Contaminant of Concern
COR	Corrective Action sites
CPCS	Contaminated or Potentially Contaminated sites
CTDEEP	CT Department of Energy and Environmental Protection
DECD	CT Department of Economic and Community Development
DOT	Department of Transportation
Federal EC/IC	Federal Engineering and Institutional Controls
State EC/IC	State Engineering and Institutional Controls
EDR	Environmental Data Resources Inc.
ERNS	Emergency Response Notification System
ESA	Environmental site Assessment
ETPH	Extractable Total Petroleum Hydrocarbons
FEMA	Federal Emergency Management Agency
GA PMC	Groundwater Area Pollutant Mobility Criteria
HBMA	Hazardous Building Martials Assessment
LEP	Licensed Environmental Professional
LUST	Leaking Underground Storage Tank
LWDS	CT Leachate and Waste Water Discharge Inventory Data
	Layer

NPL	National Priorities List
NRCS	Natural Resource Conservation Survey
PAHs	Polycyclic Aromatic Hydrocarbons
PCBs	Polychlorinated Biphenyl's
Pci/L	Picocuries per liter
RCRA	Resource Conservation and Recovery Act
RCRA COR ACT	Recovery Act Corrective Actions
RCRA GEN	RECRIS Generator sites
RCRA TSD	RECRIS Treatment, Storage, and Disposal Facilities
REC	Recognized Environmental Condition
RECRIS	Resource Conservation and Recovery Information System
RSR	Remediation Standard Regulations
SDADB	Site Discovery and Assessment Database
SEAT	Southern Area Transit District
SEC	Significant Environmental Hazard
SPLP	Synthetic Precipitation Leaching Procedure
SVOCs	Semi-Volatile Organic Compounds
SWL	Solid Waste Landfill
USEPA	United States Environmental Protection Agency
USGS	United States Geological Survey
UST	Underground Storage Tank
VCP	Voluntary Remediation Program sites
VIC	Vapor Intrusion Condition
VOCs	Volatile Organic Compounds
WQS	Water Quality Standards
WSS	Web Soil Survey

Section 1 Introduction

1.1 Purpose

Tighe & Bond, Inc. (Tighe & Bond) has completed a Phase I Environmental Site Assessment (ESA) on behalf of the Capitol Region Council of Governments (CRCOG, Client) for the Citizens Block property located at 28-36 Park Place, in Vernon, Connecticut. The site is improved with a three-story, 15,000 square foot brick building constructed circa 1879. The site includes two combined parcels totaling approximately 0.17-acres of land located north of Park Place.

The purpose of the Phase I ESA was to observe site conditions and review site history, past uses, and previous Environmental Assessments. It is our understanding that this Phase I ESA was conducted in order to facilitate the re-use and redevelopment of the site as well as for the planned exterior facade improvements for the on-site building. This project was conducted as part of the MetroHartford Brownfields Assessment Program which is funded by an EPA of Hazardous Substance Grant.

The site location is shown on Figure 1 (Appendix A).

1.2 Scope of Work

The Phase I ESA was conducted in accordance with our proposal dated October 14, 2015. This Phase I ESA was conducted to identify Recognized Environmental Conditions (RECs) (as defined in the Standards of the American Society for Testing and Materials (ASTM) E1527-13 Standard Practice for Environmental Site Assessments) resulting from past or present activities on the site and to determine if surrounding properties have the potential to impact the environmental integrity of the site.

The term REC is used synonymously in this report with the term Area of Concern (AOC), as defined in the Connecticut Department of Energy and Environmental Protection (CTDEEP) *site Characterization Guidance Document, dated September 2007* (revised December 2010) (SCGD).

The assessment consisted of a reconnaissance of accessible areas at the site, a review of State and Federal environmental databases as they pertain to the site and surrounding properties, a review of historical aerial photographs, topographic maps, Sanborn maps, and city directories for the site and surrounding properties, a review of available state and local records, and interviews with individuals knowledgeable about the site.

This Phase I ESA was conducted in a manner consistent with industry standard and practice and in accordance with the Standards of ASTM E1527-13, and the CTDEEP SCGD.

Section 2 Site Description

2.1 Location and Legal Description

The site consists of two adjacent parcels designated with Property Identification Numbers 40-0107-00013 for 28 Park Place and 40-0107-0013B for 34 Park Place, by the Town of Vernon's Tax Assessor's office. According to the Town of Vernon's Tax Assessor's Parcel Maps, 28 Park Place is comprised of approximately 0.0826 acres of land and Parcel 34 Park Place is comprised of approximately 0.0900 acres of land, both parcels referred to as the site. The site is currently owned by the Town of Vernon.

Refer to Figure 1 and Figure 2 for a Site Location Map and an Aerial Photograph, respectively. A copy of the Property Cards are included in Appendix B.

2.2 Site and Vicinity Characteristics

The site is located north of Park Place and improved with a three-story, 15,000 square foot brick building constructed circa 1879. The site is bounded to the west by Elm Street and east by the Vernon Senior Center. The site is bounded to the north by a paved parking lot and to the south by Park Place.

The site and the areas surrounding the site are zoned by the Town of Vernon Zoning Regulations as Downtown Business & Residential.

2.3 Current Use

The site is predominantly unoccupied, with the exception of one tenant space which is currently being used as a town office. The site has been mostly vacant since 1998, but was formerly used as a commercial store-front with residential units on the second and third floors.

2.4 Site Improvements

The site is improved with a three-story, 15,000 square foot brick building constructed circa 1879. A paved parking lot is located on the north end of the site. Access to the site is provided by a paved driveway from Elm Street.

A site aerial is provided as Figure 2. Photographs taken at the time of the site visit are provided in Appendix C.

2.5 Surrounding Area Uses

The following uses were noted for properties abutting the site:

- North: A paved parking lot and multi-family residential property.
- South: Park Place and the town green.
- East: The Vernon Senior Center.
- West: Elm Street and a paved parking lot to a church.

Section 3 User Provided Information

3.1 Land Records

Tighe & Bond did not review deeds for the site as part of this Phase I ESA. A legal title and lien search was also not conducted as part of this scope of work.

Any environmental liens or activity and use limitations information in the possession of the User is required to be reported to the Environmental Professional conducting the Phase I ESA per ASTM E1527-13. According to the Town of Vernon, no environmental liens or activity and use limitations exist for the site.

3.2 Specialized Knowledge

Specialized knowledge is defined by ASTM E1527-13 as "any specialized knowledge or experience that is material to RECs or AOCs in connection with the property."

No information related to "specialized knowledge" for environmental issues was provided by the User as part of this Phase I ESA. Mr. David Smith, Town of Vernon Engineer, was not aware of other former activities at the site.

3.3 Common Information

If the User is aware of any commonly known or reasonably ascertainable information within the local community about the property that is material to RECs or AOCs in connection with the property, it is the User's responsibility to communicate such information. This information may include past uses of the property, specific chemicals that were used on a site, spills or releases, or environmental cleanups that have taken place.

No information related to "common information" for environmental issues was provided by the User as part of this Phase I ESA. Mr. Smith was unaware of spills, releases, or environmental cleanups having taken place at the site.

3.4 Value Reduction of Environmental Issues

In a transaction involving the purchase of a parcel of commercial real estate, the User shall consider the relationship of the purchase price of the property to the fair market value of the property if the property was not affected by hazardous substances or petroleum products. The User should try to identify an explanation for a lower price which does not reasonably reflect fair market value if the property were not contaminated. Mr. Smith is not aware of any value reduction for environmental issues.

3.5 Owner and Occupant Information

According to Mr. Smith, the site is currently owned by the Town of Vernon and is predominantly vacant with the exception of one small occupied office. Refer to Section 7 for a more detailed discussion.

Section 4 Previous Environmental Reports

Previous environmental site assessment reports were not identified for the site. The Town of Vernon provided Tighe & Bond with a July 2003, Eagle Environmental Prerenovation Hazardous Materials Inspection Report. Tighe & Bond is currently conducting a limited Hazardous Building Materials Assessment for the facade improvements that are being planned for the site.

Section 5 Records Review

5.1 Standard Environmental Records Search

A database search report that identifies sites listed on state and federal databases within the ASTM-required radii was obtained for the property from Environmental Data Resources Inc. (EDR) on October 30, 2015. A copy of the complete EDR report is provided as Appendix D.

The report includes the following databases specified by the ASTM Phase I protocol:

<u>Database</u>	Search Radius	<u>Total sites</u> <u>Identified</u>
National Priority List (NPL)	1 mile	0
NPL Delisted	0.5 mile	0
Comprehensive Environmental Response, Compensation and Liability Information System (CERCLIS)	0.5 mile	0
No Further Remedial Action Planned (CERC-NFRAP) Comprehensive Environmental Response Compensation and Liability Information System Archived sites	0.5 mile	0
Resource Conservation and Recovery Information System (RECRIS), Resource Conservation and Recovery Act Corrective Actions (RCRA CORRACT)	1 mile	0
RECRIS Treatment, Storage, and Disposal Facilities (RCRA TSD)	0.5 mile	0
RECRIS Generator sites (RCRA GEN)	0.25 mile	1
Federal Engineering and Institutional Controls (Federal IC/EC)	0.50 mile	0
Emergency Response Notification System (ERNS)	0.12 mile	0
State- and tribal-equivalent CERCLIS	1 mile	8
CT Leachate and Waste Water Discharge Inventory Data Layer (LWDS)	0.25 mile	0
State/Tribal Leaking Underground Storage Tank (LUST)	0.5 mile	8
Regulated State Underground Storage Tank (UST) and Aboveground Storage Tank database (AST)	0.25 mile	9
State Engineering or Institutional Controls (State IC/EC)	0.25 mile	1
Voluntary Remediation Program sites (VCP)	0.5 mile	1
US Brownfields sites	0.5 mile	1
CTDEEP Contaminated and Potentially Contaminated sites (State sites)	0.5 mile	0
CT Significant Environmental Hazard	0.25 mile	0

A description of the databases, additional sources searched, and a complete listing of sites identified on the databases is provided in the EDR report.

Tighe & Bond evaluated the following to determine whether additional environmental records with respect to these facilities, including the orphan (non-geocoded) sites, should be reviewed.

- Case status (i.e., whether a No Further Action letter has been issued or a case has been closed)
- Type of database and whether the presence of soil or groundwater contamination is known
- Distance of the property from the site
- Whether the property is relatively high or lower in elevation to the site based on local topography

Tighe & Bond reviewed the information provided using the above criteria and the findings are discussed in the following sections.

5.1.1 Subject Site

The site was not identified in the environmental databases queried in the EDR report.

5.1.2 Surrounding Properties

Twenty nine properties were identified in the EDR. Of the twenty nine properties, fourteen are located topographically lower in elevation to the site; as such, it is unlikely that releases at these properties would impact the site. Fifteen of these properties identified on the EDR are located topographically higher in elevation to the site; however, only three of these properties have a potential to have an impact on the site due to their database listings and proximity to the site. The information is summarized below.

5.1.2.1 James Wright Precision Products Inc., 4 Park Street – 350 feet East

This property was listed in the Manifest database. On October 4, 1989 one 50-gallon drum of Trichloroethane waste was transported off of the property. The waste was transported by Gold Shield Solvents, a division of Detrex Chemical Industries. No additional information as provided.

5.1.2.2 Grace Bible Baptist Church, 85 Prospect Street - 0.2 miles Northwest

This property was listed on the LUST, Spills, and CPCS databases. On March 3, 1999 a LUST and spill were reported for the contamination of soil found during the removal of a 1,000-gallon heating oil LUST. The listing indicated that 20 tons of contaminated soil were removed. The CPCS database lists the LUST as "Completed".

5.1.2.3 Patrick Forbes, 33 Ellington Avenue – 0.4 miles Northwest

This property was listed on the LUST, Spills, and CPCS databases. On March 30, 1995 a LUST and spill were reported for the contamination of soil found during the removal of a 500-gallon fuel oil UST. According to the listing on the Spills database, ten yards of soil were removed, no groundwater was encountered, and some contaminated soil was left in the tank grave. The CPCS database lists the LUST as "Completed".

5.1.3 Orphan Site Summary

No orphan properties were identified as part of the EDR report.

5.2 Additional Environmental Records Sources

Tighe & Bond visited the CTDEEP Public File Room on October 27, 2015 and conducted a municipal file review on November 6, 2015 to review available files for the site. Information from the municipal file review is included in Section 7. Environmentally pertinent information was not found on file for the site.

5.3 Physical Setting

5.3.1 Soil Information

According to the Natural Resources Conservation Service (NRCS) Web Soil Survey (WSS) for the State of Connecticut (NRCS Webpage, 2009), the soils at the site are identified as urban land. Areas with urban land consist mostly of sites for buildings, paved roads, and parking lots. Slopes range from 0 to 10 percent but are dominantly 0 to 5 percent. Included with this unit are small, intermingled areas of Udorthents; somewhat excessively drained Merrimac soils; well drained Canton, Charlton, and New port soils; and moderately well drained Pittstown, Sudbury, and Sutton soils. Included areas make up about 15 percent of urban land.

Surficial materials underlying the site consist of thin till. A description of this surficial material is as follows:

Thin Till: Areas where till is generally less than 10 to 15 feet thick and including areas of bedrock outcrop where till is absent. Predominately upper till; loose to moderately compact, generally sandy, commonly stony.

A soils map of the site is provided as Figure 3. A surficial materials map of the site is provided as Figure 5.

5.3.2 Geology

According to the *Bedrock Geologic Map of Connecticut* (U.S. Geological Survey, 1985), the site is located within the Middletown Formation. The USGS Mineral resources spatial data for Connecticut on-line describes this unit as heterogeneously interlayered dark to light-gray, generally medium grained gneiss and granofels.

A bedrock geology map of the site is provided as Figure 4.

5.3.3 Flood Plain, Wetlands, Aquifer Protection Area, and Natural Diversity Information

A review of the Federal Emergency Management Agency (FEMA) Flood Insurance Maps indicates that the site is not located within a flood zone. The closest surface water body and 100-year flood zone is the Hockanum River located approximately 600 feet south of the site. According to the National Wetlands Inventory and CTDEEP Wetlands GIS databases, wetlands are not present on the site. Additionally, Mr. Craig Perry, Town of Vernon Wetland Enforcement Officer confirmed that the site is located greater than 600 feet from the closest wetland or waterbody.

Current CTDEEP GIS data for Aquifer Protection Areas (APAs) in Vernon, CT (October, 2015) does not include any final or preliminary APAs within the site or nearby area.

According to the CTDEEP Natural Diversity database, the site is not located within a Natural Diversity Area. The Natural Diversity database represents the approximate

location of endangered, threatened, and special concern species and significant natural communities in Connecticut.

Identified Flood Plains, Wetlands, Aquifer Protection areas, and Natural Diversity areas are provided as Figure 6 (Environmental Resources Map).

5.3.4 Groundwater Classification and Flow

According to the CTDEEP Bureau of Water Management, groundwater at the site is classified as GB. CTDEEP Water Quality Standards (WQS; effective April 12, 1996) indicate that GB groundwater is designated for use for industrial process water and cooling waters and baseflow for hydraulically-connected water bodies and is presumed not suitable for human consumption without treatment. Discharge in GB groundwater areas is restricted to treated domestic sewage, certain agricultural wastes, certain water treatment wastewaters and discharge from septage treatment facilities subject to stringent treatment and discharge requirements, and other wastes of natural origin that easily biodegrade and present no threat to groundwater. Discharge is also restricted to certain other biodegradable wastewaters subject to soil attenuation.

Based on topography of the site, shallow overburden groundwater is inferred to flow generally south towards the Hockanum River.

According to CTDEEP, the Hockanum River and associated ponds are classified as Class B. CTDEEP indicates that Class B surface water is designated for use as potential habitat for fish and aquatic life and wildlife; recreation; navigation; and industrial and agricultural water supply. Discharges are restricted to discharges from public or private drinking water treatment systems, dredging and dewatering, emergency and clean water discharges. Discharges are also restricted to cooling waters and discharges from industrial and municipal wastewater treatment facilities.

Figure 7 shows the water classification areas and surface water bodies for the site.

5.4 Historic Use Information

Historical street directories from 1960 to 2015 were researched at the Connecticut State Library in Hartford, Connecticut on October 27, 2015. Additionally, street directories from 1960 to 2015 were requested as part of the EDR report. Copies of these documents are provided with the EDR report in Appendix D.

5.4.1 Directories

Historical street directories from 1960 to 2015 were researched at the Connecticut State Library in Hartford, Connecticut on October 27, 2015. Additionally, street directories from 1960 to 2015 were requested as part of the EDR report. Below is a summary of the site and surrounding properties. City Directories are provided with the EDR report in Appendix D.

City Directories		
Year	The Site	
1960 to 1974	Park Place is not listed in the City Directories.	
1974	28 Park Place is listed as Vacant, 36 Park Place is listed as Randall F. A. Stationary Co. Inc., and 38 Park Place is listed as Citizens Block.	

Year	The Site	
1976	28 Park Place is listed as The Gift Shop, 36 Park Place is listed as AAA Food Service Equipment Co., and 38 Park Place is listed as Citizens Block.	
1978	28 Park Place is listed as the Hartford Courant, 30 Park Place is listed as Citizens Block, 32 Park Place is listed as The Thrift Shop and residential, and 36 park Place is listed as vacant.	
1981	28 Park Place is listed as The Hartford Courant and residential, 30 Park Place is listed as Citizens Block, 32 Park Place is listed as The Thrift Shop and residential, and 36 Park Place is listed as vacant.	
1983	28 Park Place is listed as the Hartford Courant and residential, 30 Park Place is listed as vacant, 32 Park Place is listed as the Thrift Shop and residential, 34 Park Place is listed as residential, and 36 Park Place is listed as the House of Floor Coverings and residential.	
1985	26 Park Place is listed as the Senior Citizens Center, 28 Park Place is listed as the Hartford Courant, 32 Park Place is listed as the Thrift Shop and residential, 34 and 36 Park Place are listed as No Info.	
1987	28 Park Place is listed as No Info, 32 Park Place is listed as residential, and 36 Park Place is not listed.	
1993 to 1994	28 Park Place is listed as LaRosa Market, 32 Park Place is listed as residential, and 36 Park Place is listed as Gary's Appliance.	
1995 to 1997	28 Park Place has no tenant listed and 36 Park Place is listed as Gary's Appliance.	
1998	28 park Place has no tenant listed, 30 Parks Place is listed as Bills Used Furniture & More, and 36 Park Place is listed as Gary's Appliance.	
1999 to 2002	No tenants are listed for the 28-36 Park Place.	
2003 to 2015	30 Park Place is listed as Rockville Downtown Association. No other tenants are listed for the site.	

City Directories

5.4.2 Aerial Photographs

Historical aerial photographs of the site and surrounding area dated 1934, 1941, 1952, 1959, 1962, 1965, 1977, 1986, 1990, 1995, 2005, 2006, 2008, 2010, and 2012 were reviewed through the EDR report. Below is a summary of the site and surrounding properties. Aerial photographs are included in Appendix E.

Aerial Photographs			
Year	The Site	Surrounding Properties	
1934 to 1977	The site appears developed with the present day building. Park Place and Elm Street are present. The addition on the building is depicted on the north side.	The site is surrounded by commercial and residential properties. The town green is located south of the site across Park Place. A building that appears to be residential is depicted north of the site.	
1986 to 2012	The site appears similar to the 1977 aerial photograph.	The surrounding area appears similar to the 1977 aerial. There is no longer a residential building located north of the site, there is a parking lot.	

5.4.3 Topographic Maps

Historical Topographic Maps dated 1892, 1915, 1944, 1946, 1953, 1967, 1972, and 1984 were reviewed through the EDR report. A summary of the site and surrounding properties is listed below. Topographic maps are included Appendix E.

Topographic Maps		
Year	The Site	Surrounding Properties
1892	The site appears to be approximately 420 feet above mean sea level (MSL). The site slopes south towards the Hockanum River. A building is depicted on the site. Park Place and Elm Street are depicted on this map.	Topography slopes generally south southwest towards the Hockanum River. Several buildings are depicted adjacent to the site along Park Place.
1915	The site appears similar to the 1892 topographic map.	The surrounding area appears similar to the 1892 topographic map. West of the site along the Hockanum River is an area labeled "Power House".
1944	The site appears similar to the 1915 topographic map.	The surrounding area appears similar to the 1915 topographic map. West of the site where the Power House was formerly located is now labeled "Maple St. School".
1946	The site is not visible on this topographic map.	The surrounding area is not visible on this topographic map.
1953	The site appears similar to the 1944 topographic map. The site appears to be approximately 420 feet above MSL and slopes south towards the Hockanum River.	The surrounding area appears similar to the 1944 topographic map and slopes generally south southwest towards the Hockanum River.
1967	The site appears similar to the 1953 topographic map.	The surrounding area appears similar to the 1953 topographic map. The town hall is labeled on this map east of the site.
1972	The site is not visible on the 1967 topographic map.	The surrounding area appears similar to the 1967 topographic map.
1984	The site appears similar to the 1972 topographic map.	The surrounding area appears similar to the 1972 topographic map.

5.4.4 Sanborn Fire Insurance Maps

Sanborn Fire Insurance Maps of the site and surrounding area dated 1885, 1892, 1897, 1903, 1911, 1921, 1946, and 1961 were reviewed through the EDR report. Below is a summary of the site and surrounding properties. Sanborn Fire Insurance Maps are included in Appendix E.

Sanborn Fire Insurance Maps		
Year	The Site	Surrounding Properties
1885	The addresses for the on-site building are labeled 301 through 304 Park Place and 104 Elm Street. Tenants include a post office, two pharmacies, a clothing store, and a tailor. The building also has residential tenants above the commercial stores. The building is labeled as a "brick nogged building".	East of the site is a church and a bank; north is a pharmacy and shed; west is Elm Street, a pharmacy, the Town Clerk and Rockville National Bank; south is Park Place and the Public Square. South of the Public Square across Main Street is a wool mill on the Hockanum River.

Year	The Site	Surrounding Properties
1892	The tenants of the on-site building are the same as the 1885 Sanborn map with the addition of a jewelry stores and an office.	The surrounding area appears similar to the 1885 Sanborn map. East of the church is the Town Hall.
1897	The tenants of the on-site building include a post office, jewelry store, clothing store, dentist and drug store. The building has residential tenants above the commercial stores.	The surrounding area appears similar to the 1892 Sanborn map.
1903	The addresses for the on-site building are now labeled 30 through 38 Park Place. The site is labeled "Citizens Block". The tenants include a clothing and shoe store, a pharmacy, a dentist, and one vacant tenant space. Residential tenants are above the commercial stores.	The surrounding area appears similar to the 1897 Sanborn map. The church and bank building located east of the site has an addition on the northern end labeled "Wesleyan Hall".
1911	The tenants of the on-site building include a house furnishing store, a millinery, a 5&10 store, a dry goods store, pharmacy, and a dentist. Residential tenants are above the commercial stores.	The surrounding area appears similar to the 1903 Sanborn map.
1921	The tenants of the on-site building include a grocery store, butcher shop, dry good store, pharmacy, and dentist. Residential tenants are above the commercial stores.	The surrounding area appears similar to the 1911 Sanborn map.
1946	The tenants of the on-site building are the same as the 1921 Sanborn map. There appears to be an addition on the northern side of the building labeled a store.	The residential building located north of the site is labeled "lodge". The wool mill south of the site along the Hockanum River is no longer depicted on this map. The rest of the surrounding area appears similar to the 1921 Sanborn map.
1961	The tenants of the on-site building include two unlabeled stores, a vacant tenant space, and a paint store in Unit 28.	The surrounding area appears similar to the 1946 Sanborn map.

Sanborn Fire Insurance Maps

5.5 Historic Adjoining Property Use

Historically, properties surrounding the site have consisted of commercial and residential properties. A wool mill was also located along the Hockanum River south of the site from at least 1885 until 1921.

Section 6 Site Reconnaissance

6.1 Methodology

Tighe & Bond conducted a Phase I ESA site reconnaissance on November 6, 2015. Reconnaissance at the site included a walk-through for the purpose of identifying RECs and AOCs. Photographs taken during the reconnaissance are included in Appendix C.

A visual assessment of adjoining properties from the subject property line, public rightsof-way or other vantage points (e.g. aerial photography) including a visual assessment where hazardous substances may be or may have been stored, treated, handled or disposed was also conducted.

6.2 Site Setting

The site was improved with a three-story, 15,000 square foot brick building and a paved parking lot. The site topography and surrounding area slopes south.

6.3 Observations

Tighe & Bond personnel viewed visible and accessible parts of the site and made the following observations:

- The site building was situated on the corner of Park Place and Elm Street. The building had four units from east to west numbered Unit 28, Unit 30, Unit 32, and Unit 36 with entrances along Park Place. The second and third floors of the building contained apartments.
- **Unit 28:** The eastern unit was unoccupied and used as town storage. Storage included town maps, town holiday decorations, boxes, etc. Several plastic trash cans were observed and covered with tarps. These containers were filled with paper maps and the tarps were used to protect the maps from water damage. Soil pots, furniture, and sewing machine tables from former town mills were also observed in this unit. Two refrigerator units were observed along the eastern wall from the former pizza shop. Several ceiling tiles had fallen down and water damage was observed on the ceiling.
- **Unit 30:** This unit was occupied as a town office with a sign labeled "Rockville Downtown Association". The office had a desk, conference table, file cabinets, and office supply storage. A shelving unit was observed outside of the bathroom with several household sized cleaning containers including bathroom cleaner and carpet cleaner. Heating for the unit was electric baseboard heating.
- **Unit 32:** This unit was stairs that led to the upstairs apartment units.
- **Unit 36:** This western unit was unoccupied and used as town storage primarily from town evictions. Storage included furniture, mirrors, boxes, folding chairs, etc. Storage of old town streetlamps were also observed in the back closet. Water damage was observed on several ceiling tiles. Gas ceiling heating units were observed.
- **Basement:** The basement was accessible via stairs in Unit 28. The basement had several utility units including furnaces, water heaters, gas meters, and

electrical panels. Two 275-gallon steel heating oil Above Ground Storage Tanks (ASTs) were observed along the southeastern wall of the basement. The tanks were on their side and raised up above the ground. Staining was observed on the ground below the northern AST. Four bathrooms were observed along the southern wall, one in each unit basement. Areas of the concrete floor were wet and one area in the center of the basement had wet soil. A sump was observed and the concrete floor around the sump beneath the stairs was dug up. Below Unit 32, the southern area of the concrete floor had been dug up. Mr. Wayne Soucier (Town of Vernon Maintenance) indicated that the building had a sewer problem and this area was where the dug up the floor to access the sewer pipe. The concrete floor had not been repaired after the sewer repair. A concrete pad and concrete blocks were observed along the western wall below Unit 36. Several areas of staining were observed along the concrete floor and brick walls.

- **Apartment Units:** The apartment units were accessed by the stairs in Unit 32. The apartment units on the second and third floors varied in size and building materials including floor tile, carpet, ceiling tile, etc. Baseboard heating with electric thermostats were observed in the apartments. Apartment units had individual furnaces and water heaters. Piles of building materials including insulation, doors, and ceiling tile was observed in an apartment unit on the third floor. Several ceiling tiles had fallen down throughout the apartment units and water damage was observed on the ceilings.
- **Inaccessible Area:** The addition on the northern side of the building on the eastern end was inaccessible at the time of the site reconnaissance. The interior of the addition was not observed due to the unsafe integrity of the structure.
- **Exterior:** The site building was located at the corner of Park Place and Elm Street. A storm drain catch basin was observed on Elm Street on the west side of the building. Two fire hydrants were also observed adjacent to the catch basin. A paved driveway form Elm Street provided access to the northern parking lot. A catch basin was observed on the north side of the building in the parking lot. One pad mounted transformer was observed in the parking lot adjacent to the eastern property boundary. The transformer was labeled "NON-PCB" and no staining was observed. Two fire escapes were observed on the exterior of the building on the north and east sides. An alley was observed on the east side of the site between the building and the Vernon Senior Center. The alley was fenced off on either side. A hatch door the basement and an air conditioner unit were observed in the alley. The vent and fill pipes for the two basement ASTs were also observed in the alley on the south side of the building.

Photographs taken during the site reconnaissance are included in Appendix C.

6.4 PCB and Petroleum Containing Equipment

PCB containing equipment was not observed on the site during the site reconnaissance. One pad mounted transformer was observed east of the property line in the paved parking lot. The transformer was labeled "NON-PCB" and no spill or staining were observed around the transformer.

6.5 Hazardous Substances and Waste

Hazardous substances or waste were not observed at the site.

6.6 Adjoining Property Observations

The purpose of the reconnaissance was to observe general land use in the area of the site and confirm the location of the facilities identified on the environmental database search. In general, the surrounding property uses consist commercial and residential properties. The following information pertaining to the adjacent properties was compiled from the site reconnaissance and the Town of Vernon's Tax Assessor GIS database.

- North: A paved parking lot and multi-family residential property.
- South: Park Place and the town green.
- East: The Vernon Senior Center and a church.
- West: Elm Street, a paved parking lot, a church, and commercial properties.

Section 7 Interviews

7.1 Owner

The site is currently owned by the Town of Vernon. Employees of the Town of Vernon, Mr. Wayne Soucier (Maintenance), and Mr. David Smith (Town Engineer), were interviewed as part of this Phase I ESA. Mr. Soucier was present for the site reconnaissance. Mr. Smith completed the User Questionnaire.

Mr. Soucier has worked for the Town of Vernon for approximately 35 years. Mr. Soucier indicated that the building units have been vacant for approximately 25 years and that the most recent commercial tenants included Randal's Stationary Store, an Appliance Repair Shop, and Pizza Shop.

Based on responses included in the User Questionnaire Mr. Smith not aware of any existing or former USTs, spills, and/or releases at the site. Additionally, he has no documentation of on-site environmental violations at a local, state, or federal level.

According to the Town of Vernon there has been no generation or disposal of hazardous materials on or after November 19, 1980. Additionally, no dry cleaning, vehicular body repair, or furniture stripping was conducted on or after May 1, 1967 at the site.

A copy of the user questionnaire is included in Appendix B.

7.2 Occupants

The site is predominantly unoccupied with the exception of one tenant space (Unit 30) occupied as a Town office.

7.3 Local Government

Federal, state, and local agencies were contacted or visited by Tighe & Bond on November 6, 2015 regarding records of environmental concerns, violations, and/or permits.

7.3.1 Tax Assessor

Tighe & Bond reviewed the tax assessor database for the Town of Vernon, CT. Tighe & Bond visited the tax assessor office to review historical property cards for the site. Historical property cards were reviewed for several years from 1981 to 2012 to confirm tenants and ownership of the site. The current property field cards and parcel maps are included in Appendix B.

7.3.2 Building/Planning/Zoning, and Health Department

Tighe & Bond met with personnel from the Building Planning and Zoning Departments to review available files pertaining to the site. Tighe & Bond reviewed several files for the site regarding building permits for electrical work, plumbing, and building renovations. Files indicated that building tenants included Schaefer's Market, Tin Wong Cheung Chinese Food Restaurant, Park Place Pizza, and S&H Green Stamp Store. One permit dated November 17, 1995 was for the replacement of a 275-gallon heating oil AST in the basement. A letter dated February 3, 1999 confirmed that all units were vacant. Environmental issues were not identified for the site.

Tighe & Bond contacted the North Central District Health Department (NCDHD) via phone and conducted a file search on the online database. Environmental issues were not identified for the site.

7.3.3 Fire Department

Tighe & Bond met with personnel from the Fire Marshal's office to review available files pertaining to the site. Tighe & Bond reviewed files for the site regarding smoke detector inspections and inspections for the Tin Wong Cheung Chinese Food Restaurant. Environmental issues were not identified for the site.

Section 8 Additional Services

8.1 Hazardous Building Materials

A Hazardous Building Materials Assessment (HBMA) was not included as part of this Phase I ESA. Tighe & Bond is currently conducting a limited Hazardous Building Materials Assessment for the facade improvements that are being planned for the site.

8.2 Radon

The Connecticut Department of Public Health *Indoor Radon Potential Map of Connecticut* dated 1997 was reviewed to determine radon propensity at the site. The radon potential rating indicates the percentage of tested homes in these areas with basement air radon levels greater than 4.0 picocuries per liter (pCi/L, the USEPA action level). Based on this map, the area in which the site is identified as low to moderate (16%).

As per USEPA guidelines, the only way to assess potential radon gas exposure risks is to conduct a radon assessment. In addition, the USEPA recommends that follow-up tests on buildings should be conducted when major modifications are made either to the building structure or HVAC system or the HVAC system's operation settings.

Radon testing was not conducted as part of this Phase I ESA.

8.3 Regulatory Compliance

An assessment of regulatory compliance was not completed as part of this Phase I ESA.

8.4 Cultural and Historic Resources

An assessment of historic and archaeological resources on the site was not completed as part of this Phase I ESA.

8.5 Industrial Hygiene, Indoor Air, and Mold

An assessment of industrial hygiene, indoor air and mold was not completed as part of this Phase I ESA.

8.6 Health and Safety

An assessment of Occupational Safety and Health Administration compliance was not completed as part of this Phase I ESA.

8.7 Ecological Resources and Endangered Species

An assessment of potential ecological resources was completed as part of this Phase I ESA. According to CTDEEP mapping for State and Federal Listed Species and Significant Natural Communities for the Town of Vernon, the site is not located within a listed species natural community. Figure 6 (Environmental Resources Map) depicts the site relative to this area.

Section 9 Summary and Recommendations

9.1 Summary

Tighe & Bond, Inc. (Tighe & Bond) has completed a Phase I Environmental site Assessment (ESA) on behalf of the Capitol Region Council of Governments (CRCOG) for the site located at 28-36 Park Place, in Vernon, Connecticut. The site is comprised of two parcels totaling approximately 0.17-acres of land located north of Park Place. The site is improved with a three-story, 15,000 square foot brick building constructed circa 1879. The building has been unoccupied since 1998, but was formerly used as a commercial store-front with residential units on the second and third floors.

The purpose of the Phase I ESA was to observe site conditions and review site history, past uses, and previous Environmental Assessments. It is our understanding that this ESA was conducted in order to facilitate the re-use and redevelopment of the site as well as for the planned exterior facade improvements for the on-site building. This project was conducted as part of the MetroHartford Brownfields Assessment Program which is funded by an EPA of Hazardous Substance Grant. Tighe & Bond has performed this Phase I ESA in accordance with guidelines described in ASTM E1527-13 and CTDEEP site Characterization Guidance Document.

The site consists of two parcels and is located north of Park Place. The site is bounded to the west by Elm Street and east by Vernon Senior Center. The site is bounded to the north by a paved parking lot and to the south by Park Place. The site is improved with a three-story, 15,000 square foot brick building constructed circa 1879. A paved parking lot is located on the north end of the site. Access to the site is provided by a paved driveway from Elm Street.

Previous environmental site assessment reports were not identified for the site. The Town of Vernon provided Tighe & Bond with a July 2003, Eagle Environmental Prerenovation Hazardous Materials Inspection Report. Tighe & Bond is currently conducting a limited Hazardous Building Materials Assessment for the facade improvements that are being planned for the site.

Published geological mapping indicates the site is underlain by thin till. The bedrock underlying the site is mapped as gneiss and granofels. The site is identified in an area classified by the CTDEEP as GB for groundwater. GB classified groundwater is generally inferred to not be suitable for drinking without treatment. Based on topography of the site, shallow overburden groundwater is inferred to flow generally south towards the Hockanum River, which is classified by the CTDEEP as a Class B surface water body.

The area surrounding the site is mainly comprised of commercial and residential properties.

Based on information obtained during this Phase I ESA Tighe & Bond has identified the following RECs at the site, which also meet the definition of an AOC:

REC-1: Current and Former ASTs: Two 275-gallon heating oil ASTs were observed in the basement of the building. Staining was observed under the northern AST. Evidence of potential former ASTs was also observed in the basement. Concrete pads and raised structures were observed in the western area of the basement. Staining on the concrete floor and brick walls was also observed.

COCs include extractable total petroleum hydrocarbons (ETPH), polyaromatic hydrocarbons (PAHs), and volatile organic hydrocarbons (VOCs).

REC-2: A Former Appliance Sales and Repair Shop: The repair shop occupied Unit 36 from 1993 through 1998, based on information from Mr. Soucier (Town Maintenance) and City Directories. No staining was observed within Unit 36; however, the floors were covered with furniture and have been renovated over time.

COCs include EPTH, VOCs, and Metals.

REC-3: Former Paint Store: The Paint store occupied Unit 28 circa 1961, based on information from Sanborn Fire Insurance maps. No staining was observed within Unit 28; however, the floors were covered with storage containers and have been renovated over time.

COCs include ETPH, VOCs, polychlorinated biphenyls (PCBs), and Metals.

Tighe & Bond was unable to access the addition on the north side of the building during the site walk due to the unsafe integrity of the structure. No information was identified regarding the former use or contents of this structure. The lack of information pertaining to this area is considered a data gap; however, it is not considered to be significant based on other information obtained for the site and its past and current uses.

Tighe & Bond has performed this Phase I ESA in accordance with guidelines described in ASTM E1527-13, EPA's All Appropriate Inquire Rule, and CTDEEP site Characterization Guidance Document to identify RECs and AOCs at the site in a manner consistent with standard practice in the industry. However, as indicated in the ASTM standard, "No environmental site assessment can wholly eliminate uncertainty regarding the potential for RECs and AOCs in connection with a property. Performance of this practice is intended to reduce, but not eliminate, uncertainty regarding the potential for RECs and AOCs in connection with a property, and the practice recognizes "reasonable limits of time and cost."

9.2 Recommendations

Based on the findings of the Phase I ESA, Tighe & Bond recommends that a Phase II ESA be conducted to determine if petroleum products or hazardous substances have been released to the environment at the identified RECs.

It is our understanding that this Phase I ESA was conducted primarily to support planned exterior improvements for the on-site building and to satisfy the EPA requirement for use of a Hazardous Substances Grant. The proposed improvements are limited to the exterior façade of the building, do not include any sub-surface work, and do not pose a concern with regard to encountering soil or groundwater contamination during construction of the improvements. As such, the User may elect not to conduct a Phase II ESA at this time.

Section 10 Environmental Certification

10.1 Deviations

This Phase I ESA conforms to ASTM with the following deviations or data gaps as noted:

- An title and lien search was not completed as this information was not provided by the User
- Inaccessible areas of the site building included the northern addition. This area was not observed during the site reconnaissance due to the unsafe integrity of the structure.

It is the opinion of the reviewing Environmental Professional that the above-deficiencies will not detrimentally affect the identification of RECs and do not represent significant data gaps. This opinion is based on the following factors:

- The lack of title and lien search should have no effect on the identification of RECs since sufficient information for the site was available.
- The lack of information pertaining to the inaccessible area is considered a data gap; however, it is not considered to be significant based on other information obtained for the site and its past and current uses.

10.2 Limitations

This report is prepared on behalf of and for the exclusive use of the Capitol Region Council of Governments (Client) and is subject to and issued in accordance with the Agreement and the provisions thereof. This report and any findings contained therein shall not, in whole or in part, be provided to or used by any other person, firm, entity or governmental agency in whole or in part, without the prior written consent of Client and Tighe & Bond. However, Tighe & Bond acknowledges and agrees that, subject to the Limitations set forth herein and prior written approval by Tighe & Bond, this report may be provided to specific financial institutions, attorneys, title insurers, lessees and/or governmental agencies identified by Client at or about the time of issuance of the report in connection with the conveyance, mortgaging, leasing, or similar transaction involving the real property which is the subject matter of a report and any work product. Use of this report for any purpose by any persons, firm, entity, or governmental agency shall be deemed acceptance of the restrictions and conditions contained therein, these Limitations and the provisions of Tighe & Bond's Agreement with Client. No warranty, express or implied, is made by way of Tighe & Bond's performance of services or providing an environmental site assessment, including but not limited to any warranty with the contents of a report or with any and all work product.

In preparing a report, Tighe & Bond, Inc. may rely on certain information provided by governmental agencies or personnel as well as information and/or representations provided by other persons, firms, or entities, and on information in the files of governmental agencies made available to Tighe & Bond at the time of the site assessment. To the extent that such information, representations, or files may be inaccurate, missing, incomplete or not provided to Tighe & Bond, Tighe & Bond is not responsible. Although there may be some degree of overlap in the information provided by these various sources, Tighe & Bond does not assume responsibility for independently

verifying the accuracy, authenticity, or completeness of any and all information reviewed by or received from others during the course of the site assessment.

Unless otherwise noted, a survey (which includes observations, sampling and analysis) for the presence of polychlorinated biphenyls (PCBs) and asbestos contained in building materials, mold and/or lead-based paint is not conducted as part of an assessment. Unless otherwise noted, an evaluation (which includes observation, sampling and analysis) for Vapor Intrusion Conditions (VIC) is not conducted as part of an assessment. No attempt is made to assess the compliance status of any past or present Owner or Operator of a site with any Federal, state, or local laws or regulations, unless specifically indicated otherwise in writing.

Findings, observations, and conclusions presented in this report, including but not limited to the extent of any subsurface explorations or other tests performed by Tighe & Bond, are limited by the scope of services outlined in the Agreement, which may establish schedule and/or budgetary constraints for an environmental assessment or phase thereof. Furthermore, while it is anticipated that each assessment will be performed in accordance with generally accepted professional practices and applicable standards (such as ASTM, etc.) and then applicable state and Federal regulations, as may be further described in the report and/or the Agreement, Tighe & Bond does not assume responsibility for the impacts of any changes in environmental standards, practices, or regulations subsequent to performance of its services.

The assessment presented in each report is based solely upon information obtained or received prior to issuance of the report. If additional environmental or other relevant information is developed at a later date, Client agrees to bring such information to the attention of Tighe & Bond promptly. Upon evaluation of such information, Tighe & Bond reserves the right to recommend modification of this report and its conclusions.

If included, any database search is conducted under the Notice of Disclaimer/Waiver of Liability included in the database search report.

10.3 Reliance

The Environmental Professional Hereby certifies that this Phase I ESA has been conducted in accordance with EPA's AAI Final Rule and ASTM E1527-13. This Phase I ESA has been prepared for the sole use of the Capitol Region Council of Governments and the Town of Vernon Connecticut. This Phase I ESA should not be relied upon by other parties without the express written consent of Tighe & Bond, the Capitol Region Council of Governments, and The Town of Vernon Connecticut.

In accordance with Section 4.6 of ASTM E1527-13 and 40 CFR §312.20, a Phase I ESA conducted within one year prior to the date of property acquisition is considered to be valid. However, the following components must be conducted or updated within 180 days prior to the date of property acquisition/real estate transaction:

- Interviews with past and present owners, operators and occupants;
- Searches for recorded environmental cleanup liens;
- Review of governmental records;
- site Reconnaissance of the property and adjoining properties; and
- The declaration by the Environmental Professional


10.4 Environmental Professional Signature

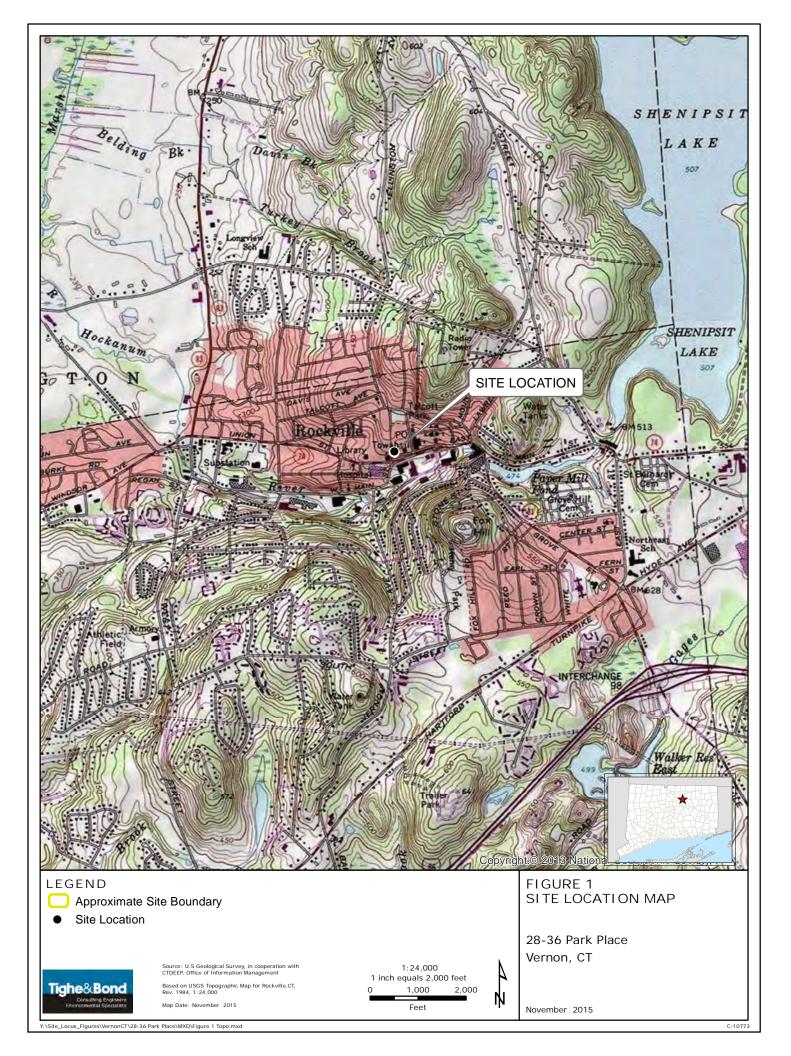
I declare that, to the best of my professional knowledge and belief, I meet the definition of Environmental Professional as defined in §312.10 of 40 CFR §312. I have the specific qualification based on education, training, and experience to assess a property of the nature, history, and setting of the subject property. I have developed and performed the all appropriate inquiries in conformance with the standards and practices set for in 40 CFR 312.

July Zore

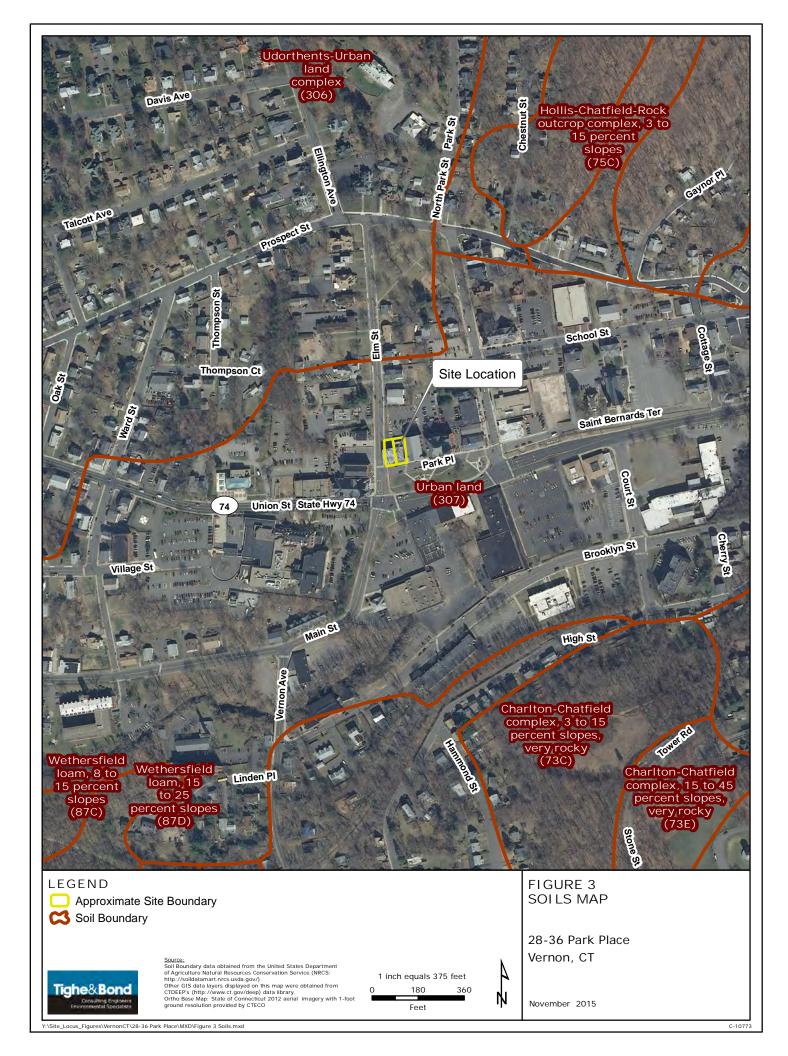
Harley Langford, LEP Senior Environmental Scientist

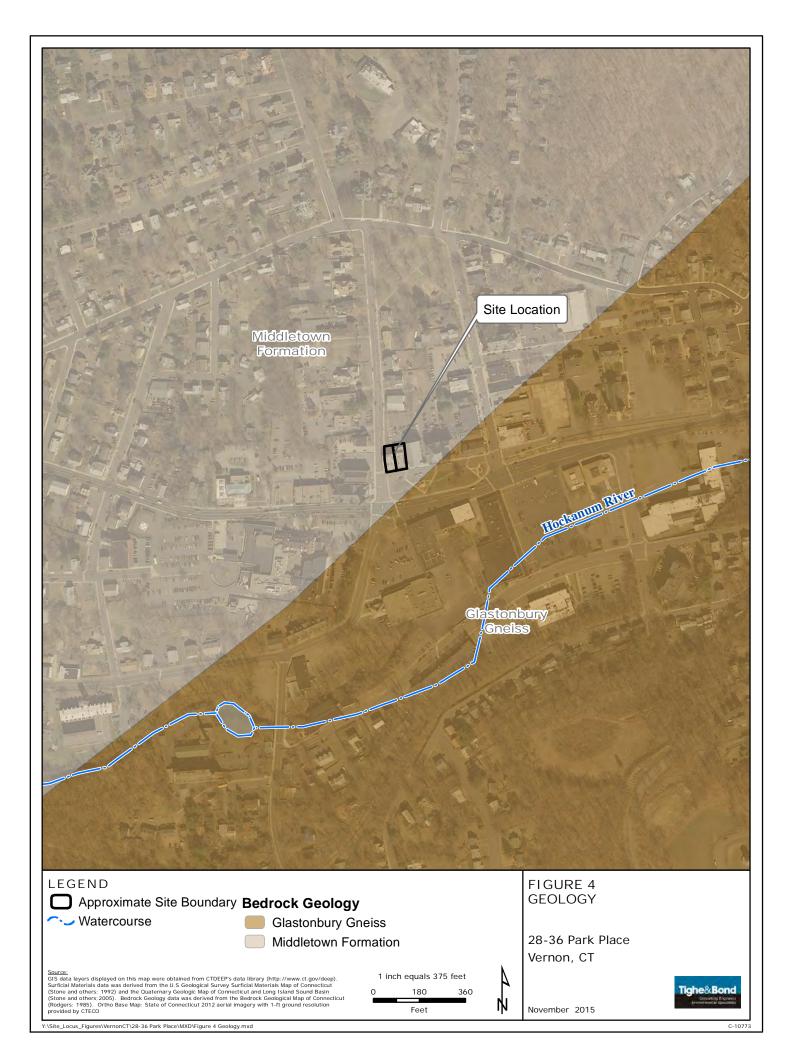


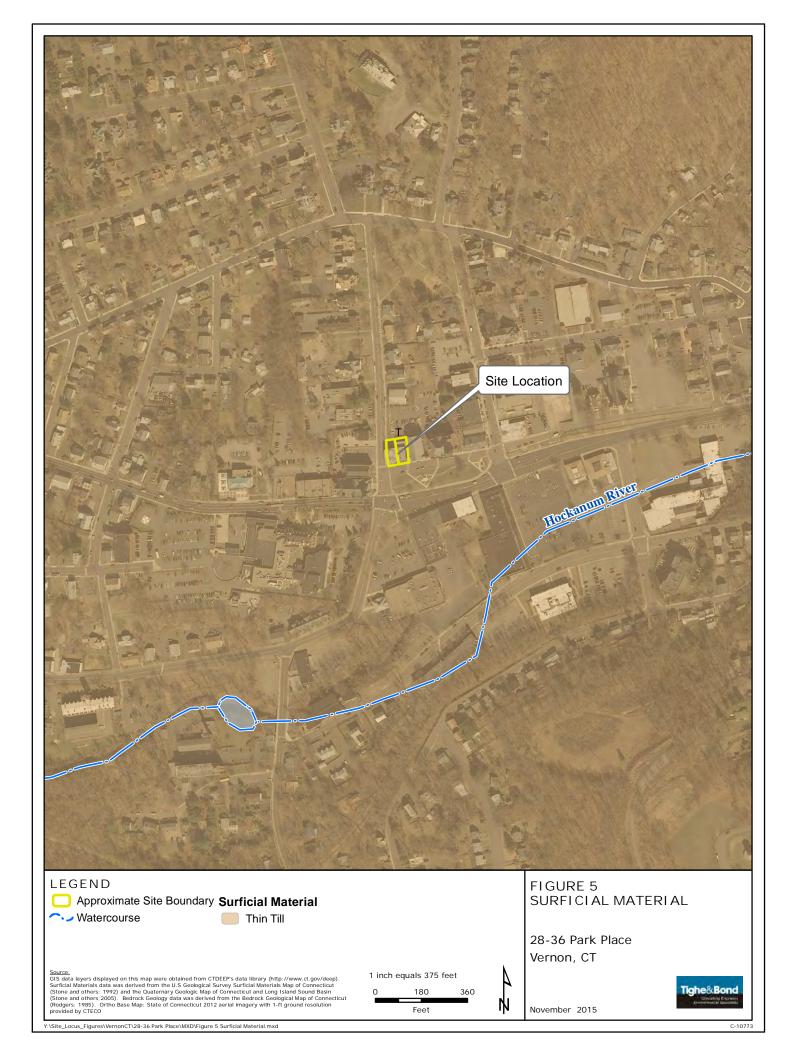


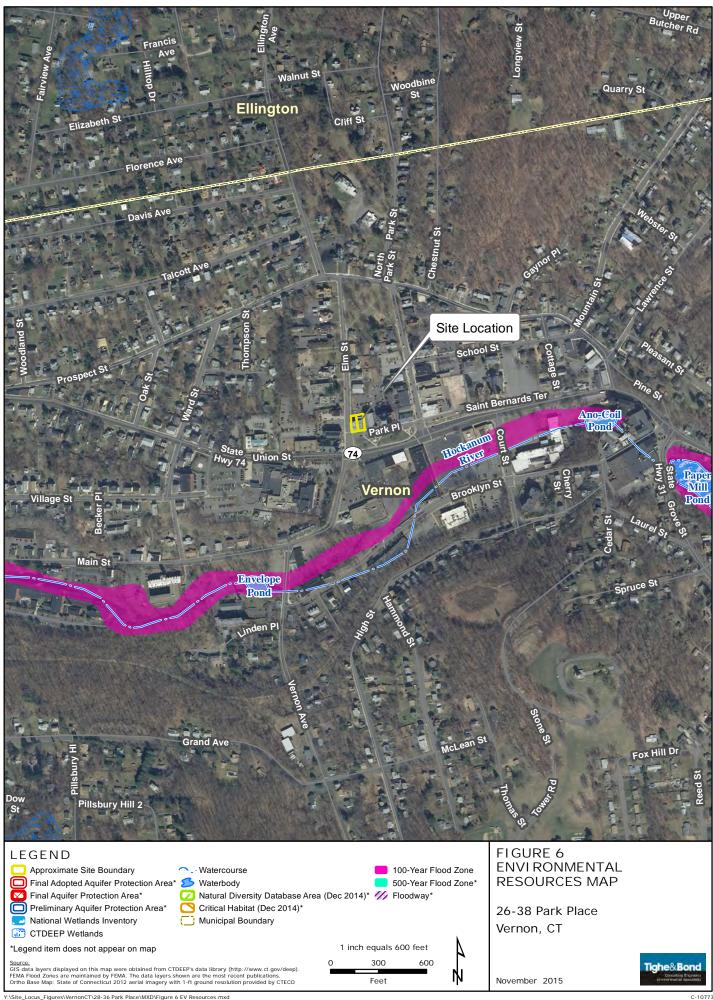


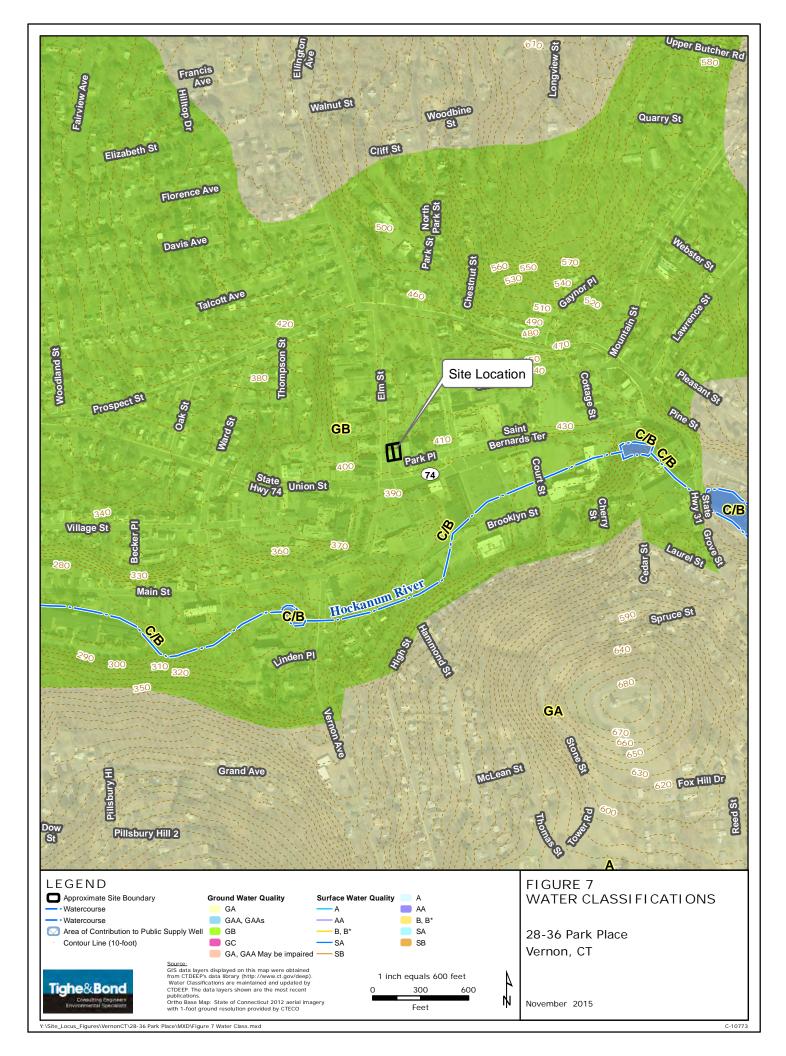





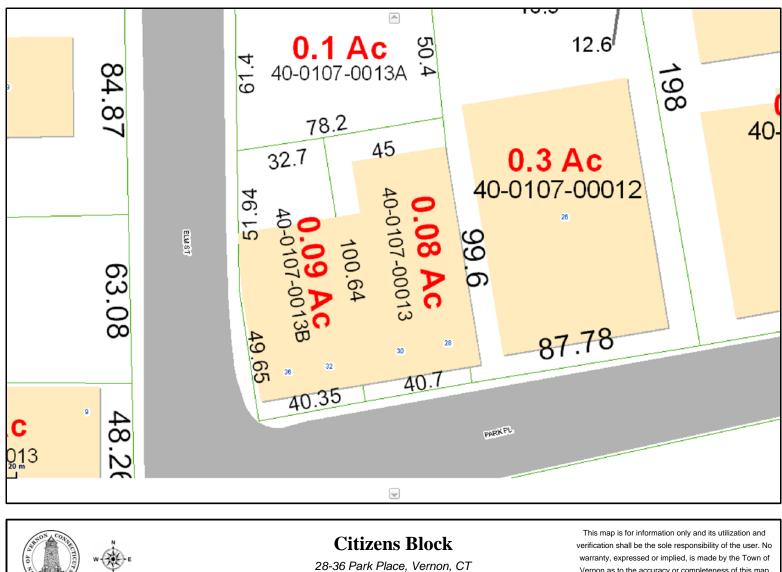












Printed: Oct 30, 2015

Vernon as to the accuracy or completeness of this map nor shall the fact of distribution constitute any such

4001070013B TOWN O	F VERNON		PARK I	PL 34		
ADMINISTRATIVE INFORMATION PARCEL NUMBER	OWNERSHIP TOWN OF VERNON		Tax ID 40-01	107-0013B transfer of	Printed 07/04/2014 OWNERSHIP	Card No. 1 of 1
4001070013B	14 PARK PL VERNON, CT 06066			Date		
Parent Parcel Number	CENSUS TRACT: 53020	0		04/28/1998	THE BLOCK LLC	Bk/Pg: 1146, 214
Property Address PARK PL 34				12/19/1994	SCHAEFER EARL R & AUDREY F	\$0 Bk/Pg: 1005, 73 \$0
Neighborhood 11800 GENERAL COMMERCIAL				11/19/1990	SCHAEFER EARL R	Bk/Pg: 815, 317 \$0
Property Class 901 BAAX Municipal			T	09/27/1990	SCHAEFER GLADYS M EST OF	Bk/Pg: 810, 167 \$0
TAXING DISTRICT INFORMATION	E	XEMP	Γ	12/13/1989	SCHAEFER GLADYS M	Bk/Pg: 779, 22 \$0
Jurisdiction 146 VERNON CT Area 146				VALUATION REC	ORD	
Routing Number 6187	2013	10/01/2006	10/01/2010	10/01/2011		
	Reason for Change	2006 Reval	2010 ASMT	2011 REVAL		
	VALUATION L	28350	28350	28350		
	Market B T	180730	180730	164820		
		209080	209080	193170		
Site Description	VALUATION L 70% Assessed/Use B	19850	19850	19850		
Topography:	70% Assessed/ose h T	126510 146360	126510 146360	115370 135220		
Public Utilities: Water, Sewer, Gas, Electric				D DATA AND CAN	LCULATIONS	
Street or Road: Paved		easured Table creage -or-	Prod. Factor -or- Depth Factor			
Neighborhood: Land Type	Actual Ef Frontage Fr	fective Effective	-or- Square Feet	Base Adjus Rate Rate		Value

3150.00

6.00

6.00

Zoning: DBR

Legal Acres: 0.0900 1 Commercial Site

Supplemental Cards

TRUE TAX VALUE

18900 7 50%

28350

28350

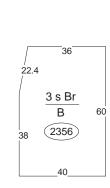
901

4001070013B

Property Class: 901 PARK PL 34

IMPROVEMENT DATA

PHYSI ROOFING	CAL CI	IARACI	TERIST	ICS
Built-up	þ			
WALLS				
Frame	В	1	2	U
Brick Metal Guard	Yes	Yes	Yes	Yes
FRAMING				
F Res FINISH	B 2356	1 2356	2 2356	U 2356
B 1 2 U Total	UF 2356 2356 2356 2356 9424	SF 0 0 0 0 0	FO 0 0 0 0	FD 0 0 0 0
HEATING	AND AIR	CONDI	FIONING	
Heat	B 2356	1 2356	2 2356	U 2356





0.00)

																					(LCM: 100.
SPECIAL FEA	ATURES						S	UMMAI	RY O	F IMP	ROVE	MENTS										
Description	Value	ID	Use		Const Type Gi		Year Const		ond	Base Rate	Feat- ures	Adj Rate	Size Area		mputed /alue		s Obsol r Depr				Value	
		С	GENCOMM	0.00)	Good	1891	1965	AV	0.00	N	0.0	00	2356		0	0	0	0	100	16	4820
				·- ·	-		<i>.</i>							_								
			a Collector	/Date	Ar	prais	er/Dat	e			Neig	ghborhc	bod		ppleme TAL IM							164820
		0	1/01/1900			01/01	/1900				Neig	gh 1180	00 AV									

40010700013	TOWN OF	VERNON			PARK F	PL 28			
ADMINISTRATIVE IN	FORMATION	OWNERSHIP			Tax ID 40-0			04/2014 Card N	No.1 ^{of} 1
PARCEL NUMBER 40010700013		14 PARK PL VERNON, CT 06066				TRANSFER OF	OWNERSHIP		
Parent Parcel Number		CENSUS TRACT: 530	200			04/28/1998	SCHWEBEL & HALL LLC		Bk/Pg: 1146, 216
Property Address PARK PL 28						10/03/1994	S & H LLC	\$0 \$0	Bk/Pg: 998, 120
Neighborhood 11800 GENERAL COMMER	CIAL					08/25/1994	HALL WILLIAM E &	\$0	Bk/Pg: 994, 349
Property Class						01/20/1989	HALL WM E&SCHWEBEL ABBO	от в \$0	Bk/Pg: 735, 202
901 BAAX Municipal TAXING DISTRICT INFORMA		E	EXE	MP	Т	01/01/1900	NA	\$0 \$0	Bk/Pg: 313, 339
Jurisdiction 146 Area 146	VERNON CT					VALUATION REC	ORD		
Routing Number 6185		2013	10/01	/2006	10/01/2010	10/01/2011	•		
		Reason for Change	2006	Reval	2010 ASMT	2011 REVAL			
		VALUATION Market	в 22	2400 8790 1190	32400 228790 261190	33480 175330 208810			
Site Description Topography:		VALUATION 70% Assessed/Use	B 16	2680 0150 2830	22680 160150 182830	23440 122730 146170			
Public Utilities: Water, Sewer, Gas, Ele	ctric				LAN	D DATA AND CA	LCULATIONS		
Street or Road: Paved		Rating Soil ID -or-	Measured Acreage -or-	Table	Prod. Factor -or- Depth Factor				
Neighborhood:	Land Type	Actual	Effective Frontage	Effective Depth		Base Adjus Rate Rate		Influence Factor	Value
Zoning: 1 R-75 Industrial	. Commercial Site				3600.00	6.00	6.00 21600 7	55%	33480

Legal Acres: 0.0826

TRUE TAX VALUE

33480

901

40010700013

Property Class: 901 PARK PL 28

IMPROVEMENT DATA

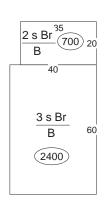
PHYSICAL CHARACTERISTICS ROOFING Built-up WALLS B 1 2 U Frame Brick Yes Yes Yes Yes Metal

Guard

FRAMING				
F Res	B 3100	1 3100	2 3100	U 2400
FINISH				
B 1 2 U Total	UF 3100 3100 3100 2400 11700	SF 0 0 0 0 0	FO 0 0 0 0	FD 0 0 0 0 0

HEATING AND AIR CONDITIONING

B 1 2 U Heat 0 3100 3100 2400





(LCM: 100.00)

																		(LCM:	: 100
SPECIAL F	FEATURES					SUMMAI	RY C	OF IMI	ROVE	MENTS									
Descriptior	n Value	ID	Use		Const Type Grade	Year Eff Const Year C	ond	Base Rate				Computed Value		ys Obsol pr Depr				Value	
		С	GENCOMM	0.00) Avg	1891 1965	AV	0.00) N	0.00	31(0 0	0	0	0	0	80	17533	0
		Dat	a Collector	/Date	Apprai	ser/Date			Neig	ghborhood	L	Suppleme							
		0	1/01/1900		01/0	1/1900			Neig	gh 11800	AV	TOTAL IM	PROV	EMENT V	/ALUE			175	330



Phase I Questionnaire

Per the ASTM E1527-13 Standard for Phase I Environmental Site Assessments, the following questionnaire is being provided to you because you are the Owner, are the User, or may have specialized knowledge about the site listed above. Please answer the questions to the best of your knowledge. If needed, please attach additional pages or information.

Please fill out the following information about yourself:

Name: **David A. Smith, PE. LS.** Company: **Town of Vernon** Years employed with the company: **one** Job title: **Town Engineer**

General Information

Site Name: Citizen's Block Building

Address: 32-36 Park Place, Rockville, CT

General use of property: Predominantly vacant - one small office occupied

Site Contact: Robert Kleinhans

Title: Director of Public Works

Phone No: 860-870-3500

Duration of time that site contact has been in this position: 6 years

Please provide additional site contacts knowledgeable on site activities

Name	Title	Phone	E-mail
Shaun Gately	Econ. Dev.	860-870-3637	sgately@vernon-
Wayna Cousier	Coordinator	960 970 2500	ct.gov
Wayne Soucier	DPW Maintainer	860-870-3500	

Site Information

Are you the current owner or tenant of this site? Owned by the Town of Vernon

Are you aware of any previous environmental site assessments or remediation conducted at the site? If yes, please list activities conducted and dates. **Yes Eagle Environmental Inc., July 2003, Hazardous Materials Inspection**

What is the age of the building(s) on the site? 125+years





Please list all of the business(s) operated on the site. **Rockville Downtown Association**

Please provide specifics about site utilities. Provide specifics about the type of utility and how long the service has been active. If there was a septic tank and leach field, please describe location.

Access to Municipal Sewer, Public Water Supply, Power, Phone.

Are you aware of the current or historic use of underground storage tanks (USTs) on the site? If so, please describe. **Not personally aware of UST details**

Size of UST (gallons)	Contents of UST	Year Installed	Year Removed

Are you aware of the current or historic use of aboveground storage tanks (ASTs) on the site? If so, please describe. **Not personally award of AST details**

Size of AST (gallons)	Contents of AST	Year Installed	Year Removed

Are you aware of the current or historic use of 55-gallon drums or any other storage media on the site? If so, please describe. **Not personally aware of any**

Location of Drums	Contents of Drums	Location Stored	Number at location

Are you aware of any chemical or oil spills on the site? This includes, but is not limited to, gasoline, heating oil, diesel, and paint. If so please provide specifics in the table below.

Not personally aware of any

Date of Spill	Contents of Spill	Spill Location				



Regulatory Information

What Regulatory Permits pertain to the site? none

Frequency of inspections by regulators (if any)? n/a

Is the key site contact aware of any environmental violations recorded at local, state or federal agencies? If yes, describe. Post & Pre-Construction? **n**/**a**

Is documentation of violations available for site from key site contact? **n/a**

Process Information

Has any of the following occurred at the property? (Circle Yes or No)-

- 1) On or after November 19, 1980, there was generated, except as the result of remediation of polluted soil, groundwater or sediment, more than one hundred kilograms of hazardous waste in any one month. **No**
- 2) Hazardous waste generated at a different location was recycled, reclaimed, reused, stored, handled, treated, transported or disposed of. **No**
- 3) The process of dry cleaning was conducted on or after May 1, 1967. No
- 4) Furniture stripping was conducted on or after May 1, 1967. No
- 5) A vehicle body repair facility was located on or after May 1, 1967. No

Hazardous Waste Generation

Are there any manufacturing processes or activities involving hazardous materials conducted at the site? During Construction or Post-Construction? If so describe.

none

Are there any incoming raw materials delivered to the site that may be classified as hazardous? During Construction or Post-Construction? If so describe. (Name, use, approximate quantity used yearly and provide applicable documentation with questionnaire) **none**



Are MSDS sheets available for review at the site? Y/N. If so where are they located and please provide copies with questionnaire) **No**

Are there any hazardous wastes generated and approximate quantity generated yearly. During Construction or Post-Construction? (Name, Approximate Quantity Generated Annually, Disposal Contractor and please provide applicable documentation with questionnaire) **n**/**a**

Is there anyone else at the site that would have relevant information pertaining to any generation of hazardous wastes at the site? Who? Where located? **Unkown**

Additional Questions

Are there any environmental liens that are filed or recorded against the site?

None that I am aware of

Are there any activity and/or use limitations that are placed on the site or that have been filed or recorded against the site?

None that I am aware of

Do you have any specialized knowledge or experience related to the property?

No

Does the purchase price being paid for this site reasonably reflect the fair market value of the site? If you conclude that there is a difference, have you considered whether the lower purchase/offer prices is because contamination is known or believed to be present at the site?

n/a



Are you aware of commonly known or reasonable ascertainable information about the site that would help Tighe & Bond identify conditions indicative of releases or threatened releases?

no

- Do you know specific chemicals that are present or once were present at the site? **no**
- Do you know of spills or other chemical releases that have taken place at the site? **no**
- Do you know of any environmental cleanups that have taken place at the site? **no**


Based on your knowledge and experience related to the property are there any obvious indicators that point to the presence or likely presence of releases at the site?

no

(Please note: Any supporting documents such as MSDS, waste manifests, or site maps will be needed for completion of Phase I report)

	\bigcap	Λ	
David A. Smith, Town Engineer	Vall	Novembe	er 2, 2015
Prepared by: Print / Signature		Date	

APPENDIX C



Site:

Photographic Log



Job Number: C-10773

Client: Capitol Region Council of Governments

Citizens Block 28-36 Park Place, Vernon, CT

Photograph No.: 1 **Date:** 11/6/15

Description: Unit 36—Storage, ceiling heating units, water damaged ceiling tiles, view northeast



Photograph No.: 2	Date: 11/6/15
Description: Unit 32-	-Stairs to upstairs apartments, view north

Site:

Photographic Log



Job Number: C-10773

Client: Capitol Region Council of Governments

Citizens Block 28-36 Park Place, Vernon, CT

Photograph No.: 3 **Date:** 11/6/15

Description: Unit 30—Occupied office space, view north



Photograph No.: 4	Date: 11/6/15
Description: Unit 28-	-Town storage, two refrigeration units, view northeast

Site:

Photographic Log



Job Number: C-10773

Client: Capitol Region Council of Governments

Citizens Block 28-36 Park Place, Vernon, CT

Photograph No.: 5 **Date:** 11/6/15

Description: Apartment—2nd Floor, kitchen, damaged ceiling and floor, view east



Photograph No.: 6	Date: 11/6/15
Description: Apartme	ent—3 rd Floor, building material debris, view southwest
	<image/>

Photographic Log



Job Number: C-10773

Client: Capitol Region Council of Governments

Citizens Block 28-36 Park Place, Vernon, CT

Photograph No.: 7 **Date:** 11/6/15

Description: Basement-Two 275-gallon heating oil ASTs, staining beneath tank, view southeast



Photograph No.: 8	Date: 11/6/15
Description: Baseme	nt—Dug up sewer line beneath concrete floor, view south

Site:

Site:

Photographic Log



Job Number: C-10773


Client: Capitol Region Council of Governments

Citizens Block 28-36 Park Place, Vernon, CT

Photograph No.: 9 **Date:** 11/6/15

Description: Basement-Concrete pads, staining on floor and brick, western wall, view northwest





Photographic Log



Job Number: C-10773


Client: Capitol Region Council of Governments

Citizens Block 28-36 Park Place, Vernon, CT

Photograph No.: 11 **Date:** 11/6/15

Description: Exterior—Front of site building, Park Place, view north





Site:

Site:

Photographic Log



Job Number: C-10773

Client: Capitol Region Council of Governments

Citizens Block 28-36 Park Place, Vernon, CT


Photograph No.: 13 **Date:** 11/6/15

Description: Exterior—AST vent and fill pipes, eastern side of building, view west



Photograph No.: 14 Date: 11/6/15
Description: Exterior—Eastern adjacent properties, Vernon Senior Center, Church, view northeast
<image/>

APPENDIX D



Citizens Block 28-36 PARK PL Vernon Rockville, CT 06066

Inquiry Number: 4453324.2s October 30, 2015

The EDR Radius Map[™] Report with GeoCheck®



6 Armstrong Road, 4th floor Shelton, CT 06484 Toll Free: 800.352.0050 www.edrnet.com

TABLE OF CONTENTS

SECTION

PAGE

Executive Summary	ES1
Overview Map	2
Detail Map	3
Map Findings Summary	4
Map Findings	8
Orphan Summary	181
Government Records Searched/Data Currency Tracking	GR-1

GEOCHECK ADDENDUM

Physical Setting Source Addendum	A-1
Physical Setting Source Summary	A-2
Physical Setting SSURGO Soil Map	A-5
Physical Setting Source Map	A-11
Physical Setting Source Map Findings	A-13
Physical Setting Source Records Searched	PSGR-1

Thank you for your business. Please contact EDR at 1-800-352-0050 with any questions or comments.

Disclaimer - Copyright and Trademark Notice

This Report contains certain information obtained from a variety of public and other sources reasonably available to Environmental Data Resources, Inc. It cannot be concluded from this Report that coverage information for the target and surrounding properties does not exist from other sources. NO WARRANTY EXPRESSED OR IMPLIED, IS MADE WHATSOEVER IN CONNECTION WITH THIS REPORT. ENVIRONMENTAL DATA RESOURCES, INC. SPECIFICALLY DISCLAIMS THE MAKING OF ANY SUCH WARRANTIES, INCLUDING WITHOUT LIMITATION, MERCHANTABILITY OR FITNESS FOR A PARTICULAR USE OR PURPOSE. ALL RISK IS ASSUMED BY THE USER. IN NO EVENT SHALL ENVIRONMENTAL DATA RESOURCES, INC. BE LIABLE TO ANYONE, WHETHER ARISING OUT OF ERRORS OR OMISSIONS, NEGLIGENCE, ACCIDENT OR ANY OTHER CAUSE, FOR ANY LOSS OF DAMAGE, INCLUDING, WITHOUT LIMITATION, SPECIAL, INCIDENTAL, CONSEQUENTIAL, OR EXEMPLARY DAMAGES. ANY LIABILITY ON THE PART OF ENVIRONMENTAL DATA RESOURCES, INC. IS STRICTLY LIMITED TO A REFUND OF THE AMOUNT PAID FOR THIS REPORT. Purchaser accepts this Report "AS IS". Any analyses, estimates, ratings, environmental risk levels or risk codes provided in this Report are provided for illustrative purposes only, and are not intended to provide, nor should they be interpreted as providing any facts regarding, or prediction or forecast of, any environmental risk for any property. Only a Phase I Environmental St Assessment performed by an environmental professional can provide information regarding the environmental risk for any property. Additionally, the information provided in this Report is not to be construed as legal advice.

Copyright 2015 by Environmental Data Resources, Inc. All rights reserved. Reproduction in any media or format, in whole or in part, of any report or map of Environmental Data Resources, Inc., or its affiliates, is prohibited without prior written permission.

EDR and its logos (including Sanborn and Sanborn Map) are trademarks of Environmental Data Resources, Inc. or its affiliates. All other trademarks used herein are the property of their respective owners.

A search of available environmental records was conducted by Environmental Data Resources, Inc (EDR). The report was designed to assist parties seeking to meet the search requirements of EPA's Standards and Practices for All Appropriate Inquiries (40 CFR Part 312), the ASTM Standard Practice for Environmental Site Assessments (E 1527-13) or custom requirements developed for the evaluation of environmental risk associated with a parcel of real estate.

TARGET PROPERTY INFORMATION

ADDRESS

28-36 PARK PL VERNON ROCKVILLE, CT 06066

COORDINATES

Latitude (North):	41.8675000 - 41° 52' 3.00''
Longitude (West):	72.4493000 - 72° 26' 57.48"
Universal Tranverse Mercator:	Zone 18
UTM X (Meters):	711694.1
UTM Y (Meters):	4637997.5
Elevation:	424 ft. above sea level

USGS TOPOGRAPHIC MAP ASSOCIATED WITH TARGET PROPERTY

Target Property Map:	5642449 ROCKVILLE, CT
Version Date:	2012
North Map:	5642417 ELLINGTON, CT
Version Date:	2012

AERIAL PHOTOGRAPHY IN THIS REPORT

Portions of Photo from:	20120706
Source:	USDA

Target Property Address: 28-36 PARK PL VERNON ROCKVILLE, CT 06066

Click on Map ID to see full detail.

M	AP	
---	----	--

MAP ID	SITE NAME	ADDRESS	DATABASE ACRONYMS	RELATIVE ELEVATION	DIST (ft. & mi.) DIRECTION
1	GROVE HILL CEMETERY	CEMETERY AVE	CT UST	Lower	80, 0.015, SSE
A2	SNET	33 ELM ST	CT MANIFEST	Higher	121, 0.023, NNW
A3	ROCKVILLE CENTRAL OF	33 ELM ST	CT UST	Higher	121, 0.023, NNW
A4	SNET	33 (35) ELM STREET	CT SDADB, CT PROPERTY	Higher	174, 0.033, NNW
B5	ROCKVILLE GENERAL HO	13 UNION ST	CT MANIFEST	Lower	248, 0.047, SW
C6	VERNON TOWN OF	14 PARK PL	CT MANIFEST	Higher	281, 0.053, East
C7	VERNON TOWN HALL	14 PARK PLACE	NY MANIFEST	Higher	281, 0.053, East
B 8	NIEMANN SAND & GRAVE		US MINES	Lower	304, 0.058, SSW
A9	ROCKVILLE PUBLIC LIB	52 ELM ST	CT UST	Higher	311, 0.059, North
C10	JAMES WRIGHT PRECISI	4 PARK ST	CT MANIFEST	Higher	350, 0.066, East
C11	TRES-BON DRIVE-IN CL	20 E MAIN ST	CT DRYCLEANERS	Lower	386, 0.073, East
C12	TRES BON DRIVE IN CL	20 EAST MAIN STREET	CT SDADB	Lower	386, 0.073, East
C13	ROCKVILLE CLEANERS C	20 EAST MAIN ST	CT MANIFEST	Lower	386, 0.073, East
C14	ROCKVILLE CLEANERS	20 E MAIN ST	RCRA NonGen / NLR, FINDS	Lower	386, 0.073, East
C15	ROCKVILLE CLEANERS	20 EAST MAIN ST	CT MANIFEST	Lower	386, 0.073, East
D16	ROCKVILLE HIGH SCHOO	30 PARK ST	NY MANIFEST	Higher	440, 0.083, NE
D17	ROCKVILLE HIGH SCHOO	30 PARK ST	CT MANIFEST	Higher	440, 0.083, NE
D18	ADMINISTRATION BUILD	30 PARK ST	CT UST	Higher	440, 0.083, NE
B19	ROCKVILLE GENERAL HO	31 UNION ST	CT ENF, CT MANIFEST	Lower	451, 0.085, WSW
B20	ROCKVILLE GENERAL HO	31 UNION ST	CT SPILLS, CT MANIFEST	Lower	451, 0.085, WSW
B21	ROCKVILLE GENERAL HO	31 UNION ST	CT MANIFEST	Lower	451, 0.085, WSW
B22	ROCKVILLE GENERAL HO	31 UNION ST	CT UST	Lower	451, 0.085, WSW
B23	ROCKVILLE GENERAL HO	31 UNION STREET	NY MANIFEST	Lower	451, 0.085, WSW
B24	ROCKVILLE GENERAL HO	31 UNION ST	CT MANIFEST	Lower	451, 0.085, WSW
D25	TALCOTTVILLE SCHOOL	MAIN ST	CT UST	Higher	490, 0.093, NE
E26	VERNON TOWN OF	55 WEST MAIN ST	CT MANIFEST	Lower	684, 0.130, SSW
27		114 BROOKLYN ST	EDR US Hist Cleaners	Lower	748, 0.142, ESE
E28	VERNON WEST REALTY	70-74 WEST MAIN ST	CT MANIFEST	Lower	773, 0.146, SSW
29	GRACE BIBLE BAPTIST	85 PROSPECT ST.	CT LUST, CT SPILLS, CT CPCS	Higher	882, 0.167, NNW
F30	LAVIGNES MOTORS INC	50 WARD ST	RCRA NonGen / NLR, FINDS	Lower	968, 0.183, WNW
F31	LAVIGNES MOTORS INC	50 WARD ST	CT MANIFEST	Lower	968, 0.183, WNW
F32		50 WARD ST	EDR US Hist Auto Stat	Lower	968, 0.183, WNW
G33	ROCKVILLE XTRA MART	81 UNION ST.	CT LUST, CT ENF, CT MANIFEST	Lower	1136, 0.215, West
G34	NAINA, LLC	81 UNION ST	CT UST	Lower	1136, 0.215, West
G35	XTRA MART	81 UNION ST.	CT SPILLS, CT CPCS, CT ENF	Lower	1136, 0.215, West
G36	EXTRA MART	81 UNION ST	CT MANIFEST	Lower	1136, 0.215, West
G37	EXTRA MART (X-TRA?)	81 UNION ST	CT MANIFEST	Lower	1136, 0.215, West
38	FALLS MILL CORPORATI	16 VERNON AVE	CT UST	Lower	1168, 0.221, SSW
H39	ANO-COIL CORPORATION	60 EAST MAIN STREET	CT SDADB, CT CPCS	Higher	1221, 0.231, East

Target Property Address: 28-36 PARK PL VERNON ROCKVILLE, CT 06066

Click on Map ID to see full detail.

MAP				RELATIVE	DIST (ft. & mi.)
ID	SITE NAME	ADDRESS	DATABASE ACRONYMS	ELEVATION	DIRECTION
H40	ANO COIL	60 EAST MAIN STREET	CT LWDS	Higher	1221, 0.231, East
H41	ANOCOIL CORPORATION	60 E MAIN ST	CT UST	Higher	1221, 0.231, East
H42	MAQ096092	60 E MAIN ST	CT ENF, CT MANIFEST, CT NPDES	Higher	1221, 0.231, East
H43	ANO COIL	60 E MAIN ST CALL	CT MANIFEST	Higher	1221, 0.231, East
H44	ANO COIL CORP	60 E MAIN ST	RCRA-SQG, US AIRS, RI MANIFEST	Higher	1221, 0.231, East
H45	ANCO COIL CORP	60 EAST MAIN ST	CT MANIFEST	Higher	1221, 0.231, East
I46	AMBERBELLE TEXTILES-	104 EAST MAIN STREET	US BROWNFIELDS	Higher	1765, 0.334, East
47	GRISTMILL PROPERTY	150-200 WEST MAIN ST	CT SDADB	Lower	1801, 0.341, WSW
J48	FINE LINE AUTO	17 FLORENCE AVENUE	CT LUST, CT MANIFEST	Higher	1895, 0.359, NNW
J49	FINE LINE AUTO	FLORENCE AVE.	CT CPCS	Higher	1896, 0.359, NW
K50	APOLLO PACKAGING	20 MOUNTIAN ST	CT SDADB, CT SPILLS, RCRA NonGen / NLR, FINDS, CT	Higher	1907, 0.361, NE
K51	APOLLO PACKAGING, IN	20 MOUNTAIN STREET	CT AUL, CT PROPERTY, CT ENF	Higher	1907, 0.361, NE
152	GROVE STREET (FORMER	1 GROVE STREET (ROUT	CT LUST, CT CPCS	Higher	1939, 0.367, East
53	RUTH HOLLMAN	26 PLEASANT ST.	CT LUST, CT CPCS	Higher	2148, 0.407, East
L54	PATRICK FORBES	33 ELLINGTON AVE	CT CPCS	Higher	2318, 0.439, NNW
L55	PATRICK FORBES	33 ELLINGTON AVE	CT LUST, CT SPILLS	Higher	2318, 0.439, NNW
56	75 ORCHARD ST.	75 ORCHARD ST.	CT LUST, CT CPCS	Lower	2497, 0.473, WNW
M57	HOCKANUM MILL	200 WEST MAIN STREET	US BROWNFIELDS, FINDS	Lower	2514, 0.476, WSW
M58	HOCKANUM MILL	200 WEST MAIN STREET	CT LUST, CT VCP, CT BROWNFIELDS, CT SPILLS	Lower	2514, 0.476, WSW
M59	LAPOINTE IND	155 W MAIN ST	CT SDADB, CT SPILLS, RCRA NonGen / NLR, US AIRS,.	Lower	2517, 0.477, WSW
N60	ROCKVILLE GAS AND EL	MAPLE STREET	EDR MGP	Lower	3757, 0.712, West
N61	NORTHEAST UTILITIES	WEST MAIN STREET AND	CT SHWS, CT SDADB, CT CPCS	Lower	3767, 0.713, West
62	N. E. WOODCRAFTING C	1135 HARTFORD TURNPI	CT SHWS, CT SDADB, CT PROPERTY, CT CPCS	Higher	4999, 0.947, SSE

TARGET PROPERTY SEARCH RESULTS

The target property was not listed in any of the databases searched by EDR.

DATABASES WITH NO MAPPED SITES

No mapped sites were found in EDR's search of available ("reasonably ascertainable ") government records either on the target property or within the search radius around the target property for the following databases:

STANDARD ENVIRONMENTAL RECORDS

Federal NPL site list

NPL	National Priority List
	Proposed National Priority List Sites
NPL LIENS	Federal Superfund Liens

Federal Delisted NPL site list

Delisted NPL_____ National Priority List Deletions

Federal CERCLIS list

FEDERAL FACILITY______ Federal Facility Site Information listing CERCLIS______ Comprehensive Environmental Response, Compensation, and Liability Information System

Federal CERCLIS NFRAP site List

CERC-NFRAP...... CERCLIS No Further Remedial Action Planned

Federal RCRA CORRACTS facilities list

CORRACTS..... Corrective Action Report

Federal RCRA non-CORRACTS TSD facilities list

RCRA-TSDF..... RCRA - Treatment, Storage and Disposal

Federal RCRA generators list

RCRA-LQG______RCRA - Large Quantity Generators RCRA-CESQG______RCRA - Conditionally Exempt Small Quantity Generator

Federal institutional controls / engineering controls registries

LUCIS	Land Use Control Information System
US ENG CONTROLS	Engineering Controls Sites List
	Sites with Institutional Controls

Federal ERNS list

ERNS_____ Emergency Response Notification System

State and tribal landfill and/or solid waste disposal site lists

CT SWF/LF_____List of Landfills/Transfer Stations

State and tribal leaking storage tank lists

INDIAN LUST..... Leaking Underground Storage Tanks on Indian Land

State and tribal registered storage tank lists

FEMA UST	Underground Storage Tank Listing
CT AST	Marine Terminals and Tank Information
INDIAN UST	Underground Storage Tanks on Indian Land

State and tribal institutional control / engineering control registries

CT ENG CONTROLS Engineering Controls Listing

State and tribal voluntary cleanup sites

INDIAN VCP..... Voluntary Cleanup Priority Listing

ADDITIONAL ENVIRONMENTAL RECORDS

Local Lists of Landfill / Solid Waste Disposal Sites

CT SWRCY	Recycling Facilities
INDIAN ODI	Report on the Status of Open Dumps on Indian Lands
DEBRIS REGION 9	Torres Martinez Reservation Illegal Dump Site Locations
ODI	Open Dump Inventory

Local Lists of Hazardous waste / Contaminated Sites

US HIST CDL	National Clandestine Laboratory Register
CT CDL	Clandestine Drug Lab Listing
US CDL	Clandestine Drug Labs

Local Land Records

CT LIENS	Environmental Liens Listing
LIENS 2	CERCLA Lien Information

Records of Emergency Release Reports

HMIRS	Hazardous Materials Information Reporting System
CT SPILLS 90	SPILLS 90 data from FirstSearch

Other Ascertainable Records

SCRD DRYCLEANERS US FIN ASSUR EPA WATCH LIST 2020 COR ACTION TSCA	 Department of Defense Sites State Coalition for Remediation of Drycleaners Listing Financial Assurance Information EPA WATCH LIST 2020 Corrective Action Program List Toxic Substances Control Act Toxic Chemical Release Inventory System
SSTS	Section 7 Tracking Systems
ROD	
RMP	
	RCRA Administrative Action Tracking System Potentially Responsible Parties
	_ PCB Activity Database System
	Integrated Compliance Information System
FTTS	_ FIFRA/ TSCA Tracking System - FIFRA (Federal Insecticide, Fungicide, & Rodenticide
	Act)/TSCA (Toxic Substances Control Act)
MLTS	Material Licensing Tracking System
COAL ASH DOE	Steam-Electric Plant Operation Data
	Coal Combustion Residues Surface Impoundments List
	PCB Transformer Registration Database
RADINFO	Radiation Information Database
	- FIFRA/TSCA Tracking System Administrative Case Listing
DOT OPS	Incident and Accident Data
CONSENT	Superfund (CERCLA) Consent Decrees
INDIAN RESERV	
UMTRA	Uranium Mill Tailings Sites
LEAD SMELTERS	
	Permitted Air Sources Listing
CT Financial Assurance	Financial Assurance Information Listing
CT LEAD	
CI SEH	List of Significant Environmental Hazards Report to DEEP

EDR RECOVERED GOVERNMENT ARCHIVES

Exclusive Recovered Govt. Archives

CT RGA HWS______ Recovered Government Archive State Hazardous Waste Facilities List CT RGA LUST______ Recovered Government Archive Leaking Underground Storage Tank

SURROUNDING SITES: SEARCH RESULTS

Surrounding sites were identified in the following databases.

Elevations have been determined from the USGS Digital Elevation Model and should be evaluated on a relative (not an absolute) basis. Relative elevation information between sites of close proximity should be field verified. Sites with an elevation equal to or higher than the target property have been differentiated below from sites with an elevation lower than the target property.

Page numbers and map identification numbers refer to the EDR Radius Map report where detailed data on individual sites can be reviewed.

Sites listed in *bold italics* are in multiple databases.

Unmappable (orphan) sites are not considered in the foregoing analysis.

STANDARD ENVIRONMENTAL RECORDS

Federal RCRA generators list

RCRA-SQG: RCRAInfo is EPA's comprehensive information system, providing access to data supporting the Resource Conservation and Recovery Act (RCRA) of 1976 and the Hazardous and Solid Waste Amendments (HSWA) of 1984. The database includes selective information on sites which generate, transport, store, treat and/or dispose of hazardous waste as defined by the Resource Conservation and Recovery Act (RCRA). Small quantity generators (SQGs) generate between 100 kg and 1,000 kg of hazardous waste per month.

A review of the RCRA-SQG list, as provided by EDR, and dated 06/09/2015 has revealed that there is 1 RCRA-SQG site within approximately 0.25 miles of the target property.

Equal/Higher Elevation	Address	Direction / Distance	Map ID	Page
ANO COIL CORP	60 E MAIN ST	E 1/8 - 1/4 (0.231 mi.)	H44	97

State- and tribal - equivalent CERCLIS

CT SHWS: The State Hazardous Waste Sites records are the states' equivalent to CERCLIS. These sites may or may not already be listed on the federal CERCLIS list. Priority sites planned for cleanup using state funds (state equivalent of Superfund) are identified along with sites where cleanup will be paid for by potentially responsible parties. The data come from the Department of Environmental Protection's Inventory of Hazardous Disposal Sites.

A review of the CT SHWS list, as provided by EDR, and dated 04/23/2010 has revealed that there are 2 CT SHWS sites within approximately 1 mile of the target property.

Equal/Higher Elevation	Address	Direction / Distance	Map ID	Page
N. E. WOODCRAFTING C State ID: 474 EPA ID: CTD062208053	1135 HARTFORD TURNPI	SSE 1/2 - 1 (0.947 mi.)	62	176
Lower Elevation	Address	Direction / Distance	Map ID	Page
NORTHEAST UTILITIES State ID: 475 EPA ID: CTD983870353	WEST MAIN STREET AND	W 1/2 - 1 (0.713 mi.)	N61	173

CT SDADB: Site Discovery and Assessment Database.

A review of the CT SDADB list, as provided by EDR, and dated 04/23/2010 has revealed that there are 6 CT SDADB sites within approximately 0.5 miles of the target property.

Equal/Higher Elevation	Address	Direction / Distance	Map ID	Page
SNET Facility Id: 4921	33 (35) ELM STREET	NNW 0 - 1/8 (0.033 mi.)	A4	13
ANO-COIL CORPORATION Facility Id: 5173	60 EAST MAIN STREET	E 1/8 - 1/4 (0.231 mi.)	H39	77
APOLLO PACKAGING	20 MOUNTIAN ST	NE 1/4 - 1/2 (0.361 mi.)	K50	129

Facility Id: 5518

Lower Elevation	Address	Direction / Distance	Map ID	Page
TRES BON DRIVE IN CL Facility Id: 5188	20 EAST MAIN STREET	E 0 - 1/8 (0.073 mi.)	C12	24
GRISTMILL PROPERTY Facility Id: 780	150-200 WEST MAIN ST	WSW 1/4 - 1/2 (0.341 mi.)	47	123
LAPOINTE IND	155 W MAIN ST	WSW 1/4 - 1/2 (0.477 mi.)	M59	164

State and tribal leaking storage tank lists

CT LUST: The Leaking Underground Storage Tank Incident Reports contain an inventory of reported leaking underground storage tank incidents. The data come from the Department of Environmental Protection's Leaking Underground Storage Tank List.

A review of the CT LUST list, as provided by EDR, and dated 07/24/2015 has revealed that there are 8 CT LUST sites within approximately 0.5 miles of the target property.

Equal/Higher Elevation	Address	Direction / Distance	Map ID	Page
GRACE BIBLE BAPTIST Lust Status: 4 LUST Id: 37223	85 PROSPECT ST.	NNW 1/8 - 1/4 (0.167 mi.)	29	53
FINE LINE AUTO Lust Status: 4 LUST Id: 28232	17 FLORENCE AVENUE	NNW 1/4 - 1/2 (0.359 mi.)	J48	125
GROVE STREET (FORMER Lust Status: 4 LUST Id: 29581	1 GROVE STREET (ROUT	E 1/4 - 1/2 (0.367 mi.)	152	141
RUTH HOLLMAN Lust Status: 4 LUST Id: 30379	26 PLEASANT ST.	E 1/4 - 1/2 (0.407 mi.)	53	144
PATRICK FORBES Lust Status: 4 LUST Id: 30217	33 ELLINGTON AVE	NNW 1/4 - 1/2 (0.439 mi.)	L55	147
Lower Elevation	Address	Direction / Distance	Map ID	Page
ROCKVILLE XTRA MART Lust Status: 3 LUST Id: 31801	81 UNION ST.	W 1/8 - 1/4 (0.215 mi.)	G33	62
75 ORCHARD ST. Lust Status: 4 LUST Id: 29102	75 ORCHARD ST.	WNW 1/4 - 1/2 (0.473 mi.)	56	152
HOCKANUM MILL Lust Status: 1 LUST Id: 45736	200 WEST MAIN STREET	WSW 1/4 - 1/2 (0.476 mi.)	M58	157

State and tribal registered storage tank lists

CT UST: The Underground Storage Tank database contains registered USTs. USTs are regulated under Subtitle I of the Resource Conservation and Recovery Act (RCRA). The data come from the Department of Environmental Protection's "Town Inventory" UST Listing.

A review of the CT UST list, as provided by EDR, and dated 08/25/2015 has revealed that there are 9 CT UST sites within approximately 0.25 miles of the target property.

Equal/Higher Elevation	Address	Direction / Distance	Map ID	Page
ROCKVILLE CENTRAL OF Facility Id: 146-2867 Tank Status: Permanently Closed Tank Status: Currently In Use	33 ELM ST	NNW 0 - 1/8 (0.023 mi.)	A3	10
ROCKVILLE PUBLIC LIB Facility Id: 146-11348 Tank Status: Permanently Closed Tank Status: Currently In Use	52 ELM ST	N 0 - 1/8 (0.059 mi.)	A9	21
ADMINISTRATION BUILD Facility Id: 146-3053 Tank Status: Permanently Closed Tank Status: Currently In Use	30 PARK ST	NE 0 - 1/8 (0.083 mi.)	D18	34
TALCOTTVILLE SCHOOL Facility Id: 146-3039 Tank Status: Permanently Closed	MAIN ST	NE 0 - 1/8 (0.093 mi.)	D25	50
ANOCOIL CORPORATION Facility Id: 146-9846 Tank Status: Permanently Closed	60 E MAIN ST	E 1/8 - 1/4 (0.231 mi.)	H41	79
Lower Elevation	Address	Direction / Distance	Map ID	Page
GROVE HILL CEMETERY Facility Id: 146-2613 Tank Status: Permanently Closed	CEMETERY AVE	SSE 0 - 1/8 (0.015 mi.)	1	8
ROCKVILLE GENERAL HO Facility Id: 146-3014 Tank Status: Permanently Closed Tank Status: Currently In Use	31 UNION ST	WSW 0 - 1/8 (0.085 mi.)	B22	45
NAINA, LLC Facility Id: 146-3021 Tank Status: Permanently Closed Tank Status: Currently In Use	81 UNION ST	W 1/8 - 1/4 (0.215 mi.)	G34	67
FALLS MILL CORPORATI Facility Id: 146-9496 Tank Status: Permanently Closed	16 VERNON AVE	SSW 1/8 - 1/4 (0.221 mi.)	38	75

State and tribal institutional control / engineering control registries

CT AUL: Environmental Land Use Restriction sites .

A review of the CT AUL list, as provided by EDR, and dated 08/18/2015 has revealed that there is 1 CT AUL site within approximately 0.5 miles of the target property.

Equal/Higher Elevation	Address	Direction / Distance	Map ID	Page
APOLLO PACKAGING, IN Status: Certificate of Title Received	20 MOUNTAIN STREET	NE 1/4 - 1/2 (0.361 mi.)	K51	134
Facility Id: 4411				

State and tribal voluntary cleanup sites

CT VCP: Sites involved in the Voluntary Remediation Program.

A review of the CT VCP list, as provided by EDR, and dated 08/18/2015 has revealed that there is 1 CT VCP site within approximately 0.5 miles of the target property.

Lower Elevation	Address	Direction / Distance	Map ID	Page
HOCKANUM MILL	200 WEST MAIN STREET	WSW 1/4 - 1/2 (0.476 mi.)	M58	157

State and tribal Brownfields sites

Brownfields Inventory From Connecticut Brownfields Redevelopment Authority.

A review of the CT BROWNFIELDS list, as provided by EDR, and dated 06/20/2015 has revealed that there is 1 CT BROWNFIELDS site within approximately 0.5 miles of the target property.

Lower Elevation	Address	Direction / Distance	Map ID	Page
HOCKANUM MILL	200 WEST MAIN STREET	WSW 1/4 - 1/2 (0.476 mi.)	M58	157

ADDITIONAL ENVIRONMENTAL RECORDS

Local Brownfield lists

US BROWNFIELDS: The EPA's listing of Brownfields properties from the Cleanups in My Community program, which provides information on Brownfields properties for which information is reported back to EPA, as well as areas served by Brownfields grant programs.

A review of the US BROWNFIELDS list, as provided by EDR, and dated 06/22/2015 has revealed that there are 2 US BROWNFIELDS sites within approximately 0.5 miles of the target property.

Equal/Higher Elevation	Address	Direction / Distance	Map ID	Page
AMBERBELLE TEXTILES-	104 EAST MAIN STREET	E 1/4 - 1/2 (0.334 mi.)	146	113
Lower Elevation	Address	Direction / Distance	Map ID	Page
HOCKANUM MILL	200 WEST MAIN STREET	WSW 1/4 - 1/2 (0.476 mi.)	M57	155

Other Ascertainable Records

RCRA NonGen / NLR: RCRAInfo is EPA's comprehensive information system, providing access to data supporting the Resource Conservation and Recovery Act (RCRA) of 1976 and the Hazardous and Solid Waste Amendments (HSWA) of 1984. The database includes selective information on sites which generate, transport, store, treat and/or dispose of hazardous waste as defined by the Resource Conservation and Recovery Act (RCRA). Non-Generators do not presently generate hazardous waste.

A review of the RCRA NonGen / NLR list, as provided by EDR, and dated 06/09/2015 has revealed that there are 2 RCRA NonGen / NLR sites within approximately 0.25 miles of the target property.

Lower Elevation	Address	Direction / Distance	Map ID	Page
ROCKVILLE CLEANERS	20 E MAIN ST	E 0 - 1/8 (0.073 mi.)	C14	27
LAVIGNES MOTORS INC	50 WARD ST	WNW 1/8 - 1/4 (0.183 mi.)	F30	57

US MINES: Mines Master Index File. The source of this database is the Dept. of Labor, Mine Safety and Health Administration.

A review of the US MINES list, as provided by EDR, and dated 05/14/2015 has revealed that there is 1 US MINES site within approximately 0.25 miles of the target property.

Lower Elevation	Address	Direction / Distance	Map ID	Page
NIEMANN SAND & GRAVE		SSW 0 - 1/8 (0.058 mi.)	B8	21

CT CPCS: A list of Contaminated or Potentially Contaminated Sites within Connecticut. This list represents the "Hazardous Waste Facilities," as defined in Section 22a-134f of the Connecticut General Statutes (CGS). The list contains the following types of sites: Sites listed on the Inventory of Hazardous Waste Disposal Sites; Sites subject to the Property Transfer Act; Sites at which underground storage tanks are known to have leaked; Sites at which hazardous waste subject to the RCRA; Sites that are included in EPA's (CERCLIS); Sites that are the subject of an order issued by the Commissioner of DEP that requires investigation and remediation of a potential or known source of pollution; and Sites that have entered into one of the Department's Voluntary Remediation Programs.

A review of the CT CPCS list, as provided by EDR, and dated 06/15/2015 has revealed that there are 9 CT CPCS sites within approximately 0.5 miles of the target property.

Equal/Higher Elevation	Address	Direction / Distance	Map ID	Page
GRACE BIBLE BAPTIST Lust Status: LUST Completed (DEP's sig	85 PROSPECT ST. gnificant hazard definition)	NNW 1/8 - 1/4 (0.167 mi.)	29	53
ANO-COIL CORPORATION FINE LINE AUTO Lust Status: LUST Completed (DEP's sig	60 EAST MAIN STREET FLORENCE AVE. pnificant hazard definition)	E 1/8 - 1/4 (0.231 mi.) NW 1/4 - 1/2 (0.359 mi.)	H39 J49	77 129
APOLLO PACKAGING GROVE STREET (FORMER Lust Status: LUST Completed (DEP's sig	20 MOUNTIAN ST 1 GROVE STREET (ROUT pnificant hazard definition)	NE 1/4 - 1/2 (0.361 mi.) E 1/4 - 1/2 (0.367 mi.)	K50 I52	129 141
RUTH HOLLMAN Lust Status: LUST Completed (DEP's sig	26 PLEASANT ST. Inificant hazard definition)	E 1/4 - 1/2 (0.407 mi.)	53	144
PATRICK FORBES Lust Status: LUST Completed (DEP's sig	33 ELLINGTON AVE gnificant hazard definition)	NNW 1/4 - 1/2 (0.439 mi.)	L54	147
Lower Elevation	Address	Direction / Distance	Map ID	Page
XTRA MART	81 UNION ST.	W 1/8 - 1/4 (0.215 mi.)	G35	70

Lust Status: Cleanup Initiated

75 ORCHARD ST.	75 ORCHARD ST.	WNW 1/4 - 1/2 (0.473 mi.) 56	152
Lust Status: LUST Completed (DEP's significant hazard definition)			

CT DRYCLEANERS: A listing of drycleaner facility locations.

A review of the CT DRYCLEANERS list, as provided by EDR, and dated 07/18/2008 has revealed that there is 1 CT DRYCLEANERS site within approximately 0.25 miles of the target property.

Lower Elevation	Address	Direction / Distance	Map ID	Page
TRES-BON DRIVE-IN CL	20 E MAIN ST	E 0 - 1/8 (0.073 mi.)	C11	24

CT LWDS: The Leachate and Waste Water Discharge Inventory Data Layer (LWDS) includes point locations digitized from Leachate and Wastewater Discharge Source maps compiled by the Connecticut DEP.

A review of the CT LWDS list, as provided by EDR, and dated 07/17/2009 has revealed that there is 1 CT LWDS site within approximately 0.25 miles of the target property.

Equal/Higher Elevation	Address	Direction / Distance	Map ID	Page
ANO COIL	60 EAST MAIN STREET	E 1/8 - 1/4 (0.231 mi.)	H40	79
Leachate and Wastewater Number: 4500006				

CT MANIFEST: Facility and manifest data. Manifest is a document that lists and tracks hazardous waste from the generator through transporters to a tsd facility.

A review of the CT MANIFEST list, as provided by EDR, and dated 07/30/2013 has revealed that there are 20 CT MANIFEST sites within approximately 0.25 miles of the target property.

Equal/Higher Elevation	Address	Direction / Distance	Map ID	Page
SNET EPA ld: CTP000023218	33 ELM ST	NNW 0 - 1/8 (0.023 mi.)	A2	9
VERNON TOWN OF EPA ld: CTP000027468	14 PARK PL	E 0 - 1/8 (0.053 mi.)	C6	19
JAMES WRIGHT PRECISI EPA ld: CT\$000021630	4 PARK ST	E 0 - 1/8 (0.066 mi.)	C10	23
ROCKVILLE HIGH SCHOO EPA ld: CTP000020520	30 PARK ST	NE 0 - 1/8 (0.083 mi.)	D17	33
<i>MAQ096092</i> EPA ld: CTD018800458	60 E MAIN ST	E 1/8 - 1/4 (0.231 mi.)	H42	80
ANO COIL EPA Id: CTD018800458	60 E MAIN ST CALL	E 1/8 - 1/4 (0.231 mi.)	H43	97
ANCO COIL CORP EPA Id: CTD018800458	60 EAST MAIN ST	E 1/8 - 1/4 (0.231 mi.)	H45	102
Lower Elevation	Address	Direction / Distance	Map ID	Page
ROCKVILLE GENERAL HO	13 UNION ST	SW 0 - 1/8 (0.047 mi.)	B5	17

EPA Id: CTP000025991				
ROCKVILLE CLEANERS C EPA Id: CTP000005365	20 EAST MAIN ST	E 0 - 1/8 (0.073 mi.)	C13	26
ROCKVILLE CLEANERS EPA ld: CTD981212640	20 EAST MAIN ST	E 0 - 1/8 (0.073 mi.)	C15	28
ROCKVILLE GENERAL HO EPA ld: CTP000012074 EPA ld: CTP000028983	31 UNION ST	WSW 0 - 1/8 (0.085 mi.)	B19	36
ROCKVILLE GENERAL HO EPA Id: CTP000012074	31 UNION ST	WSW 0 - 1/8 (0.085 mi.)	B20	39
ROCKVILLE GENERAL HO EPA Id: CTP000026504	31 UNION ST	WSW 0 - 1/8 (0.085 mi.)	B21	43
ROCKVILLE GENERAL HO EPA Id: CTP000021878	31 UNION ST	WSW 0 - 1/8 (0.085 mi.)	B24	48
VERNON TOWN OF EPA Id: CTP000022388	55 WEST MAIN ST	SSW 1/8 - 1/4 (0.130 mi.)	E26	51
VERNON WEST REALTY EPA Id: CTP000018066	70-74 WEST MAIN ST	SSW 1/8 - 1/4 (0.146 mi.)	E28	52
LAVIGNES MOTORS INC EPA Id: CTD055513642	50 WARD ST	WNW 1/8 - 1/4 (0.183 mi.)	F31	58
ROCKVILLE XTRA MART EPA Id: CTP000008562	81 UNION ST.	W 1/8 - 1/4 (0.215 mi.)	G33	62
EXTRA MART EPA Id: CTP000009774	81 UNION ST	W 1/8 - 1/4 (0.215 mi.)	G36	72
EXTRA MART (X-TRA?) EPA ld: CTP000007203 EPA ld: CTP000013692	81 UNION ST	W 1/8 - 1/4 (0.215 mi.)	G37	73

RI MANIFEST: Hazardous waste manifest information

A review of the RI MANIFEST list, as provided by EDR, and dated 07/30/2013 has revealed that there is 1 RI MANIFEST site within approximately 0.25 miles of the target property.

Equal/Higher Elevation	Address	Direction / Distance	Map ID	Page
ANO COIL CORP EPA ld: CTD018800458	60 E MAIN ST	E 1/8 - 1/4 (0.231 mi.)	H44	97
Manifest Document Number: CTF0	111065			

NY MANIFEST: Manifest is a document that lists and tracks hazardous waste from the generator through transporters to a TSD facility.

A review of the NY MANIFEST list, as provided by EDR, and dated 07/30/2013 has revealed that there are 3 NY MANIFEST sites within approximately 0.25 miles of the target property.

Equal/Higher Elevation	Address	Direction / Distance	Map ID	Page
VERNON TOWN HALL	14 PARK PLACE	E 0 - 1/8 (0.053 mi.)	C7	20

EXECUTIVE SUMMARY

EPA ID: CTP000020520	Address	Direction / Distance	Map ID	Page
ROCKVILLE GENERAL HO	31 UNION STREET	WSW 0 - 1/8 (0.085 mi.)	B23	48

EDR HIGH RISK HISTORICAL RECORDS

EDR Exclusive Records

EDR MGP: The EDR Proprietary Manufactured Gas Plant Database includes records of coal gas plants (manufactured gas plants) compiled by EDR's researchers. Manufactured gas sites were used in the United States from the 1800's to 1950's to produce a gas that could be distributed and used as fuel. These plants used whale oil, rosin, coal, or a mixture of coal, oil, and water that also produced a significant amount of waste. Many of the byproducts of the gas production, such as coal tar (oily waste containing volatile and non-volatile chemicals), sludges, oils and other compounds are potentially hazardous to human health and the environment. The byproduct from this process was frequently disposed of directly at the plant site and can remain or spread slowly, serving as a continuous source of soil and groundwater contamination.

A review of the EDR MGP list, as provided by EDR, has revealed that there is 1 EDR MGP site within approximately 1 mile of the target property.

Lower Elevation	Address	Direction / Distance	Map ID	Page
ROCKVILLE GAS AND EL	MAPLE STREET	W 1/2 - 1 (0.712 mi.)	N60	173

EDR US Hist Auto Stat: EDR has searched selected national collections of business directories and has collected listings of potential gas station/filling station/service station sites that were available to EDR researchers. EDR's review was limited to those categories of sources that might, in EDR's opinion, include gas station/filling station/service station establishments. The categories reviewed included, but were not limited to gas, gas station, gasoline station, filling station, auto, automobile repair, auto service station, service station, etc. This database falls within a category of information EDR classifies as "High Risk Historical Records", or HRHR. EDR's HRHR effort presents unique and sometimes proprietary data about past sites and operations that typically create environmental concerns, but may not show up in current government records searches.

A review of the EDR US Hist Auto Stat list, as provided by EDR, has revealed that there is 1 EDR US Hist Auto Stat site within approximately 0.25 miles of the target property.

Lower Elevation	Address	Direction / Distance	Map ID	Page
Not reported	50 WARD ST	WNW 1/8 - 1/4 (0.183 mi.)	F32	62

EXECUTIVE SUMMARY

EDR US Hist Cleaners: EDR has searched selected national collections of business directories and has collected listings of potential dry cleaner sites that were available to EDR researchers. EDR's review was limited to those categories of sources that might, in EDR's opinion, include dry cleaning establishments. The categories reviewed included, but were not limited to dry cleaners, cleaners, laundry, laundromat, cleaning/laundry, wash & dry etc. This database falls within a category of information EDR classifies as "High Risk Historical Records", or HRHR. EDR's HRHR effort presents unique and sometimes proprietary data about past sites and operations that typically create environmental concerns, but may not show up in current government records searches.

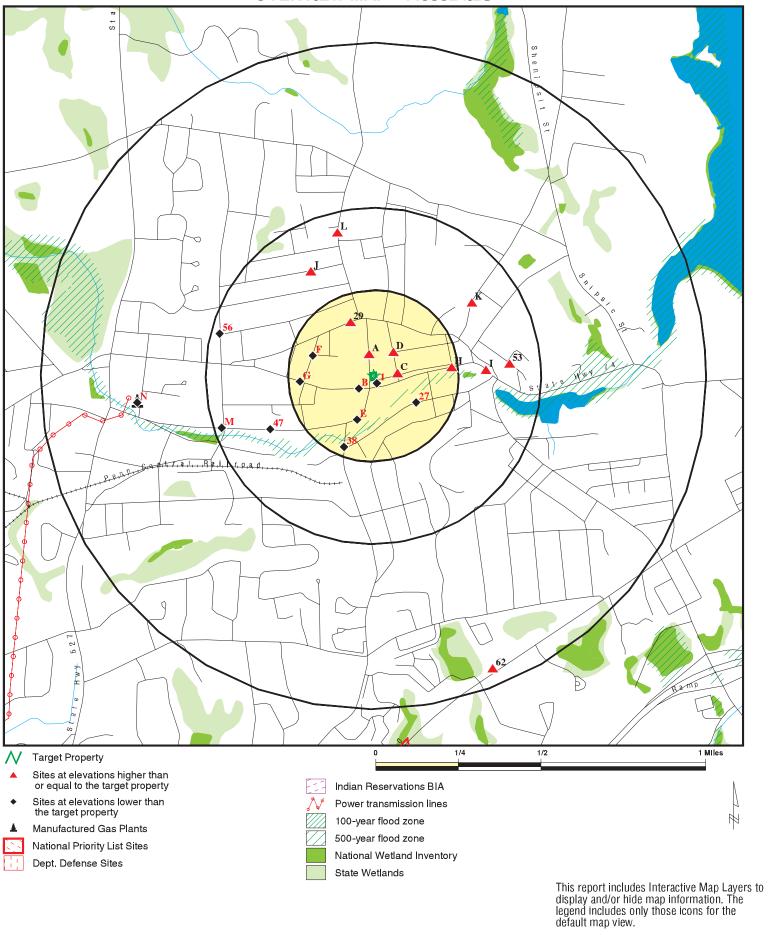
A review of the EDR US Hist Cleaners list, as provided by EDR, has revealed that there is 1 EDR US Hist Cleaners site within approximately 0.25 miles of the target property.

Lower Elevation	Address	Direction / Distance	Map ID	Page
Not reported	114 BROOKLYN ST	ESE 1/8 - 1/4 (0.142 mi.)	27	52

EXECUTIVE SUMMARY

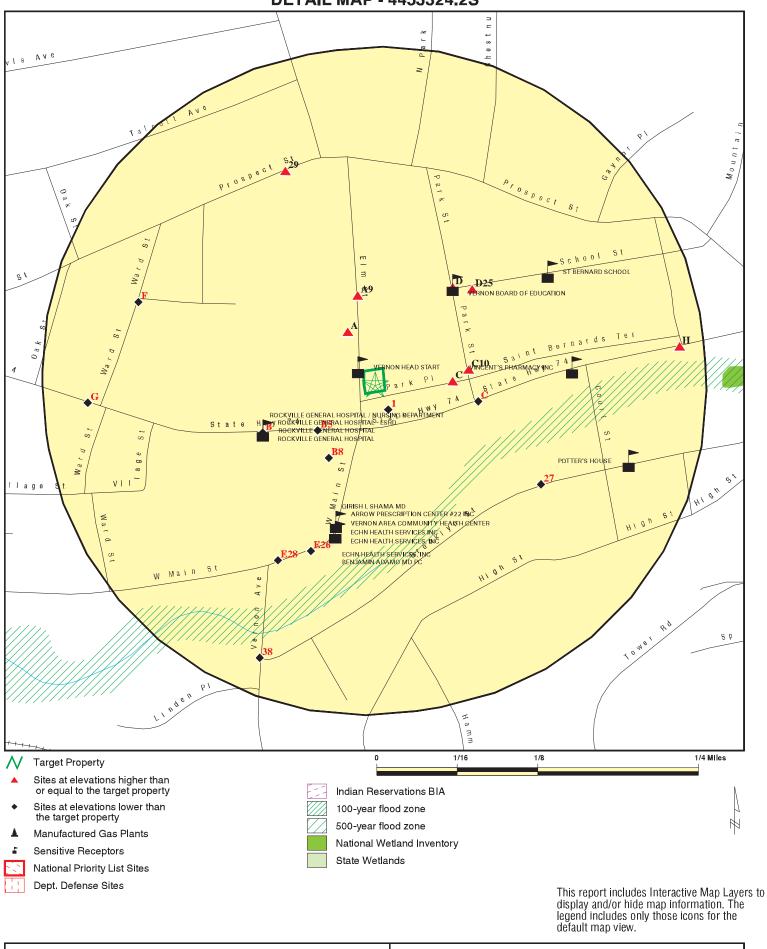
There were no unmapped sites in this report.

OVERVIEW MAP - 4453324.2S



ADDRESS:	INQUIRY #:	Tighe & Bond Samantha Avis 4453324.2s October 30, 2015 1:52 pm
	Consulate	+ @ 2015 EDD Ing @ 2010 Tale Atlag Bal 07/2000

DETAIL MAP - 4453324.2S



SITE NAME:	Citizens Block	CLIENT:	Tighe & Bond
ADDRESS:	28-36 PARK PL	CONTACT:	Samantha Avis
	Vernon Rockville CT 06066	INQUIRY #:	4453324.2s
LAT/LONG:	41.8675 / 72.4493	DATE:	October 30, 2015 1:54 pm

Database	Search Distance (Miles)	Target Property	< 1/8	1/8 - 1/4	1/4 - 1/2	1/2 - 1	> 1	Total Plotted
STANDARD ENVIRONMEN	TAL RECORDS							
Federal NPL site list								
NPL Proposed NPL NPL LIENS	1.000 1.000 TP		0 0 NR	0 0 NR	0 0 NR	0 0 NR	NR NR NR	0 0 0
Federal Delisted NPL si	te list							
Delisted NPL	1.000		0	0	0	0	NR	0
Federal CERCLIS list								
FEDERAL FACILITY CERCLIS	0.500 0.500		0 0	0 0	0 0	NR NR	NR NR	0 0
Federal CERCLIS NFRA	P site List							
CERC-NFRAP	0.500		0	0	0	NR	NR	0
Federal RCRA CORRAC	TS facilities lis	st						
CORRACTS	1.000		0	0	0	0	NR	0
Federal RCRA non-COR	RACTS TSD fa	acilities list						
RCRA-TSDF	0.500		0	0	0	NR	NR	0
Federal RCRA generato	rs list							
RCRA-LQG RCRA-SQG RCRA-CESQG	0.250 0.250 0.250		0 0 0	0 1 0	NR NR NR	NR NR NR	NR NR NR	0 1 0
Federal institutional cor engineering controls re								
LUCIS US ENG CONTROLS US INST CONTROL	0.500 0.500 0.500		0 0 0	0 0 0	0 0 0	NR NR NR	NR NR NR	0 0 0
Federal ERNS list								
ERNS	TP		NR	NR	NR	NR	NR	0
State- and tribal - equiva	alent CERCLIS	;						
CT SHWS CT SDADB	1.000 0.500		0 2	0 1	0 3	2 NR	NR NR	2 6
State and tribal landfill a solid waste disposal sit								
CT SWF/LF	0.500		0	0	0	NR	NR	0
State and tribal leaking	storage tank li	sts						
CT LUST INDIAN LUST	0.500 0.500		0 0	2 0	6 0	NR NR	NR NR	8 0
State and tribal register	ed storage tan	k lists						
FEMA UST	0.250		0	0	NR	NR	NR	0

Database	Search Distance (Miles)	Target Property	< 1/8	1/8 - 1/4	1/4 - 1/2	1/2 - 1	> 1	Total Plotted
CT UST CT AST INDIAN UST	0.250 0.250 0.250		6 0 0	3 0 0	NR NR NR	NR NR NR	NR NR NR	9 0 0
State and tribal institution control / engineering co		25						
CT ENG CONTROLS CT AUL	0.500 0.500		0 0	0 0	0 1	NR NR	NR NR	0 1
State and tribal voluntar	y cleanup sit	es						
CT VCP INDIAN VCP	0.500 0.500		0 0	0 0	1 0	NR NR	NR NR	1 0
State and tribal Brownfie	elds sites							
CT BROWNFIELDS	0.500		0	0	1	NR	NR	1
ADDITIONAL ENVIRONMEN	NTAL RECORD	s						
		_						
Local Brownfield lists								
US BROWNFIELDS	0.500		0	0	2	NR	NR	2
Local Lists of Landfill / S Waste Disposal Sites	Solid							
CT SWRCY INDIAN ODI DEBRIS REGION 9 ODI	0.500 0.500 0.500 0.500		0 0 0	0 0 0 0	0 0 0 0	NR NR NR NR	NR NR NR NR	0 0 0 0
Local Lists of Hazardou Contaminated Sites			0	0	0			0
US HIST CDL CT CDL US CDL	TP TP TP		NR NR NR	NR NR NR	NR NR NR	NR NR NR	NR NR NR	0 0 0
Local Land Records								
CT PROPERTY CT LIENS LIENS 2	TP TP TP		NR NR NR	NR NR NR	NR NR NR	NR NR NR	NR NR NR	0 0 0
Records of Emergency	Release Repo	orts						
HMIRS CT SPILLS CT SPILLS 90	TP TP TP		NR NR NR	NR NR NR	NR NR NR	NR NR NR	NR NR NR	0 0 0
Other Ascertainable Rec	cords							
RCRA NonGen / NLR FUDS DOD SCRD DRYCLEANERS US FIN ASSUR	0.250 1.000 1.000 0.500 TP		1 0 0 NR	1 0 0 0 NR	NR 0 0 0 NR	NR 0 NR NR	NR NR NR NR NR	2 0 0 0 0

Database	Search Distance (Miles)	Target Property	< 1/8	1/8 - 1/4	1/4 - 1/2	1/2 - 1	> 1	Total Plotted
EPA WATCH LIST	TP					NR	NR	
2020 COR ACTION	0.250		NR 0	0	NR NR	NR	NR	0 0
TSCA	0.230 TP		NR	NR	NR	NR	NR	0
TRIS	TP		NR	NR	NR	NR	NR	0
SSTS	TP		NR	NR	NR	NR	NR	õ
ROD	1.000		0	0	0	0	NR	0
RMP	TP		NR	NR	NR	NR	NR	0
RAATS	TP		NR	NR	NR	NR	NR	0
PRP	TP		NR	NR	NR	NR	NR	0
PADS	TP		NR	NR	NR	NR	NR	0
ICIS	TP		NR	NR	NR	NR	NR	0
FTTS	TP		NR	NR	NR	NR	NR	0
MLTS COAL ASH DOE	TP TP		NR NR	NR NR	NR NR	NR NR	NR NR	0 0
COAL ASH EPA	0.500		0	0	0	NR	NR	0
PCB TRANSFORMER	TP		NR	NR	NR	NR	NR	0
RADINFO	TP		NR	NR	NR	NR	NR	õ
HIST FTTS	TP		NR	NR	NR	NR	NR	0
DOT OPS	TP		NR	NR	NR	NR	NR	0
CONSENT	1.000		0	0	0	0	NR	0
INDIAN RESERV	1.000		0	0	0	0	NR	0
UMTRA	0.500		0	0	0	NR	NR	0
LEAD SMELTERS	TP		NR	NR	NR	NR	NR	0
US AIRS	TP		NR	NR	NR	NR	NR	0
US MINES FINDS	0.250 TP		1 NR	0 NR	NR NR	NR NR	NR NR	1 0
CT AIRS	TP		NR	NR	NR	NR	NR	0
CT CPCS	0.500		0	3	6	NR	NR	9
CT DRYCLEANERS	0.250		1	Ő	NR	NR	NR	1
CTENF	TP		NR	NR	NR	NR	NR	Ō
CT Financial Assurance	TP		NR	NR	NR	NR	NR	0
CT LEAD	TP		NR	NR	NR	NR	NR	0
CT LWDS	0.250		0	1	NR	NR	NR	1
CT MANIFEST	0.250		11	9	NR	NR	NR	20
RIMANIFEST	0.250		0	1	NR	NR	NR	1
NY MANIFEST	0.250		3	0	NR	NR	NR	3
CT NPDES CT SEH	TP 0.500		NR 0	NR 0	NR 0	NR NR	NR NR	0 0
CT SER	0.500		0	0	0	INK	INF	0
EDR HIGH RISK HISTORICA	L RECORDS							
EDR Exclusive Records								
EDR MGP	1.000		0	0	0	1	NR	1
EDR US Hist Auto Stat	0.250		0	1	NR	NR	NR	1
EDR US Hist Cleaners	0.250		0	1	NR	NR	NR	1
EDR RECOVERED GOVERN		/ES						
Exclusive Recovered Go	vt. Archives							
			NR					0
CT RGA HWS	TP		INF	NR	NR	NR	NR	0

Database	Search Distance (Miles)	Target Property	< 1/8	1/8 - 1/4	1/4 - 1/2	1/2 - 1	> 1	Total Plotted
CT RGA LUST	TP		NR	NR	NR	NR	NR	0
- Totals		0	25	24	20	3	0	72

NOTES:

TP = Target Property

NR = Not Requested at this Search Distance

Sites may be listed in more than one database

Database(s)

EDR ID Number EPA ID Number

1 SSE < 1/8	GROVE HILL CEMETERY AVE CEMETERY AVE VERNON, CT		CT UST	U002022875 N/A
0.015 mi.				
80 ft.				
Relative: Lower Actual:	UST: Facility State: Facility Id: Latitude:	CT 146-2613 41.836458		
411 ft.	Longitude:	-72.462896		
	Contact: Owner Name: Owner Address: Owner City/State/Zip: Owner Phone: Owner Phone Ext: Affiliation Type: Contact Name: Contact Title: Contact EMail: Owner Name: Owner Address: Owner City/State/Zip: Owner Phone: Owner Phone Ext: Affiliation Type: Contact Name: Contact Title: Contact Title: Contact Title: Contact Title: Contact Title: Contact EMail: Tank ID: Compartment ID: Tank Status: Tank Material: Secondary Material: Capacity: Substance: Date Installed: Date Last Used: Closure Status: Pipe Material: Pipe Mode Description: Spill Installed: Overfill Installed: Tank Latitude: Tank Latitude: Tank Latitude: Tank Latitude: Tank Material: Secondary Material: Compartment ID: Tank Status: Tank Material: Secondary Material: Capacity: Substance:	TOWN OF VERNON 14 PARK PL VERNON, CT 060663291 (203) 872-8591 Not reported Owner GEORGE FETKO Not reported Not reported Not reported Not reported Not reported Registrant Not reported Not reported Not reported Not reported Not reported So0 Gasoline 01/01/1968 Not reported Diff reported Not reported So0 Gasoline 01/01/1968 Not reported Not reported Not reported So1 Premanently Closed Not reported Not report		
	Date Installed:	01/01/1950		

Map ID	
Direction	
Distance	
Elevation	Site

Database(s)

EDR ID Number EPA ID Number

	GROVE HILL CEMETERY AVE (Continued)			U002022875
	Date Last Used: Closure Status: Pipe Material: Pipe Mode Description: Spill Installed: Overfill Installed: Tank Latitude: Tank Longitude:	01/01/1950 Tank Filled with Inert Material Bare Steel Not reported Not reported Not reported Not reported Not reported		
A2 NNW < 1/8 0.023 mi. 121 ft.	SNET 33 ELM ST ROCKVILLE, CT 06066 Site 1 of 4 in cluster A		CT MANIFEST	S109750734 N/A

121 ft. Relative:

Higher

Actual: 441 ft.

ite 1 of 4 in cluster A	
CT MANIFEST:	
Detail:	
Year:	2000
Manifest Id:	MAK079139
EPA ID:	CTP000023218
TSDF EPA ID:	MAD047075734
TSDF Name:	JONES ENVIRONMENTAL SERVICES NE INC
TSDF Address:	263 HOWARD ST
TSDF City,St,Zip:	LOWELL, MA 01851
TSDF Country:	USA
TSDF Telephone:	Not reported
Transport Date:	01/27/2000
Transporter EPA ID:	CTD983896341
Transporter Name:	WASTE MGT OF CT INC
Transporter Address:	Not reported
Transporter City, St, Zip:	СТ
Transporter Country:	USA
Transporter Phone:	Not reported
Trans 2 Date:	Not reported
Trans 2 EPA ID:	Not reported
Trans 2 Name:	Not reported
Trans 2 Address:	Not reported
Trans 2 City,St,Zip:	СТ
Trans 2 Country:	USA
Trans 2 Phone:	Not reported
Generator Phone:	Not reported
Generator Mailing Addr:	33 ELM ST
Generator Mailing City/State/Zip:	
Generator Mailing Country:	USA
Special Handling:	Not reported
Discrepancies:	No
Date Shipped:	01/27/2000
Date Received:	01/31/2000
Last modified date:	04/27/2004
Last modified by:	IG
Comments:	Not reported
Waste:	
Year:	2000
Manifest Id:	MAK079139
Waste Occurence:	1
UNNA:	3077

TC4453324.2s Page 9

Map ID Direction		MAP FINDINGS		
Distance Elevation	Site		Database(s)	EDR ID Number EPA ID Number
	SNET (Continued)			S109750734
	Hazard Class: US Dot Description: No of Containers: Container Type: Quantity: Weight/Volume: Additional Description: Handling Code: Date Record Was Last Modifi DEO Who Last Modified Reco EPA Waste Code: Recycled Waste?: Date Record Was Last Modifi	ord: IG D008 False		
A3 NNW < 1/8 0.023 mi. 121 ft.	ROCKVILLE CENTRAL OFFICE# 33 ELM ST VERNON, CT 06066 Site 2 of 4 in cluster A	5541	CT UST	U002173015 N/A
Relative:	UST:			
Higher	Facility State:	Not reported		
Actual:	Facility Id: Latitude:	146-2867 41.868155		
441 ft.	Longitude:	-72.449698		
	Contact: Owner Name: Owner Address: Owner City/State/Zip: Owner Phone: Owner Phone Ext: Affiliation Type: Contact Name: Contact Title: Contact EMail: Owner Name: Owner Address: Owner City/State/Zip: Owner Phone Ext: Affiliation Type: Contact Name: Contact Title: Contact Title: Contact EMail: Owner Name: Owner Address: Owner City/State/Zip: Owner Address: Owner City/State/Zip: Owner Address: Owner City/State/Zip: Owner Address: Owner City/State/Zip: Owner Phone Ext: Affiliation Type: Contact Title: Contact Name: Contact Name: Contact Title: Contact Title: Contact Title: Contact Title:	FRONTIER COMMUNICATIONS CORPORATION 310 Orange St New Haven, CT (800) 590-6605 Not reported Billing Contact Henry Reboira Not reported henry.reboira@ftr.com Michael Theriault 70 Broad St Middletown, CT (860) 343-0318 Not reported Class A Operator Not reported michael.j.theriualt@ftr.com Michael Theriault 70 Broad St Middletown, CT (860) 343-0318 Not reported Class B Operator Not reported Class B Operator		

Database(s) EPA ID

EDR ID Number EPA ID Number

ROCKVILLE CENTRAL OFFICE# 5541 (Continued)

FRONTIER COMMUNICATIONS CORPORATION **Owner Name:** 310 Orange St Owner Address: Owner City/State/Zip: New Haven, CT Owner Phone: (800) 590-6605 Owner Phone Ext: Not reported Operator Affiliation Type: Contact Name: Henry Reboira Contact Title: Not reported Contact EMail: henry.reboira@ftr.com FRONTIER COMMUNICATIONS CORPORATION **Owner Name:** 310 Orange St **Owner Address:** New Haven, CT Owner City/State/Zip: **Owner Phone:** (800) 590-6605 Owner Phone Ext: Not reported Affiliation Type: Owner Contact Name: Henry Reboira Contact Title: Not reported Contact EMail: henry.reboira@ftr.com **Owner Name:** FRONTIER COMMUNICATIONS CORPORATION Owner Address: 310 Orange St Owner City/State/Zip: New Haven, CT **Owner Phone:** (800) 590-6605 Owner Phone Ext: Not reported Affiliation Type: **Primary Contact** Contact Name: Henry Reboira Contact Title: Not reported Contact EMail: henry.reboira@ftr.com Owner Name: FRONTIER COMMUNICATIONS CORPORATION Owner Address: 310 Orange St Owner City/State/Zip: New Haven, CT **Owner Phone:** (800) 590-6605 Owner Phone Ext: Not reported Affiliation Type: Property Owner Henry Reboira Contact Name: Contact Title: Not reported henry.reboira@ftr.com Contact EMail: FRONTIER COMMUNICATIONS CORPORATION Owner Name: 310 Orange St Owner Address: Owner City/State/Zip: New Haven, CT (800) 590-6605 **Owner Phone:** Owner Phone Ext: Not reported Affiliation Type: Registrant Contact Name: Henry Reboira Contact Title: Not reported Contact EMail: henry.reboira@ftr.com Tank ID: A1 Compartment ID: а Tank Status: **Permanently Closed** Tank Material: Asphalt Coated or Bare Steel Secondary Material: Not reported Capacity: 2500

Database(s)

EDR ID Number EPA ID Number

ROCKVILLE CENTRAL OFFICE# 5541 (Continued)

Substance: Gasoline 06/01/1967 Date Installed: Date Last Used: 04/01/1989 **Closure Status:** Tank was Removed From Ground Pipe Material: **Bare Steel** Pipe Mode Description: Not reported Spill Installed: Not reported Overfill Installed: Not reported Tank Latitude: Not reported Tank Longitude: Not reported Tank ID: A1R1 Compartment ID: Not reported **Currently In Use** Tank Status: Tank Material: Coated & Cathodically Protected Steel (sti-P3) Secondary Material: **Double Walled** 3000 Capacity: Substance: Diesel 04/01/1989 Date Installed: Date Last Used: Not reported Not reported **Closure Status:** Pipe Material: Flexible Plastic Pipe Mode Description: Containment Sumps @ Tanks, Double Walled, Metallic piping isolated from soil and water Spill Installed: Spill Bucket Overfill Installed: Audible Alarm Tank Latitude: 41.868155 Tank Longitude: -72.449698 Tank ID: B2 Compartment ID: а Tank Status: **Permanently Closed** Asphalt Coated or Bare Steel Tank Material: Secondary Material: Not reported 2000 Capacity: Substance: Heating Oil(on-site consumption) 06/01/1967 Date Installed: 04/01/1989 Date Last Used: Tank was Removed From Ground **Closure Status:** Pipe Material: Bare Steel Pipe Mode Description: Not reported Not reported Spill Installed: Overfill Installed: Not reported Tank Latitude: Not reported Tank Longitude: Not reported Tank ID: B2R1 Compartment ID: Not reported **Tank Status:** Currently In Use Coated & Cathodically Protected Steel (sti-P3) Tank Material: Secondary Material: **Double Walled** Capacity: 1500 Substance: Heating Oil(on-site consumption) Date Installed: 04/01/1989

U002173015

Database(s) EPA ID

EDR ID Number EPA ID Number

Not reported **Not reported** Other (Specify) Double Walled,Metallic piping isolated from soil and water Spill Bucket Audible Alarm 41.868155 -72.449698

Tank ID: Compartment ID: Tank Status: Tank Material: Secondary Material: Capacity: Substance: Date Installed: Date Last Used: **Closure Status:** Pipe Material: Pipe Mode Description: Spill Installed: Overfill Installed: Tank Latitude: Tank Longitude:

Date Last Used:

Closure Status:

Pipe Material: Pipe Mode Description:

Spill Installed:

Tank Latitude:

Overfill Installed:

Tank Longitude:

СЗ а **Permanently Closed** Asphalt Coated or Bare Steel Not reported 1500 Gasoline 01/01/1950 05/01/1992 Tank was Removed From Ground Not reported Not reported Not reported Not reported Not reported Not reported

A4 SNET NNW 33 (35) ELM STREET < 1/8 VERNON, CT 0.033 mi. 174 ft. Site 3 of 4 in cluster A Site Discovery and Assessment: **Relative:** 4921 Facility ID: Higher Rem Master ID: 5183 Actual: PTP Id: 2939 443 ft. WPC Number: Not reported Not reported Postal District: Not reported Latitude: Longitude: Not reported Lat/Long Determined By: Not reported Ground Water Quality Classification: Not reported Surface Water Quality Classification: Not reported Waste Type: Not reported Disposal: Not reported Sample Data Available: False Not reported Updated By: Update Program: Not reported Updated: Not reported Date Created: Not reported Duplicate: False SDA Federal: EPA CERCLIS Id: Not reported Number EPA RCRIS Id: Not reported Site on EPA's CERCLIS: Not reported Site Archived from CERCLIS: Not reported

U002173015

CT SDADB S104563399 CT PROPERTY N/A

Database(s)

EDR ID Number EPA ID Number

S104563399

SNET (Continued)

(••••••••)	
Archive Date: EPA's Removal at Site: Deferred to another EPA Program: EPA Env Priority Initiative Site: Federal Facility: Site on EPA's National Priority List: Part of an NPL site: RCRA Generator Status: RCRA Permit Status:	Not reported Not reported Not reported Not reported Not reported Not reported Not reported Not reported Not reported
SDA Referral: Referral Id: Source of referral: Date Received: Staff Assigned: Remediation Program: Date dt_assigned: Remediation Complete Approved DEP/Verified by LEP: Outcome:	5091 PTP 11/4/1998 Not reported PTP Not reported 11/4/1998 PTP
 SDA Remedial: Remedial Id: PTP Id: Remediation Program: Remediation Program Entered: Staff Assigned: Remediation Program: Date dt_assign: Project Phase: Order issued: Order Number: Date order issued: Remedial Investigation Start: Remedial Investigation Completed: Remedial Design Start: Remedial Design complet: Remedial Action Start: Remedial Action Completed: Date Oper/ maintenance Started: GW monitoring: Remediation complete Approved DEP/Verified by LEP: 	Not reported Not reported
SDA Orders: Order Id: Order Number: Date order issued: Staff Assigned: Type of Order: Order Respondent: Admin Appeal Date: Date of Admin Appeal Ruling: Date of Admin Appeal Ruling: Date of Admin Appeal Ruling: Date of Final Order: Date of Court Appeal: Date of Court Appeal: Date of Court Ruling: Date of Court Ruling: Date Order Modified: Date Referred to AG: Judgement:	Not reported Not reported

Database(s)

EDR ID Number EPA ID Number

04563399

SNET (Continued)	S10456339
Date of AGR judgement:	Not reported
Penalty assessed:	Not reported
Order Complete:	Not reported
In compliance:	Not reported
Comments:	Not reported
CT Property:	
Seller Name:	SNET
Buyer Name:	SBC Communications Inc.
Certifying Party:	SNET/Donald Shassian
Certifying Attention Person:	Not reported
Title Of Certifying Person:	Not reported
Certifying Person Address:	Not reported
Certifying Person City,St,Zip:	Not reported
Property Transfer Forms:	Form I (DEP-PERD-PTP-201) when no release of hazardous waste has
	occurred at the parcel being transferred.
Date Recieved:	11/04/1998
Ackn Date:	01/14/1999
Determination Date:	Not reported
LEP Verified/DEP Approval Date: Rem Id:	Not reported
Remediation Location Id:	4004 6420
Date Entered:	Not reported
Program:	Property Transfer Program
GAO Site:	False
Staff Full Name:	Not reported
Super/Date:	Not reported
Stage Of Project:	Not reported
RP Level Of Activity:	Not reported
RP Needed Level Of Activity:	Not reported
Staff Level Of Activity:	Not reported
Staff Needed Level Of Activity:	Not reported
Public Intrest:	Not reported
PRP Cooperation:	Not reported
Enforcement Status:	Not reported
Level Of Complexity:	Not reported
Complex Eng Or Sci:	False
Complex Due To Public Involvement:	False
Politically Complex: Complex Enforcement:	False False
Coordination With Other Bureaus:	False
EPA Involvement:	False
Staff Prefrence:	Not reported
Readiness For Transfer:	Not reported
Project Transfer Time:	Not reported
Transfer Comments:	Not reported
Staff As Of July 2000:	Not reported
Initial Staff:	Not reported
Type Of Transfer:	Not reported
Salutation:	Not reported
Relationship To Transfer:	transferor
Audit Date:	Not reported
Verif Type:	Not reported
Audit Outcome:	Not reported
GW:	Not reported
Basin:	Not reported 200
1st Payment:	200

Database(s)

EDR ID Number EPA ID Number

S104563399

SNET (Continued)

Pay Tag1: 2nd Payment: Pay Tag2: RTN: Revised: ECAF Received: Old Determination Date: Redeterminationdate: Previous Determination: Monitoringoption: Postremedialmonitoring: Schedule Of I/R: Schedule Overdue: Aprvl Sched: Yr 1 Report: Yr 2 Report: Report Overdue: Ext Aprvl Sched: License #: Project Phase: PT Comments: EPA Id Number: GW Class: SW Class: AO/C0: Water Lead(Y Or N): Priority: Project Status(A, I Or D): Last Updated: SR Comments: Priority Or Work-Load: Status: Notes: Special Project Name: Special Project Comments: DOT Project: Pt Counter: **Project Complete:** Project Inactive: Int Deposit #: Deposit #: Spill Case #: Diversion Id: Public Notice: **RAP Received: RAP** Approved: Compliance Category: Delete Record: ECAF Reviewed By: Not Locatable: Primary Address: AKA Site Name: Primary Site Name: AKA Site Address: Lead:

Not reported False False Not reported False Not reported False True False True False Not reported

Database(s)

EDR ID Number EPA ID Number

B5 SW < 1/8 0.047 mi.	ROCKVILLE GENERAL HOSPITAL 13 UNION ST ROCKVILLE, CT 06066		CT MANIFEST	S109752264 N/A
248 ft.	Site 1 of 8 in cluster B			
Relative	CT MANIFEST:			
SW < 1/8 0.047 mi.	13 UNION ST ROCKVILLE, CT 06066 Site 1 of 8 in cluster B CT MANIFEST: Detail: Year: Manifest Id: EPA ID: TSDF EPA ID: TSDF EPA ID: TSDF Address: TSDF City,St,Zip: TSDF Country: TSDF Telephone: Transport Date: Transporter PA ID: Transporter Name: Transporter City,St,Zip: Transporter City,St,Zip: Transporter City,St,Zip: Transporter Phone: Trans 2 Date: Trans 2 Date: Trans 2 Date: Trans 2 Country: Trans 2 Country: Trans 2 Country: Trans 2 Country: Trans 2 Country: Trans 2 Phone: Generator Mailing Addr: Generator Mailing City/State/Zip: Generator Mailing Country: Special Handling: Discrepancies: Date Shipped: Date Received: Last modified date: Last modified date: Last modified date: Last modified by: Comments:	USA Not reported No 08/15/2001 08/16/2001 04/27/2004 IG Not reported 2001 CTF1017564 1 1263 3	CT MANIFEST	
	US Dot Description: No of Containers:	paint related material, paint 001		
	Container Type: Quantity: Weight/Volume: Additional Description: Handling Code: Date Record Was Last Modified:	DM 200 P Not reported Not reported		
	DEO Who Last Modified Record:	IG		

Database(s)

EDR ID Number EPA ID Number

ROCKVILLE GENERAL HOSPITAL (Continued)

EPA Waste Code:

(
EPA Waste Code:	D001
Recycled Waste?:	False
Date Record Was Last Modified:	2004-04-27 00:00:00
EPA Waste Code:	D009
Recycled Waste?:	False
Date Record Was Last Modified:	2004-04-27 00:00:00
EPA Waste Code:	D001
Recycled Waste?:	False
Date Record Was Last Modified:	
X	2224
Year: Manifest Id:	2001 CTF1017564
Waste Occurence:	2
UNNA:	3077
Hazard Class:	9
US Dot Description:	ENVIRONMENTALLY HAZ. SUBSTANCES, SOLID
No of Containers:	002
Container Type:	DM
Quantity:	200 P
Weight/Volume: Additional Description:	P Not reported
Handling Code:	Not reported
Date Record Was Last Modified:	
DEO Who Last Modified Record:	
EPA Waste Code:	D001
Recycled Waste?:	False
Date Record Was Last Modified:	2004-04-27 00:00:00
EPA Waste Code:	D009
Recycled Waste?:	False
Date Record Was Last Modified:	2004-04-27 00:00:00
EPA Waste Code:	D001
Recycled Waste?:	False
Date Record Was Last Modified:	
X	2224
Year: Manifest Id:	2001 CTF1017564
Waste Occurence:	3
UNNA:	1950
Hazard Class:	2.1
US Dot Description:	aerosols
No of Containers:	001
Container Type:	DF
Quantity: Weight/Volume:	10 P
Additional Description:	P Not reported
Handling Code:	Not reported
Date Record Was Last Modified:	•
DEO Who Last Modified Record:	IG
EPA Waste Code:	D001
Recycled Waste?:	False
Date Record Was Last Modified:	2004-04-27 00:00:00
EDA Maata Cada	D000

D009

S109752264

MAP FINDINGS

EDR ID Number Database(s)

EPA ID Number

S109752264

Recycled Waste?: False Date Record Was Last Modified: 2004-04-27 00:00:00

EPA Waste Code: D001 Recycled Waste?: False Date Record Was Last Modified: 2004-04-27 00:00:00

C6 East < 1/8 0.053 mi.	VERNON TOWN OF 14 PARK PL VERNON, CT 06066		CT MANIFEST	S109753504 N/A
281 ft.	Site 1 of 8 in cluster C			
Relative:	CT MANIFEST:			
Higher	Detail:			
Actual: 424 ft.	Year: Manifest Id: EPA ID: TSDF EPA ID: TSDF Address: TSDF Address: TSDF City,St,Zip: TSDF Country: TSDF Telephone: Transport Date: Transporter EPA ID: Transporter Name: Transporter Address: Transporter Country: Transporter Country: Transporter Phone: Trans 2 Date: Trans 2 Date: Trans 2 Date: Trans 2 PA ID: Trans 2 PA ID: Trans 2 Country: Trans 2 Country: Trans 2 Country: Trans 2 Country: Trans 2 Phone: Generator Phone: Generator Mailing Addr: Generator Mailing Addr: Generator Mailing Country: Special Handling: Discrepancies: Date Shipped: Date Received: Last modified date: Last modified date: Last modified by: Comments:	USA Not reported 09/24/2003 10/15/2003 10/08/2004 CYF		
	Comments:	Not reported		

Database(s)

EDR ID Number EPA ID Number

C7 East < 1/8 0.053 mi.	VERNON TOWN HALL 14 PARK PLACE VERNON, CT 06066		NY MANIFEST	1009220824 N/A
281 ft.	Site 2 of 8 in cluster C			
Relative: Higher Actual: 424 ft.	NY MANIFEST: EPA ID: Country: Location Address 1: Location Address 2: Location City: Location State: Location Zip Code: Location Zip Code 4:	CTP000027468 USA 14 PARK PLACE Not reported VERNON CT 06066 Not reported		
	Mailing Info: Name: Contact: Address: City/State/Zip: Country: Phone:	VERNON TOWN HALL JOHN ZETTERGREN 14 PARK PLACE VERNON ROCKVILLE, CT 06066 USA 860-870-3665		
	Manifest:			
	Document ID: Manifest Status: Trans1 State ID: Trans2 State ID: Generator Ship Date: Trans1 Recv Date: Trans1 Recv Date: TSD Site Recv Date: Part A Recv Date: Part B Recv Date: Generator EPA ID: Trans1 EPA ID: Trans2 EPA ID: TSDF ID: Waste Code: Quantity: Units: Number of Containers: Container Type: Handling Method: Specific Gravity: Waste Code: Quantity: Units: Number of Containers: Container Type: Handling Method: Specific Gravity: Waste Code: Quantity: Units: Number of Containers: Container Type: Handling Method: Specific Gravity: Year:	NYG3555459 Not reported CT17764A ME0453881 11/17/2003 11/17/2003 11/21/2003 12/09/2003 Not reported Not reported CTP000027468 CTD983896341 NJD054126164 NYD049836679 D008 - LEAD 5.0 MG/L TCLP 00600 P - Pounds 003 DM - Metal drums, barrels L Landfill. 01.00 D008 - LEAD 5.0 MG/L TCLP 00110 G - Gallons (liquids only)* (8.3 pounds) 002 DM - Metal drums, barrels T Chemical, physical, or biological treatment. 01.00 2003		
	Document ID: Manifest Status:	NYG3555198 Not reported		

Database(s)

EDR ID Number EPA ID Number

VERNON TOWN HALL (Continued)

NIEMANN SAND & GRAVE	LINC	US MINE
TOLLAND (County), CT		
Site 2 of 8 in cluster B		
US MINES: Mine ID: SIC code(s): Entity name: Company: Status: Status: Status date: Operation Class: Number of shops: Number of plants: Latitude: Longitude:	0600500 144200 000000 000000 000000 000000 NIEMANN PIT AND PLANT NIEMANN SAND & GRAVEL INC 4 19790905 non-Coal Mining 0 0 0 00 00 00 000 00 00	
ROCKVILLE PUBLIC LIBR 52 ELM ST VERNON, CT 06066 Site 4 of 4 in cluster A	ARY	CT US
UST: Facility State: Facility Id: Latitude: Longitude: Contact: Owner Name: Owner Address: Owner City/State/Zip: Owner Phone:	CT 146-11348 41.868520 -72.449356 Rockville Public Library 52 UNION ST VERNON, CT 060663127 (860) 875-5892	
	TOLLAND (County), CT Site 2 of 8 in cluster B US MINES: Mine ID: SIC code(s): Entity name: Company: Status: Status date: Operation Class: Number of shops: Number of plants: Latitude: Longitude: ROCKVILLE PUBLIC LIBR: 52 ELM ST VERNON, CT 06066 Site 4 of 4 in cluster A UST: Facility State: Facility Id: Latitude: Longitude: Contact: Owner Name: Owner Address: Owner City/State/Zip:	Site 2 of 8 in cluster B US MINES: Mine ID: 0600500 SIC code(s): 144200 000000 000000 000000 000000 Entity name: NIEMANN PIT AND PLANT Company: NIEMANN SAND & GRAVEL INC Status: 4 Status date: 19790905 Operation Class: non-Coal Mining Number of shops: 0 Number of plants: 0 Latitude: 00 00 00 Longitude: 000 00 00 ROCKVILLE PUBLIC LIBRARY 52 ELM ST VERNON, CT 06066 Site 4 of 4 in cluster A UST: Facility State: CT Facility Id: 146-11348 Latitude: 41.868520 Longitude: -72.449356 Contact: Owner Name: Rockville Public Library Owner Address: 52 UNION ST Owner City/State/Zip: VERNON, CT 060663127

1009220824

US MINES 1011136415 N/A

> TUST U003160222 N/A

Database(s)

EDR ID Number **EPA ID Number**

ROCKVILLE PUBLIC LIBRARY (Continued)

Owner Phone Ext: Not reported Affiliation Type: Owner Contact Name: Not reported Contact Title: Not reported Contact EMail: Not reported Owner Name: 52 UNION ST Owner Address: Owner City/State/Zip: Owner Phone: Not reported Owner Phone Ext: Not reported Registrant Affiliation Type: Not reported Contact Name: Contact Title: Not reported Contact EMail: Not reported Tank ID: A1 Compartment ID: а Tank Status: Tank Material: Secondary Material: Not reported Capacity: 3000 Substance: Date Installed: 10/01/1966 Date Last Used: 05/01/1996 **Closure Status:** Pipe Material: **Bare Steel** Pipe Mode Description: Not reported Spill Installed: Not reported Overfill Installed: Not reported Tank Latitude: Not reported Tank Longitude: Not reported A1R1 Tank ID: Compartment ID: а Double Walled

Tank Status: Tank Material: Secondary Material: Capacity: Substance: Date Installed: Date Last Used: **Closure Status:** Pipe Material: Pipe Mode Description: Spill Installed: Overfill Installed: Tank Latitude: Tank Longitude:

Rockville Public Library VERNON, CT 060663127

Permanently Closed

Asphalt Coated or Bare Steel Heating Oil(on-site consumption) Tank was Removed From Ground

Currently In Use Asphalt Coated or Bare Steel 1000 Heating Oil(on-site consumption) 05/01/1996 Not reported Not reported Bare Steel **Double Walled** Not reported Not reported Not reported Not reported

U003160222

Database(s)

EDR ID Number EPA ID Number

C10 East	JAMES WRIGHT PRECISION PRODU	JCTS INC	CT MANIFEST	S113874673 N/A
< 1/8	VERNON, CT 06066			
0.066 mi. 350 ft.	Site 3 of 8 in cluster C			
Relative:	CT MANIFEST:			
Higher	Detail:			
Actual:	Year:	1989		
426 ft.	Manifest Id: EPA ID:	CTC0278827 CT\$000021630		
	TSDF EPA ID:	CTD010168870		
	TSDF Name:	GOLD SHIELD SOLVENTS DIV OF DETREX CHEM	/ICAL IND	
	TSDF Address:	260 CHAPEL RD		
	TSDF City,St,Zip:	SOUTH WINDSOR, CT 06074		
	TSDF Country:	USA		
	TSDF Telephone:	Not reported		
	Transport Date:	10/04/1989		
	Transporter EPA ID:	CTD010168870		
	Transporter Name:	GOLD SHIELD SOLVENTS DIV OF DETREX CHEM	AICAL IND	
	Transporter Address:	Not reported CT		
	Transporter City,St,Zip: Transporter Country:	USA		
	Transporter Phone:	Not reported		
	Trans 2 Date:	Not reported		
	Trans 2 EPA ID:	Not reported		
	Trans 2 Name:	Not reported		
	Trans 2 Address:	Not reported		
	Trans 2 City,St,Zip:	СТ		
	Trans 2 Country:	USA		
	Trans 2 Phone:	Not reported		
	Generator Phone:	2038716170		
	Generator Mailing Addr:	4 PARK ST		
	Generator Mailing City/State/Zip: Generator Mailing Country:	USA		
	Special Handling:	No		
	Discrepancies:	No		
	Date Shipped:	10/04/1989		
	Date Received:	10/04/1989		
	Last modified date:	04/27/2004		
	Last modified by:	IG		
	Comments:	Not reported		
	Waste:			
	Year:	1989		
	Manifest Id:	CTC0278827		
	Waste Occurence:	1		
	UNNA:	2831		
	Hazard Class:	ORM-A		
	US Dot Description: No of Containers:	WASTE, 1,1,1, TRICHLOROETHANE 001		
	Container Type:	DM		
	Quantity:	50		
	Weight/Volume:	G		
	Additional Description:	Not reported		
	Handling Code:	S01		
	Date Record Was Last Modified:	2004-04-27 00:00:00		
	DEO Who Last Modified Record:	IG		

Map ID Direction		MAF	PFINDINGS		
Distance Elevation	Site			Database(s)	EDR ID Number EPA ID Number
	JAMES WRIGHT PRECIS	SION PRODUCTS INC (Co	ntinued)		S113874673
	EPA Waste Code: Recycled Waste?: Date Record Was L	F001 False ast Modified: 2004-04-27 00):00:00		
C11 East < 1/8 0.073 mi. 386 ft.	TRES-BON DRIVE-IN CL 20 E MAIN ST ROCKVILLE, CT Site 4 of 8 in cluster C	EANERS		CT DRYCLEANERS	S107541682 N/A
Relative:	Drycleaners:				
Lower	Town Number: Reg Code:	187 Unregistered Equipment			
Actual: 414 ft.	Reg Number:	1			
41410	Premises Number: Year of Data:	1990			
	Description: Owner Name:	DRY CLEANING: PERCHL TRE-BON DRIVE-IN CLEA			
	Owner Address:	20 E MAIN ST			
	Owner City,St,Zip:	VERNON, CT 6066			
C12 East < 1/8 0.073 mi.	TRES BON DRIVE IN CL 20 EAST MAIN STREET VERNON, CT	EANERS		CT SDADB	S104563539 N/A
386 ft.	Site 5 of 8 in cluster C				
Relative:	Site Discovery and Ass Facility ID:	sessment:	5188		
Lower	Rem Master ID:		5426		
Actual: 414 ft.	PTP Id: WPC Number:		1941 Not reported		
	Postal District:		Not reported		
	Latitude: Longitude:		Not reported Not reported		
	Lat/Long Determine		Not reported		
	Ground Water Quali Surface Water Qual		Not reported Not reported		
	Waste Type:	.,	Not reported		
	Disposal: Sample Data Availa	ble:	Not reported False		
			Not reported		
	Updated By:				
			Not reported		
	Updated By: Update Program: Updated: Date Created:		Not reported Not reported Not reported		
	Updated By: Update Program: Updated: Date Created: Duplicate:		Not reported Not reported		
	Updated By: Update Program: Updated: Date Created:		Not reported Not reported Not reported		
	Updated By: Update Program: Updated: Date Created: Duplicate: SDA Federal: EPA CERCLIS Id: Number EPA RCRIS		Not reported Not reported False Not reported Not reported		
	Updated By: Update Program: Updated: Date Created: Duplicate: SDA Federal: EPA CERCLIS Id:	CLIS:	Not reported Not reported Not reported False Not reported		
	Updated By: Update Program: Updated: Date Created: Duplicate: SDA Federal: EPA CERCLIS Id: Number EPA RCRIS Site on EPA's CERC Site Archived from C Archive Date:	CLIS: CERCLIS:	Not reported Not reported False Not reported Not reported Not reported Not reported Not reported Not reported Not reported		
	Updated By: Update Program: Updated: Date Created: Duplicate: SDA Federal: EPA CERCLIS Id: Number EPA RCRIS Site on EPA's CERC Site Archived from C	CLIS: CERCLIS: Site:	Not reported Not reported False Not reported Not reported Not reported Not reported Not reported		

Database(s)

EDR ID Number EPA ID Number

TRES BON DRIVE IN CLEANERS (Continued)

Federal Facility: Site on EPA's National Priority List: Part of an NPL site: RCRA Generator Status: RCRA Permit Status:	Not reported Not reported Not reported Not reported Not reported
SDA Referral: Referral Id: Source of referral: Date Received: Staff Assigned: Remediation Program: Date dt_assigned: Remediation Complete Approved DEP/Verified by LEP: Outcome:	5364 PTP 4/28/1994 Not reported PTP Not reported 4/28/1994 PTP
SDA Remedial: Remedial ld: PTP ld: Remediation Program: Remediation Program Entered: Staff Assigned: Remediation Program: Date dt_assign: Project Phase: Order issued: Order number: Date order issued: Remedial Investigation Start: Remedial Investigation Start: Remedial Investigation Completed: Remedial Design Start: Remedial Design complet: Remedial Design complet: Remedial Action Start: Remedial Action Start: Remedial Action Completed: Date Oper/ maintenance Started: GW monitoring: Remediation complete Approved DEP/Verified by LEP:	Not reported Not reported
SDA Orders: Order Id: Order Number: Date order issued: Staff Assigned: Type of Order: Order Respondent: Admin Appeal Date: Date of Admin Appeal Ruling: Date of Admin Appeal Ruling: Date of Admin Appeal Ruling: Date of Final Order: Date of Final Order: Date of Court Appeal: Date of Court Ruling: Date of Court Ruling: Date of Court Ruling: Date Order Modified: Date Referred to AG: Judgement: Penalty assessed: Order Complete: In compliance:	Not reported Not reported

S104563539

Map ID		MAP FINDINGS		
Direction Distance Elevation	Site		Database(s)	EDR ID Number EPA ID Number
	TRES BON DRIVE IN CLEANERS (C Comments:	ontinued) Not reported		S104563539
C13 East < 1/8 0.073 mi. 386 ft. Relative: Lower Actual: 414 ft.	ROCKVILLE CLEANERS COURT HO 20 EAST MAIN ST ROCKVILLE, CT 06066 Site 6 of 8 in cluster C CT MANIFEST: Detail: Year: Manifest Id: EPA ID: TSDF EPA ID: TSDF Address: TSDF City,St,Zip: TSDF Country: TSDF Country: TSDF Telephone: Transporter EPA ID: Transporter PA ID: Transporter Address: Transporter City,St,Zip: Transporter City,St,Zip: Transporter Phone: Transporter Phone: Trans 2 Date: Trans 2 Date: Trans 2 Date: Trans 2 Country: Trans 2 Phone: Generator Phone: Generator Phone: Generator Mailing Cuty/State/Zip: Generator Mailing Country: Special Handling: Discrepancies: Date Shipped: Date Received: Last modified date: Last modified modified date: Last modified mod	1986 CTB0038212 CTP000005365 OHD980587364 SAFETY-KLEEN CORP 581 MILLIKEN DR SE HEBRON, OH 43205 USA Not reported 09/15/1986 CTD000845982 SAFETY KLEEN CORP 2-070-01 Not reported CT USA Not reported 09/22/1986 NJD069039626 SAFETY-KLEEN CORP. Not reported CT USA Not reported CT USA Not reported CT USA Not reported CT USA	CT MANIFEST	S109735666 N/A
	Hazard Class: US Dot Description: No of Containers: Container Type: Quantity: Weight/Volume:	ORM-A WASTE PERCHLOROETHYLENE 001 DM 80 P		

Map ID		MAP FINDINGS	
Direction	Ц		
Distance Elevation	Site	Database(s)	EDR ID Number EPA ID Number
	ROCKVILLE CLEANERS COURT		S109735666
			3109733000
	Handling Code: Date Record Was Last Modif DEO Who Last Modified Rec EPA Waste Code: Recycled Waste?: Date Record Was Last Modif	ord: IG F002 False	
C14	ROCKVILLE CLEANERS	RCRA NonGen / NLR	1000272999
East	20 E MAIN ST	FINDS	CTD981212640
< 1/8 0.073 mi.	ROCKVILLE, CT 06066		
386 ft.	Site 7 of 8 in cluster C		
Relative:	RCRA NonGen / NLR:		
Lower	Date form received by agenc Facility name:	y:07/09/1986 ROCKVILLE CLEANERS	
Actual:	Facility address:	20 E MAIN ST	
414 ft.		ROCKVILLE, CT 06066	
	EPA ID:	CTD981212640	
	Mailing address:	E MAIN ST ROCKVILLE, CT 06066	
	Contact:	WILLIE-P MCGEE	
	Contact address:	20 E MAIN ST	
		ROCKVILLE, CT 06066	
	Contact country: Contact telephone:	US (203) 872-6738	
	Contact email:	Not reported	
	EPA Region:	01	
	Land type:	Facility is not located on Indian land. Additional information is not known.	
	Classification:	Non-Generator	
	Description:	Handler: Non-Generators do not presently generate hazardous waste	
	Owner/Operator Summary:		
	Owner/operator name:	WILLIE P MC GEE	
	Owner/operator address:	OWNERSTREET OWNERCITY, CT 99999	
	Owner/operator country:	Not reported	
	Owner/operator telephone:	(203) 555-1212	
	Legal status:	Private	
	Owner/Operator Type:	Owner	
	Owner/Op start date: Owner/Op end date:	Not reported Not reported	
	Handler Activities Summary:		
	U.S. importer of hazardous w		
	Mixed waste (haz. and radioa Recycler of hazardous waste		
	Transporter of hazardous waste		
	Treater, storer or disposer of		
	Underground injection activity		
	On-site burner exemption:	No	
	Furnace exemption: Used oil fuel burner:	No No	
	Used oil processor:	No	
	User oil refiner:	No	
	Used oil fuel marketer to burn		

ap ID rection		MAP FINDINGS		
stance evation	Site		Database(s)	EDR ID Number EPA ID Number
				4000070000
	ROCKVILLE CLEANERS (Contin	,		1000272999
	Used oil Specification market Used oil transfer facility:	ter: No No		
	Used oil transporter:	No		
	. Waste code: . Waste name:	F002 THE FOLLOWING SPENT HALOGENATED SOLV METHYLENE CHLORIDE, TRICHLOROETHYLEN CHLOROBENZENE, 1,1,2-TRICHLORO-1,2,2-TR ORTHO-DICHLOROBENZENE, TRICHLOROFLU TRICHLOROETHANE; ALL SPENT SOLVENT MI	NE, 1,1,1-TRICHLORO IFLUOROETHANE, OROMETHANE, AND XTURES/BLENDS CO	ETHANE, 1,1,2, NTAINING, BEFC
		USE, A TOTAL OF TEN PERCENT OR MORE (B' ABOVE HALOGENATED SOLVENTS OR THOSE F005; AND STILL BOTTOMS FROM THE RECOV SPENT SOLVENT MIXTURES.	SOLVENTS LISTED	N F001, F004, Al
	Violation Status:	No violations found		
	Evaluation Action Summary: Evaluation date: Evaluation: Area of violation: Date achieved compliance: Evaluation lead agency:	03/21/1994 FOCUSED COMPLIANCE INSPECTION Not reported Not reported State		
	FINDS:			
	Registry ID:	110002481467		
	Conservat events and and treat, s program si	nation System is a national information system that supports the Re- ion and Recovery Act (RCRA) program through the to d activities related to facilities that generate, transport store, or dispose of hazardous waste. RCRAInfo allow taff to track the notification, permit, compliance, and action activities required under RCRA.	racking of t,	
5 st /8	ROCKVILLE CLEANERS 20 EAST MAIN ST ROCKVILLE, CT 06066		CT MANIFEST	S109730873 N/A

< 1/8 0.073 mi. 386 ft.	ROCKVILLE, CT 06066 Site 8 of 8 in cluster C	
Relative: Lower	CT MANIFEST: Detail:	
Actual: 414 ft.	Year: Manifest Id: EPA ID: TSDF EPA ID: TSDF Name: TSDF Address: TSDF City,St,Zip: TSDF Country: TSDF Telephone: Transport Date: Transporter EPA ID: Transporter Name:	1986 MAC142791 CTD981212640 OHD980587364 SAFETY-KLEEN CORP 581 MILLIKEN DR SE HEBRON, OH 43205 USA Not reported 12/18/1986 ILD000805911 SAFETY-KLEEN CORP

Database(s)

EDR ID Number EPA ID Number

S109730873

	/
Transporter Address:	Not reported
Transporter City,St,Zip:	СТ
Transporter Country:	USA
Transporter Phone:	Not reported
Trans 2 Date:	Not reported
Trans 2 EPA ID:	Not reported
Trans 2 Name:	Not reported
Trans 2 Address:	Not reported
Trans 2 City, St, Zip:	СТ
Trans 2 Country:	USA
Trans 2 Phone:	Not reported
Generator Phone:	2038726738
Generator Mailing Addr:	20 EAST MAIN ST
Generator Mailing City/State/Zip:	
Generator Mailing Country:	USA
Special Handling:	Yes
Discrepancies:	No
Date Shipped:	12/18/1986
Date Received:	Not reported
Last modified date:	04/27/2004
Last modified by:	IG
Comments:	Not reported
Comments.	Not reported
Waste:	4000
Year:	1986
Manifest Id:	MAC142791
Waste Occurence:	1
UNNA:	1897
Hazard Class:	ORM-A
US Dot Description:	WASTE PERCHLOROETHYLENE
No of Containers:	002
Container Type:	DM
Quantity:	120
Weight/Volume:	Р
Additional Description:	Y
Handling Code:	Not reported
Date Record Was Last Modified:	2004-04-27 00:00:00
DEO Who Last Modified Record:	IG
EPA Waste Code:	F002
Recycled Waste?:	False
Date Record Was Last Modified:	2004-04-27 00:00:00

D16 NE < 1/8 0.083 mi. 440 ft.	ROCKVILLE HIGH SCHOOL 30 PARK ST VERNON, CT 06066 Site 1 of 4 in cluster D	
Relative: Higher Actual: 434 ft.	NY MANIFEST: EPA ID: Country: Location Address 1: Location Address 2: Location City: Location State: Location Zip Code:	CTP000020520 USA 30 PARK ST Not reported VERNON CT 06066

NY MANIFEST 1009220387 N/A

Database(s)

EDR ID Number EPA ID Number

OCKVILLE HIGH SCHOOL	Continued) 10092	22
Location Zip Code 4:	Not reported	
Mailing Info: Name: Contact: Address: City/State/Zip: Country: Phone:	ROCKVILLE HIGH SCHOOL JOSEPH GANGES P.O.B 600 VERNON, CT 06066 USA 860-953-2700	
Manifest:		
Document ID: Manifest Status: Trans1 State ID: Trans2 State ID: Generator Ship Date: Trans1 Recv Date: Trans1 Recv Date: Trans2 Recv Date: TSD Site Recv Date: Part A Recv Date: Part A Recv Date: Generator EPA ID: Trans1 EPA ID: Trans1 EPA ID: Trans2 EPA ID: TSDF ID: Waste Code: Quantity: Units: Number of Containers: Container Type: Handling Method: Specific Gravity: Waste Code: Quantity: Units: Number of Containers: Container Type: Handling Method: Specific Gravity: Year:	NYG0217566 Completed after the designated time period for a TSDF to get a copy to the DEC V29098CT Not reported 09/02/1997 09/02/1997 / / 09/05/1997 09/16/1997 CTP000020520 CTD016424210 Not reported NYD057770109 F005 - UNKNOWN 00257 P - Pounds 001 DM - Metal drums, barrels B Incineration, heat recovery, burning. 100 U051 - CREOSOTE 00090 P - Pounds 001 DM - Metal drums, barrels B Incineration, heat recovery, burning. 100 U051 - CREOSOTE 00090 P - Pounds 001 DM - Metal drums, barrels B Incineration, heat recovery, burning. 100 1997	
Document ID: Manifest Status: Trans1 State ID: Trans2 State ID: Generator Ship Date: Trans1 Recv Date: Trans2 Recv Date: TSD Site Recv Date: Part A Recv Date: Part B Recv Date: Generator EPA ID: Trans1 EPA ID: Trans2 EPA ID: TSDF ID:	NYG0217521 Completed after the designated time period for a TSDF to get a copy to the DEC V29098CT Not reported 09/02/1997 09/02/1997 / / 09/05/1997 09/16/1997 10/03/1997 CTP000020520 CTD016424210 Not reported NYD057770109	

ROCKVILLE HIGH SCHOOL (Continued)

1009220387

Database(s)

EDR ID Number EPA ID Number

Wests Code:	
Waste Code:	D001 - NON-LISTED IGNITABLE WASTES 00055
Quantity: Units:	G - Gallons (liquids only)* (8.3 pounds)
Number of Containers:	001
Container Type:	DM - Metal drums, barrels
Handling Method:	B Incineration, heat recovery, burning.
Specific Gravity:	100
Waste Code:	D001 - NON-LISTED IGNITABLE WASTES
Quantity:	00330
Units:	G - Gallons (liquids only)* (8.3 pounds)
Number of Containers:	006
Container Type:	DM - Metal drums, barrels
Handling Method:	B Incineration, heat recovery, burning.
Specific Gravity:	100
Year:	1997
Document ID:	NYG0217548
Manifest Status:	Completed after the designated time period for a TSDF to get a copy to the DEC
Trans1 State ID:	V29098CT
Trans2 State ID:	Not reported
Generator Ship Date:	09/02/1997
Trans1 Recv Date:	09/02/1997
Trans2 Recv Date:	//
TSD Site Recv Date:	09/05/1997
Part A Recv Date:	09/16/1997
Part B Recv Date:	10/06/1997
Generator EPA ID:	CTP000020520
Trans1 EPA ID:	CTD016424210
Trans2 EPA ID:	Not reported
TSDF ID:	NYD057770109
Waste Code:	D007 - CHROMIUM 5.0 MG/L TCLP
Quantity:	00049
Units:	P - Pounds
Number of Containers:	001
Container Type:	DM - Metal drums, barrels
Handling Method:	B Incineration, heat recovery, burning.
Specific Gravity:	
Waste Code: Quantity:	D002 - NON-LISTED CORROSIVE WASTES 00033
Units:	P - Pounds
Number of Containers:	001
Container Type:	DM - Metal drums, barrels
Handling Method:	T Chemical, physical, or biological treatment.
Specific Gravity:	100
Waste Code:	D001 - NON-LISTED IGNITABLE WASTES
Quantity:	00006
Units:	P - Pounds
Number of Containers:	001
Container Type:	DF - Fiberboard or plastic drums (glass)
Handling Method:	B Incineration, heat recovery, burning.
Specific Gravity:	100
Waste Code:	U122 - FORMALDEHYDE
Quantity:	00149
Units:	P - Pounds
Number of Containers:	001

EDR ID Number Database(s) EPA ID Number

1009220387

ROCKVILLE HIGH SCHOOL (Continued)

Handling Method:	
Specific Gravity:	
Year:	

B Incineration, heat recovery, burning. 100

1997

NYG0217539

V29098CT

Not reported

09/02/1997 09/02/1997

09/16/1997

10/06/1997

CTP000020520

CTD016424210

NYD057770109

DM - Metal drums, barrels

D001 - NON-LISTED IGNITABLE WASTES

D001 - NON-LISTED IGNITABLE WASTES

B Incineration, heat recovery, burning.

Not reported

P - Pounds

00270

002

100

/ / 09/05/1997

Document ID: Manifest Status: Trans1 State ID: Trans2 State ID: Generator Ship Date: Trans1 Recv Date: Trans2 Recv Date: TSD Site Recv Date: Part A Recv Date: Part B Recv Date: Generator EPA ID: Trans1 EPA ID: Trans2 EPA ID: TSDF ID: Waste Code: Quantity: Units: Number of Containers: Container Type: Handling Method: Specific Gravity: Waste Code: Quantity: Units: Number of Containers: Container Type: Handling Method: Specific Gravity: Waste Code: Quantity: Units: Number of Containers: Container Type: Handling Method: Specific Gravity: Waste Code: Quantity: Units: Number of Containers: Container Type: Handling Method: Specific Gravity: Year:

Document ID:

Manifest Status:

Trans1 State ID: Trans2 State ID:

Generator Ship Date:

Trans1 Recv Date:

Trans2 Recv Date:

00020 P - Pounds 001 DM - Metal drums, barrels B Incineration, heat recovery, burning. 100 F003 - UNKNOWN 00255 P - Pounds 001 DM - Metal drums, barrels B Incineration, heat recovery, burning. 100 D001 - NON-LISTED IGNITABLE WASTES 00040 P - Pounds 001 DF - Fiberboard or plastic drums (glass) B Incineration, heat recovery, burning. 100 1997 NYG0217557 Completed after the designated time period for a TSDF to get a copy to the DEC V29098CT Not reported 09/02/1997 09/02/1997

Completed after the designated time period for a TSDF to get a copy to the DEC

¹¹

Database(s)

EDR ID Number **EPA ID Number**

1009220387

ROCKVILLE HIGH SCHOOL (Continued)

TSD Site Recv Date: Part A Recv Date: Part B Recv Date: Generator EPA ID: Trans1 EPA ID: Trans2 EPA ID: TSDF ID: Waste Code: Quantity: Units: Number of Containers: Container Type: Handling Method: Specific Gravity: Waste Code: Quantity: Units: Number of Containers: Container Type: Handling Method: Specific Gravity: Waste Code: Quantity: Units: Number of Containers: Container Type: Handling Method: Specific Gravity: Waste Code: Quantity: Units: Number of Containers: Container Type: Handling Method: Specific Gravity: Year:

09/05/1997 09/16/1997 10/03/1997 CTP000020520 CTD016424210 Not reported NYD057770109 D001 - NON-LISTED IGNITABLE WASTES 00065 P - Pounds 001 DM - Metal drums, barrels B Incineration, heat recovery, burning. 100 D006 - CADMIUM 1.0 MG/L TCLP 80000 P - Pounds 001 DM - Metal drums, barrels R Material recovery of more than 75 percent of the total material. 100 D001 - NON-LISTED IGNITABLE WASTES 00259 P - Pounds 001 DM - Metal drums, barrels B Incineration, heat recovery, burning. 100 D007 - CHROMIUM 5.0 MG/L TCLP 00241 P - Pounds 001 DM - Metal drums, barrels B Incineration, heat recovery, burning. 100 1997

D17 NE < 1/8 0.083 mi.	ROCKVILLE HIGH SCHOOL 30 PARK ST ROCKVILLE, CT 06066		CT MANIFEST	S109748301 N/A
440 ft.	Site 2 of 4 in cluster D			
Relative:	CT MANIFEST:			
Higher	Detail:			
Actual: 434 ft.	Year: Manifest Id: EPA ID: TSDF EPA ID: TSDF Name: TSDF Address: TSDF City,St,Zip: TSDF Country: TSDF Telephone: Transport Date: Transporter EPA ID: Transporter Name:	1997 NYG0217521 CTP000020520 NYD057770109 N E ENVIRONMENTAL SVCS CANAL RD TOWN OF LENOX, NY 13032 USA Not reported 09/02/1997 CTD016424210 TRI-S INC		

01

Database(s)

EDR ID Number EPA ID Number

ROCKVILLE HIGH SCHOOL (Continued)

Transporter Address: Transporter City,St,Zip: Transporter Country: Transporter Phone: Trans 2 Date: Trans 2 Date: Trans 2 EPA ID: Trans 2 Name: Trans 2 Address: Trans 2 City,St,Zip: Trans 2 Country: Trans 2 Phone: Generator Phone: Generator Phone: Generator Mailing Addr: Generator Mailing City/State/Zip: Generator Mailing Country: Special Handling: Discrepancies: Date Shipped: Date Received: Last modified date: Last modified by: Comments:	Not reported CT USA Not reported Not reported Not reported Not reported CT USA Not reported Not reported Not reported 30 PARK ST 06066 USA Not reported Yes 09/02/1997 09/05/1997 04/26/2004 IG Not reported
Waste: Year: Manifest Id: Waste Occurence: UNNA: Hazard Class: US Dot Description: No of Containers: Container Type: Quantity: Weight/Volume: Additional Description: Handling Code: Date Record Was Last Modified: DEO Who Last Modified Record: EPA Waste Code: Recycled Waste?: Date Record Was Last Modified:	IG D001 False

D18 NE < 1/8 0.083 mi. 440 ft.	ADMINISTRATION BUILDING 30 PARK ST VERNON, CT 06066 Site 3 of 4 in cluster D	
Relative: Higher Actual: 434 ft.	UST: Facility State: Facility Id: Latitude: Longitude:	CT 146-3053 41.868589 -72.448153
	Contact: Owner Name: Owner Address:	TOWN OF VERNON 14 PARK PL

CT UST U002173118 N/A

Database(s)

EDR ID Number EPA ID Number

ADMINISTRATION BUILDING (Continued)

Owner Address 2: Owner City/State/Zip: Owner Phone: Owner Phone Ext: Affiliation Type: Contact Name: Contact Title: Contact EMail:

Owner Name: Owner Address: Owner Address 2: Owner City/State/Zip: Owner Phone: Owner Phone Ext: Affiliation Type: Contact Name: Contact Title: Contact EMail:

Owner Name: Owner Address: Owner Address 2: Owner City/State/Zip: Owner Phone: Owner Phone Ext: Affiliation Type: Contact Name: Contact Title: Contact EMail:

Owner Name: Owner Address: Owner Address 2: Owner City/State/Zip: Owner Phone: Owner Phone Ext: Affiliation Type: Contact Name: Contact Title: Contact EMail:

Owner Name: Owner Address: Owner Address 2: Owner City/State/Zip: Owner Phone: Owner Phone Ext: Affiliation Type: Contact Name: Contact Title: Contact EMail:

Owner Name: Owner Address: Owner Address 2: Owner City/State/Zip: TOWN HALL VERNON, CT 060663291 (860) 870-6000 119 Billing Contact WILLIAM PELUSO Not reported WPELUSO@VERNON-CT.GOV

TOWN OF VERNON 30 Park St VERNON PUBLIC SCHOOLS Vernon, CT 060663244 (860) 870-6000 119 Operator WILLIAM PELUSO Not reported WPELUSO@VERNON-CT.GOV

TOWN OF VERNON 30 Park St VERNON PUBLIC SCHOOLS Vernon, CT 060663244 (860) 870-6000 119 Owner WILLIAM PELUSO Not reported WPELUSO@VERNON-CT.GOV

TOWN OF VERNON 30 Park St VERNON PUBLIC SCHOOLS Vernon, CT 060663244 (860) 870-6000 119 Primary Contact WILLIAM PELUSO Not reported WPELUSO@VERNON-CT.GOV

TOWN OF VERNON 30 Park St VERNON PUBLIC SCHOOLS Vernon, CT 060663244 (860) 870-6000 119 Property Owner WILLIAM PELUSO Not reported WPELUSO@VERNON-CT.GOV

TOWN OF VERNON 30 Park St VERNON PUBLIC SCHOOLS Vernon, CT 060663244

U002173118

Database(s)

EDR ID Number EPA ID Number

Owner Phone:	(860) 870-6000
Owner Phone Ext:	119
Affiliation Type:	Registrant
Contact Name:	WILLIAM PELUSO
Contact Title:	Not reported
Contact EMail:	WPELUSO@VERNON-CT.GOV
Affiliation Type: Contact Name: Contact Title:	Registrant WILLIAM PELUSO Not reported

1

а

3000

Permanently Closed Asphalt Coated or Bare Steel

Heating Oil(on-site consumption)

Tank was Removed From Ground

Not reported

01/01/1950

08/01/1988

Bare Steel

Not reported

Not reported

Not reported

Not reported

Not reported

Tank ID: Compartment ID: Tank Status: Tank Material: Secondary Material: Capacity: Substance: Date Installed: Date Last Used: **Closure Status:** Pipe Material: Pipe Mode Description: Spill Installed: Overfill Installed: Tank Latitude: Tank Longitude:

Tank ID: Compartment ID: **Tank Status:** Tank Material: Secondary Material: Capacity: Substance: Date Installed: Date Last Used: **Closure Status:** Pipe Material: Pipe Mode Description: Spill Installed:

Overfill Installed:

Tank Latitude:

Tank Longitude:

1R1 Not reported **Currently In Use** Coated & Cathodically Protected Steel (sti-P3) Single Walled 8000 Heating Oil(on-site consumption) 08/01/1988 Not reported Not reported **Bare Steel** Cathodically Protected, Metallic fittings cathodically protected, Single Walled Not reported Audible Alarm 41.868589 -72.448153

B19 **ROCKVILLE GENERAL HOSPITAL** wsw **31 UNION ST** < 1/8 ROCKVILLE, CT 06066 0.085 mi. 451 ft. Site 3 of 8 in cluster B ENFORCEMENT: Relative: NVAR1438600009 Enforcement Action ID: Lower NOV Enforcement Type Code: Actual: Program Id: Not reported 413 ft. Enforcement Action Date: 01/19/2000 Penalty Amount: Not reported Sep Amt: Not reported Bureau Name: BUREAU OF AIR MANAGEMENT

U002173118

CT ENF	S109754553
CT MANIFEST	N/A

Not reported Not reported

Not reported

Not reported

Not reported Not reported

Not reported

Not reported

Not reported

Not reported

Not reported

Not reported

Not reported

Not reported

Not reported

Not reported

Not reported

Not reported

Not reported

Database(s)

EDR ID Number **EPA ID Number**

ROCKVILLE GENERAL HOSPITAL (Continued)

Program: Status: Date of Discovery: Resolution Date: **Resolution Type:** Staff: **ENF** Action Comment: Number Violations: Civil Penalty: SEP Description: Associated Els: Client Affiliation Type: Affiliation Name: Affiliation Address Line1: Affiliation Address Line2: Affiliation City/State/Zip: Contact Title: Contact Name: Contact EMail:

CT MANIFEST:

Detail:

Year: 2005 Manifest Id: ctf1248919 CTP000028983 EPA ID: TSDF EPA ID: RID040098352 **TSDF** Name: NORTHLAND ENVIRONMENTAL INC. **TSDF** Address: 275 ALLENS AVE TSDF City,St,Zip: PROVIDENCE, RI 02905 TSDF Country: USA **TSDF** Telephone: 4017816340 Transport Date: 11/09/2005 Transporter EPA ID: CTD018811802 ENVIRONMENTAL SERVICES, INC. Transporter Name: Transporter Address: 90 BROOKFIELD STREET Transporter City, St, Zip: SOUTH WINDSOR, CT 06074 Transporter Country: USA (860)528-9500 Transporter Phone: Trans 2 Date: Not reported Trans 2 EPA ID: Not reported Trans 2 Name: Not reported Trans 2 Address: Not reported Trans 2 City, St, Zip: СТ Trans 2 Country: USA Trans 2 Phone: Not reported Generator Phone: (860)872-0501 31 UNION ST Generator Mailing Addr: Generator Mailing City/State/Zip: 06066-Generator Mailing Country: USA Special Handling: Not reported Discrepancies: Not reported Date Shipped: 11/09/2005 Date Received: 11/11/2005 Last modified date: 10/03/2006 Last modified by: JEB Comments: Not reported

Database(s)

EDR ID Number EPA ID Number

ROCKVILLE GENERAL HOSPITAL (Continued)

Waste: 2005 Year: Manifest Id: ctf1248919 Waste Occurence: 1 UNNA: 1950 Hazard Class: 2.1 AEROSOLS, FLAMMABLE US Dot Description: No of Containers: 1 Container Type: DF Quantity: 10 Weight/Volume: Р Additional Description: Not reported Handling Code: Not reported Date Record Was Last Modified: 2006-09-18 00:00:00 DEO Who Last Modified Record: JEB EPA Waste Code: D001 Recycled Waste?: False Date Record Was Last Modified: 2006-09-18 00:00:00 EPA Waste Code: D001 Recycled Waste?: False Date Record Was Last Modified: 2006-09-18 00:00:00 Year: 2005 Manifest Id: ctf1248919 Waste Occurence: 2 UNNA: 1307 Hazard Class: 3 **XYLENES** US Dot Description: No of Containers: 1 Container Type: DF Quantity: 10 Weight/Volume: G Additional Description: Not reported Handling Code: Not reported Date Record Was Last Modified: 2006-09-18 00:00:00 DEO Who Last Modified Record: JEB EPA Waste Code: D001 Recycled Waste?: False Date Record Was Last Modified: 2006-09-18 00:00:00 EPA Waste Code: D001 Recycled Waste?: False Date Record Was Last Modified: 2006-09-18 00:00:00

Detail:

Year:	1996
Manifest Id:	CTF0533768
EPA ID:	CTP000012074
TSDF EPA ID:	Not reported
TSDF Name:	Not reported
TSDF Address:	Not reported
TSDF City,St,Zip:	Not reported
TSDF Country:	USA
TSDF Telephone:	Not reported

Database(s)

EDR ID Number EPA ID Number

B20 WSW < 1/8 0.085 mi.	ROCKVILLE GENERAL HO 31 UNION ST VERNON, CT 06066	SPITAL CT SPILLS S109741181 CT MANIFEST N/A
451 ft.	Site 4 of 8 in cluster B	
Relative: Lower Actual: 413 ft.	SPILLS: Year of Database: Case Number: Who Took Spill: Assigned To:	2002 200208452 922 0
413 II .	Assigned To: Report Date: Report Time: Date Release: Time Responded: Reported By: Phone: Representing: Terminated: Recovd (Total): Total (Water): Facility Status: Continuous Spill: Released Substance: Qty: Emergency Measure: Water Body: Discharger: Telephone: Responsible Party:	0 12/03/2002 09:18:10 12/03/2002 Not reported TOM SHOMPHE 860 8725340 ROCKVILLE GENERAL HOSPITAL YES 5 0 closed False DIESEL FUEL 5 (Gallons) REPORTED MINOR DISCHARGE ONTO PAVEMENT - ENVIRONMENTAL SERVICES RETAINED BY SPERRYCYCLE NA SPERRYCYCLE Not reported NO

Database(s)

EDR ID Number EPA ID Number

OCKVILLE GENERA	L HUSFIIAL (continueu)
RP Address 1:	No	ot reported
RP City,St,Zip:	CI	r
Historic:	False	
Waterbody:	False	
Time Stamp:	2002-12-	-03 09:20:40
Sr Inspector:	Aceto, Jo	ohn
At Inspctor:	**NO RE	SPONSE
User Stamp:	Not repo	rted
Comments:	Not repo	rted
Action:	Removed	
Other Action:	Not reported	
Action:	Contained	
Other Action:	Not reported	
Action:	Contracted	
Other Action:	Not reported	
Agency ID:	DEP	
Other Agency:	Not reported	
DEP Bureau:	•	VASTE MANAGEMENT
DEP Agency:	OIL AND CHE	VICAL SPILL RESPONSE
Cause ID:	Saddle Tank Fa	ailure
Other Cause:	Not reported	
Media ID:	Ground Surface	e
Other Media:	Not reported	
Class ID:	Commercial	
Other Class:	Not reported	
Release Type:	petroleum	
Other Release:	Not reported	
	riotropontou	
CT MANIFEST:		
Detail:		
Year:		1991
Manifest Id:		MAF319578
EPA ID:		CTP000012074
TSDF EPA ID:		MAD980523203
TSDF Name:		CLEAN HARBORS OF NATICK INC
TSDF Address:		10 MERCER RD
TSDF City,St,Zip		NATICK, MA 01760
TSDF Country:		USA
TSDF Telephone		Not reported
Transport Date:	•	03/19/1991
Transporter EPA	חו	MAD980523203
Transporter Nam		CLEAN HARBORS OF NATICK INC
Transporter Addr		Not reported
Transporter City,		CT
Transporter Cour		USA
Transporter Phor		Not reported
Trans 2 Date:	IE.	•
Trans 2 Date. Trans 2 EPA ID:		Not reported
Trans 2 EPA ID: Trans 2 Name:		Not reported
Trans 2 Name: Trans 2 Address:		Not reported
		Not reported CT
Trans 2 City,St,Z	h.	
Trans 2 Country:		USA
Trans 2 Phone:		Not reported
Generator Phone		2038725179
Generator Mailing	5	31 UNION ST
Generator Mailing	J Uity/State/Zip:	00000

Database(s)

EDR ID Number EPA ID Number

ROCKVILLE GENERAL HOSPITAL (Continued)

Generator Mailing Country:	USA
Special Handling:	Yes
Discrepancies:	No
Date Shipped:	03/19/1991
Date Received:	03/19/1991
Last modified date:	04/27/2004
Last modified by:	IG
Last modified by:	IG
Comments:	Not reported

Waste:	
Year:	1001
	1991
Manifest Id:	MAF319578
Waste Occurence:	1
UNNA:	1993
Hazard Class:	FLAMMABLE
US Dot Description:	WASTE FLAMMABLE LIQUID, NOS
No of Containers:	001
Container Type:	DF
Quantity:	5
Weight/Volume:	Р
Additional Description:	Y
Handling Code:	S01
Date Record Was Last Modified:	2004-04-27 00:00:00
DEO Who Last Modified Record:	IG
EPA Waste Code:	D001
Recycled Waste?:	False
Date Record Was Last Modified:	2004-04-27 00:00:00
EPA Waste Code:	D001
Recycled Waste?:	False
Date Record Was Last Modified:	2004-04-27 00:00:00

EPA Waste Code:D009Recycled Waste?:FalseDate Record Was Last Modified:2004-04-27 00:00:00

EPA Waste Code:D005Recycled Waste?:FalseDate Record Was Last Modified:2004-04-27 00:00:00

Year:	1991
Manifest Id:	MAF319578
Waste Occurence:	2
UNNA:	1325
Hazard Class:	FLAMMABLE
US Dot Description:	WASTE FLAMMABLE SOLID, NOS
No of Containers:	001
Container Type:	DF
Quantity:	1
Weight/Volume:	Р
Additional Description:	Y
Handling Code:	S01
Date Record Was Last Modified:	2004-04-27 00:00:00
DEO Who Last Modified Record:	IG
EPA Waste Code:	D001
Recycled Waste?:	False
Date Record Was Last Modified:	2004-04-27 00:00:00

Database(s)

EDR ID Number EPA ID Number

ROCKVILLE GENERAL HOSPITAL (Continued)

NAILEE GENERAL HOOI HAE (oonandedy
EPA Waste Code:	D001
Recycled Waste?:	False
Date Record Was Last Modified:	2004-04-27 00:00:00
EPA Waste Code:	D009
Recycled Waste?:	False
Date Record Was Last Modified:	2004-04-27 00:00:00
EPA Waste Code:	D005
Recycled Waste?:	False
Date Record Was Last Modified:	2004-04-27 00:00:00
Year: Manifest Id: Waste Occurence: UNNA: Hazard Class: US Dot Description: No of Containers: Container Type: Quantity: Weight/Volume: Additional Description: Handling Code: Date Record Was Last Modified: DEO Who Last Modified Record: EPA Waste Code: Recycled Waste?: Date Record Was Last Modified:	IG D001 False
EPA Waste Code:	D001
Recycled Waste?:	False
Date Record Was Last Modified:	2004-04-27 00:00:00
EPA Waste Code:	D009
Recycled Waste?:	False
Date Record Was Last Modified:	2004-04-27 00:00:00
EPA Waste Code:	D005
Recycled Waste?:	False
Date Record Was Last Modified:	2004-04-27 00:00:00
Year:	1991
Manifest Id:	MAF319578
Waste Occurence:	4
UNNA:	9189
Hazard Class:	ORM-E
US Dot Description:	HAZARDOUS WASTE SOLID, NOS
No of Containers:	001
Container Type:	DF
Quantity:	1
Weight/Volume:	P
Additional Description:	Y
Handling Code:	S01
Date Record Was Last Modified:	2004-04-27 00:00:00
DEO Who Last Modified Record:	IG
EPA Waste Code:	D001

Database(s)

EDR ID Number EPA ID Number

ROCKVILLE GENERAL HOSPITAL (Continued)

Recycled Waste?: False Date Record Was Last Modified: 2004-04-27 00:00:00

EPA Waste Code:D001Recycled Waste?:FalseDate Record Was Last Modified:2004-04-27 00:00:00

EPA Waste Code:D009Recycled Waste?:FalseDate Record Was Last Modified:2004-04-27 00:00:00

EPA Waste Code:D005Recycled Waste?:FalseDate Record Was Last Modified:2004-04-27 00:00:00

B21 **ROCKVILLE GENERAL HOSPITAL** wsw **31 UNION ST** < 1/8 ROCKVILLE, CT 06066 0.085 mi. 451 ft. Site 5 of 8 in cluster B CT MANIFEST: Relative: Lower Detail: Year: 2003 Actual: Manifest Id: CTF1146440 413 ft. EPA ID: CTP000026504 TSDF EPA ID: RID040098352 TSDF Name: NORTHLAND ENVIRONMENTAL INC **TSDF** Address: 252 - 275 ALLENS AVE TSDF City,St,Zip: PROVIDENCE, RI 02905 **TSDF** Country: USA TSDF Telephone: Not reported Transport Date: 05/28/2003 Transporter EPA ID: CTD018811802 Transporter Name: ENV SVS MITCHELL ASSOC Transporter Address: 90 BROOKFIELD ST SOUTH WINDSOR, CT 06074 Transporter City,St,Zip: Transporter Country: USA Transporter Phone: Not reported Trans 2 Date: Not reported Trans 2 EPA ID: Not reported Trans 2 Name: Not reported Trans 2 Address: Not reported Trans 2 City, St, Zip: СТ Trans 2 Country: USA Trans 2 Phone: Not reported Generator Phone: Not reported 31 UNION ST Generator Mailing Addr: Generator Mailing City/State/Zip: 06066 Generator Mailing Country: USA Special Handling: Not reported Discrepancies: No Date Shipped: 05/28/2003 Date Received: 05/30/2003 Last modified date: 05/26/2004

IG

Last modified by:

S109741181

CT MANIFEST S109752682 N/A

Database(s)

EDR ID Number EPA ID Number

ROCKVILLE GENERAL HOSPITAL (Continued)

Comments:

Not reported

Detail: Year: 2002 CTF0990005 Manifest Id: EPA ID: CTP000026504 TSDF EPA ID: CTD021816889 TSDF Name: UNITED OIL RECOVERY INC **TSDF** Address: 136 GRACEY AVE TSDF City,St,Zip: MERIDEN, CT 06450 **TSDF** Country: USA TSDF Telephone: Not reported 04/19/2002 Transport Date: Transporter EPA ID: CTD018811802 ENVIRONMENTAL SERV MITCHELL ASSOC Transporter Name: Transporter Address: Not reported Transporter City, St, Zip: СТ Transporter Country: USA Not reported Transporter Phone: Trans 2 Date: Not reported Trans 2 EPA ID: Not reported Trans 2 Name: Not reported Not reported Trans 2 Address: Trans 2 City, St, Zip: СТ Trans 2 Country: USA Trans 2 Phone: Not reported Generator Phone: Not reported 31 UNION ST Generator Mailing Addr: Generator Mailing City/State/Zip: 06066 Generator Mailing Country: USA Special Handling: Not reported Discrepancies: No Date Shipped: 04/19/2002 Date Received: 04/22/2002 04/27/2004 Last modified date: Last modified by: IG Comments: Not reported Waste: 2002 Year: Manifest Id: CTF0990005 Waste Occurence: 1 UNNA: 1993 Hazard Class: 4 COMBUSTIBLE LIQUID N.O.S.(NA) US Dot Description: No of Containers: 001 Container Type: TT Quantity: 674 Weight/Volume: G Additional Description: Not reported Handling Code: Not reported 2004-04-27 00:00:00 Date Record Was Last Modified: DEO Who Last Modified Record: IG EPA Waste Code: D039 Recycled Waste?: False

Distance Elevation	Site		Database(s)	EDR ID Number EPA ID Number
	ROCKVILLE GENERAL HOSP	PITAL (Continued)		S109752682
	Date Record Was Last Modified: 2004-04-27 00:00:00			
B22 WSW < 1/8	ROCKVILLE GENERAL HOSP 31 UNION ST VERNON, CT 06066	PITAL	CT UST	U002173096 N/A
0.085 mi. 451 ft.	Site 6 of 8 in cluster B			
Relative:	UST:			
Lower	Facility State:	СТ		
	Facility Id:	146-3014		
Actual:	Latitude:	41.865775		
413 ft.	Longitude:	-72.451478		
	Contact:			
	Owner Name:	THE ROCKVILLE GENERAL HOSPITAL, INCORPORATE)	
	Owner Address:	31 UNION ST	-	
	Owner City/State/Zip:	ROCKVILLE, CT		
	Owner Phone:	(860) 872-5340		
	Owner Phone Ext:	5340		
	Affiliation Type:	Billing Contact		
	Contact Name:	Elmar Alikhanov		
	Contact Title:	Not reported		
	Contact EMail:	ealikhanov@echn.org		
	Owner Name:	Mike Bolesh		
	Owner Address:	189 Atwater St		
	Owner City/State/Zip:	Plantsville, CT 064791674		
	Owner Phone:	(860) 276-1201		
	Owner Phone Ext:	Not reported		
	Affiliation Type:	Class A Operator		
	Contact Name:	Mike Bolesh		
	Contact Title:	Not reported		
	Contact EMail:	mike.bolesh@aaronenvironmental.com		
	Owner Name:	Joe Paterak		
	Owner Address:	189 Atwater St		
	Owner City/State/Zip:	Plantsville, CT 064791674		
	Owner Phone:	(860) 276-1201		
	Owner Phone Ext:	Not reported		
	Affiliation Type:	Class B Operator		
	Contact Name:	Joe Paterak		
	Contact Title: Contact EMail:	Not reported jpaterak@aaronenvironmental.com		
	Owner Name:	Joe Paterak		
	Owner Address:	189 Atwater St		
	Owner City/State/Zip:			
	Owner City/State/Zip: Owner Phone:	Plantsville, CT 064791674 (860) 276-1201		
	Owner Phone Ext:	(860) 276-1201 Not reported		
	Affiliation Type:	Operator		
	Contact Name:	Operator loe Paterak		

Map ID

Direction Distance

THE ROCKVILLE GENERAL HOSPITAL, INCORPORATED 31 UNION ST

jpaterak@aaronenvironmental.com

. Joe Paterak

Not reported

Contact Name:

Contact Title:

Contact EMail:

Owner Name: Owner Address: EDR ID Number

Database(s)

EDR ID Number EPA ID Number

U002173096

ROCKVILLE GENERAL HOSPITAL (Continued)

Date Last Used:

Closure Status:

Pipe Mode Description:

Pipe Material:

Spill Installed:

Tank Latitude:

Overfill Installed:

Tank Longitude:

09/30/1991

Not reported

Not reported

Not reported

Not reported

Not reported

Not reported

Tank was Removed From Ground

Owner City/State/Zip: ROCKVILLE, CT (860) 872-0501 Owner Phone: Owner Phone Ext: 5241 Affiliation Type: Owner Contact Name: Elmar Alikhanov Contact Title: Not reported Contact EMail: ealikhanov@echn.org Owner Name: Elmar Alikhanov Owner Address: 31 Union St Owner Address 2: 31 Union Street Vernon Rockville, CT Owner City/State/Zip: 18608725226 Owner Phone: Owner Phone Ext: Not reported Affiliation Type: **Primary Contact** Contact Name: Contact Title: Not reported ealikhanov@echn.org Contact EMail: THE ROCKVILLE GENERAL HOSPITAL, INCORPORATED **Owner Name:** Owner Address: 31 UNION ST ROCKVILLE, CT Owner City/State/Zip: **Owner Phone:** (860) 872-0501 Owner Phone Ext: 5241 Affiliation Type: Property Owner Contact Name: Elmar Alikhanov Contact Title: Not reported Contact EMail: ealikhanov@echn.org THE ROCKVILLE GENERAL HOSPITAL, INCORPORATED Owner Name: 31 UNION ST Owner Address: Owner City/State/Zip: ROCKVILLE. CT **Owner Phone:** (860) 872-0501 Owner Phone Ext: 5241 Registrant Affiliation Type: Elmar Alikhanov Contact Name: Contact Title: Not reported Contact EMail: ealikhanov@echn.org Tank ID: A1 Compartment ID: а Tank Status: **Permanently Closed** Tank Material: Asphalt Coated or Bare Steel Not reported Secondary Material: 20000 Capacity: Substance: Gasoline Date Installed: 06/01/1971

Database(s)

EDR ID Number EPA ID Number

ROCKVILLE GENERAL HOSPITAL (Continued)

Tank ID: Compartment ID: Tank Status: Tank Material: Secondary Material: Capacity: Substance: Date Installed: Date Last Used: **Closure Status:** Pipe Material: Pipe Mode Description: Spill Installed: Overfill Installed: Tank Latitude: Tank Longitude:

Tank ID: Compartment ID: Tank Status: Tank Material: Secondary Material: Capacity: Substance: Date Installed: Date Last Used: **Closure Status:** Pipe Material: Pipe Mode Description: Spill Installed: Overfill Installed: Tank Latitude: Tank Longitude:

Tank ID: Compartment ID: **Tank Status:** Tank Material: Secondary Material: Capacity: Substance: Date Installed: Date Last Used: **Closure Status:** Pipe Material: Pipe Mode Description: Spill Installed: Overfill Installed: Tank Latitude: Tank Longitude:

B2 а **Permanently Closed** Asphalt Coated or Bare Steel Not reported 3000 Gasoline 06/01/1971 05/27/2010 Tank was Removed From Ground Not reported Not reported Not reported Not reported Not reported Not reported

D1R1 Not reported **Currently In Use** Coated & Cathodically Protected Steel (sti-P3) **Double Walled** 5000 Diesel 01/01/1992 Not reported Not reported **Bare Steel Double Walled** Spill Bucket Audible Alarm 41.865775 -72.451478

01R1 Not reported **Currently In Use** Coated & Cathodically Protected Steel (sti-P3) **Double Walled** 20000 Heating Oil(on-site consumption) 01/01/1992 Not reported Not reported Bare Steel **Double Walled** Spill Bucket Audible Alarm 41.865775 -72.451478

U002173096

0.085 mi. 451 ft.

Relative: Lower

Actual:

413 ft.

Site 8 of 8 in cluster B CT MANIFEST:

Manifest Id:

1998

CTF0727139

Detail:

Year:

MAP FINDINGS

Database(s)

EDR ID Number EPA ID Number

B23 WSW < 1/8	ROCKVILLE GENERAL HOSPIT. 31 UNION STREET VERNON ROCKVILLE, CT 0606		NY MANIFEST	1009220691 N/A
0.085 mi. 451 ft.	Site 7 of 8 in cluster B			
Relative: Lower Actual: 413 ft.	NY MANIFEST: EPA ID: Country: Location Address 1: Location Address 2: Location City: Location State: Location Zip Code: Location Zip Code 4:	CTP000026504 USA 31 UNION STREET Not reported VERNON ROCKVILLE CT 06066 Not reported		
	Mailing Info: Name: Contact: Address: City/State/Zip: Country: Phone:	ROCKVILLE GENERAL HOSPITAL ROCKVILLE GENERAL HOSPITAL 31 UNION STREET VERNON ROCKVILLE, CT 06066 USA 860-872-5340		
	Manifest:			
	Document ID: Manifest Status: Trans1 State ID: Trans2 State ID: Generator Ship Date: Trans1 Recv Date: Trans2 Recv Date: TSD Site Recv Date: Part A Recv Date: Part B Recv Date: Generator EPA ID: Trans1 EPA ID: Trans2 EPA ID: TSDF ID: Waste Code: Quantity: Units: Number of Containers: Container Type: Handling Method: Specific Gravity: Year:	NYG3363678 Not reported CT12A Not reported 05/21/2003 05/21/2003 Not reported 05/22/2003 Not reported Ot reported CTP000026504 CTD018811802 Not reported NYD049178296 D009 - MERCURY 0.2 MG/L TCLP 00020 P - Pounds 001 DF - Fiberboard or plastic drums (glass) R Material recovery of more than 75 percent of the total 01.00 2003	material.	
B24 WSW < 1/8	ROCKVILLE GENERAL HOSPIT 31 UNION ST ROCKVILLE, CT 06066	AL	CT MANIFEST	S109749479 N/A

Database(s)

EDR ID Number **EPA ID Number**

ROCKVILLE GENERAL HOSPITAL (Continued)

EPA ID: CTP000021878 TSDF EPA ID: MAD000604447 TSDF Name: LAIDLAW ENVIRO SVS (NORTHEAST INC) TSDF Address: 300 CANAL ST TSDF City,St,Zip: LAWRENCE, MA 01845 **TSDF** Country: USA TSDF Telephone: Not reported 10/20/1998 Transport Date: Transporter EPA ID: CTD018811802 Transporter Name: **ENVIRONMENTAL SERVICES - MITCHELL ASSOCIATES** Transporter Address: Not reported Transporter City,St,Zip: СТ Transporter Country: USA Transporter Phone: Not reported Trans 2 Date: 10/23/1998 Trans 2 EPA ID: SCD987574647 Trans 2 Name: LAIDLAW ENVIRONMENTAL SERVICES (TRANSPORTER) Trans 2 Address: Not reported Trans 2 City, St, Zip: СТ USA Trans 2 Country: Trans 2 Phone: Not reported 8608725100 Generator Phone: Generator Mailing Addr: 31 UNION ST Generator Mailing City/State/Zip: 06066 Generator Mailing Country: USA Special Handling: Not reported Discrepancies: No Date Shipped: 10/20/1998 Date Received: 10/23/1998 04/26/2004 Last modified date: Last modified by: IG Comments: Not reported Waste: 1998 Year: Manifest Id: CTF0727139 Waste Occurence: 1 UNNA: 3077 Hazard Class: 9 US Dot Description: ENVIRONMENTALLY HAZ. SUBSTANCES, SOLID No of Containers: 001 Container Type: DF Quantity: 10 Weight/Volume: Ρ Additional Description: Not reported Handling Code: Not reported Date Record Was Last Modified: 2004-04-26 00:00:00 DEO Who Last Modified Record: IG EPA Waste Code: D009 Recycled Waste?: False Date Record Was Last Modified: 2004-04-26 00:00:00

Database(s)

EDR ID Number EPA ID Number

D25 NE < 1/8 0.093 mi.	TALCOTTVILLE SCHOOL MAIN ST VERNON, CT		CT UST	U002173110 N/A
490 ft.	Site 4 of 4 in cluster D			
Relative: Higher Actual: 438 ft.	UST: Facility State: Facility Id: Latitude: Longitude:	CT 146-3039 41.865715 -72.449997		
	Contact: Owner Name: Owner Address: Owner City/State/Zip: Owner Phone Owner Phone Ext: Affiliation Type: Contact Name: Contact Title: Contact EMail: Owner Name: Owner Address: Owner Address: Owner City/State/Zip: Owner Phone Owner Phone Ext: Affiliation Type: Contact Name: Contact Title: Contact Title: Contact Title: Contact Title: Contact EMail: Tank ID: Compartment ID: Tank Status: Tank Material: Secondary Material: Capacity: Substance: Date Installed: Date Last Used: Closure Status: Pipe Material:	VERNON BOARD OF EDUCATION 30 PARK ST VERNON, CT 060663244 (203) 872-7361 Not reported Owner Not reported Not reported VERNON BOARD OF EDUCATION 30 PARK ST VERNON, CT 060663244 Not reported Not reported		
	Pipe Mode Description: Spill Installed: Overfill Installed: Tank Latitude: Tank Longitude:	Not reported Not reported Not reported Not reported Not reported		

Database(s)

EDR ID Number EPA ID Number

			07.11.1.VEF07	.
E26 SSW	VERNON TOWN OF 55 WEST MAIN ST		CT MANIFEST	S109749946 N/A
1/8-1/4	ROCKVILLE, CT 06066			IN/A
0.130 mi.				
684 ft.	Site 1 of 2 in cluster E			
Relative:	CT MANIFEST:			
Lower	Detail:			
Actual:	Year:	1999		
358 ft.	Manifest Id:	CTF0546450		
000 11.	EPA ID:	CTP000022388		
	TSDF EPA ID:	CTD021816889		
	TSDF Name:	UNITED OIL RECOVERY DBA ADV LIQ REC		
	TSDF Address:	136 GRACEY AVE		
	TSDF City,St,Zip:	MERIDEN, CT 06451		
	TSDF Country:	USA		
	TSDF Telephone:	Not reported		
	Transport Date:	03/23/1999 CTD016424240		
	Transporter EPA ID: Transporter Name:	CTD016424210 TRI-S INC		
	Transporter Address:	Not reported		
	Transporter City,St,Zip:	CT		
	Transporter Country:	USA		
	Transporter Phone:	Not reported		
	Trans 2 Date:	Not reported		
	Trans 2 EPA ID:	Not reported		
	Trans 2 Name:	Not reported		
	Trans 2 Address:	Not reported		
	Trans 2 City,St,Zip:	СТ		
	Trans 2 Country:	USA		
	Trans 2 Phone:	Not reported		
	Generator Phone:	8608755072		
	Generator Mailing Addr:	55 WEST MAIN ST		
	Generator Mailing City/State/Zip: Generator Mailing Country:	USA		
	Special Handling:	Not reported		
	Discrepancies:	No		
	Date Shipped:	03/23/1999		
	Date Received:	03/23/1999		
	Last modified date:	04/26/2004		
	Last modified by:	IG		
	Comments:	Not reported		
	Waste:	4000		
	Year:	1999		
	Manifest Id: Waste Occurence:	CTF0546450		
	UNNA:	1 1993		
	Hazard Class:	3		
	US Dot Description:	FLAMMABLE LIQUID N.O.S.		
	No of Containers:	001		
	Container Type:	TT		
	Quantity:	140		
	Weight/Volume:	G		
	Additional Description:	Not reported		
	Handling Code:	Not reported		
	Date Record Was Last Modified:			
	DEO Who Last Modified Record:	IG		

Map ID Direction		MAP FINDINGS	
Distance Elevation	Site	Database(s)	EDR ID Number EPA ID Number
	VERNON TOWN OF (Contin		S109749946
	EPA Waste Code: Recycled Waste?:	D001 False Iodified: 2004-04-26 00:00:00	
27 ESE 1/8-1/4 0.142 mi. 748 ft.	114 BROOKLYN ST VERNON ROCKVILLE, CT (EDR US Hist Cleaners	1014977651 N/A
Relative: Lower	EDR Historical Cleaners: Name:	SERVICEMASTER ADVANCED CLEANING	
Actual: 403 ft.	Year: Address:	1999 114 BROOKLYN ST	
	Name: Year:	SERVICEMASTER ADVANCED CLEANING 2000	
	Address:	114 BROOKLYN ST	
E28 SSW 1/8-1/4 0.146 mi. 773 ft.	VERNON WEST REALTY 70-74 WEST MAIN ST VERNON, CT 06066 Site 2 of 2 in cluster E	CT MANIFEST	S109746441 N/A
Relative: Lower	CT MANIFEST: Detail:		
Actual: 357 ft.	Year: Manifest Id: EPA ID: TSDF EPA ID: TSDF Address: TSDF Address: TSDF City,St,Zip: TSDF Country: TSDF Telephone: Transport Date: Transporter EPA ID: Transporter Name: Transporter Address: Transporter Address: Transporter Country: Transporter Country: Transporter Phone: Trans 2 Date: Trans 2 Date: Trans 2 Date: Trans 2 PA ID: Trans 2 Name: Trans 2 Country: Trans 2 Country: Trans 2 Country: Trans 2 Country: Trans 2 Phone: Generator Phone: Generator Mailing Addr: Generator Mailing Coun Special Handling:		

Database(s)

EDR ID Number EPA ID Number

VERNON WEST REALTY (Continued)

Discrepancies:	Not reported
Date Shipped:	09/07/1995
Date Received:	09/07/1995
Last modified date:	04/26/2004
Last modified by:	IG
Comments:	Not reported

Waste

V	aste:	
	Year:	1995
	Manifest Id:	CTF0342747
	Waste Occurence:	1
	UNNA:	1203
	Hazard Class:	3
	US Dot Description:	WASTE GASOLINE MIXTURE
	No of Containers:	001
	Container Type:	TT
	Quantity:	966
	Weight/Volume:	G
	Additional Description:	Not reported
	Handling Code:	Not reported
	Date Record Was Last Modified:	2004-04-26 00:00:00
	DEO Who Last Modified Record:	IG
	EPA Waste Code:	D001
	Recycled Waste?:	False
	Date Record Was Last Modified:	2004-04-26 00:00:00

29GRACE BIBLE BAPTIST CHURCHNNW85 PROSPECT ST.1/8-1/4VERNON, CT 06066

LUST:

1/8-1/4		
0.167 mi.		
882 ft.		

882 ft. Relative: Higher

Higher	LUST Id: 9197	
U	UST Facility Id:	Not reported
Actual:	LUST Case Id:	37223
443 ft.	Lust Status:	Lust Completed
	Processing Status:	Not reported
	EPA Reportable:	False
	Motor Fuel:	False
	Diesel:	False
	Gasoline:	False
	Other:	False
	Other Release:	Not reported
	No Release:	False
	Leak:	False
	Tank:	False
	Piping:	False
	Overfill:	False
	Removal:	False
	Incident Date:	03/03/1999
	Entry Date:	Not reported
	Site Case Id:	9901407
	UST Site Id:	Not reported
	Cost Recovery Spill Case #:	Not reported
	Old SITS Number:	Not reported

CT LUST S105443364 CT SPILLS N/A CT CPCS

Database(s)

EDR ID Number EPA ID Number

GRACE BIBLE BAPTIST CHURCH (Continued)

Case Log Id: Monthly Report Id: 0 UST Owner Id: LUST Owner Id: UST Event Id: 9378 Contact Info: Contact EMail: Site Contact City, St, Zip: 2nd Contact: 2nd Contact EMail: 2nd Contact Address: 2nd Contact City, St, Zip: 2nd Contact Address 2: 2nd Contact City 2: 2nd Contact Phone Number: 2nd Contact Fax Number: 2nd Contact Type: Facility City Num: 146 Site Contact: Site Contact Address: Site Contact Add 2: Site Contact City 2: Site Contact Phone: Site Contact Fax: Site Contact Type: Department Contact 1: **Department Contact 2: Referral Source:** Offsite Source: False Date Referred: Emergency: False Private Heating Fuel: False **Commercial Heating Fuel:** True Commercial HF < 2100 Gal.: True Commercial HF > 2100 Gal .: False Commercial HF - Size Unk: False No LUST Site: False Cost Recvry Prgm Candidate: False OCSRD Complete: True Follow Up Flag: False Alternate Water Supply: False False Relocation: Responsible Party: False Responsible EMail: **Resp Party Name:** Resp Party Address: Resp Party City, St, Zip: Resp Party Town Number: Resp Party Phone: Resp Party Fax: **Resp Party Name 2:** Resp Party Address 2: Resp Party Phone 2: Investigator Id: 35 Follow Update: Area Lextent: Annual Precipitation:

Not reported Not reported Not reported Not reported Not reported UNKNOWN Not reported Not reported Not reported UNKNOWN Not reported UNKNOWN Not reported Not reported

Database(s)

EDR ID Number EPA ID Number

CE BIBLE BAI 1151 CHORCH	(continueu)
Affected Population:	Not reported
Population Setting:	Not reported
Ground Water Direction:	Not reported
Ground Water Gradient:	Not reported
Hydro Basin:	•
	Not reported
Drastic:	Not reported
Geo Setting:	Not reported
Ground Water Classification:	Not reported
Receptor:	Not reported
Ground Water Flow Direction:	Not reported
Ground Water Depth:	Not reported
Areas Of Concern:	Not reported
Free Product Inches:	Not reported
Fund Date:	Not reported
Fund Planned:	No
Fund Obligated:	No
Fund Outlayed:	No
Fund Judgment:	No
Fund Recovered:	No
Cellar Borings:	False
Install Micro Wells:	False
Ground Water Sample:	False
Soil Sample:	False
Soil Gas:	False
Site Inspect:	False
Soil Excavate:	False
Geo Probe:	False
Survey:	False
Potable Well Sample:	False
Sample MWS:	False
Ground Water Gauging:	False
Soil Venting:	False
Active:	False
NOV Action:	None
NOV Issued:	Not reported
NOV Due:	Not reported
NOV Received:	Not reported
NOV Received. NOV Closed:	
	Not reported
NOV Disc Date:	Not reported
NOV Issued Date:	Not reported
NOV Compliance Sched:	Not reported
NOV Admin Order:	Not reported
NOV Referred To Ag:	Not reported
Stop All NOV Actions:	False
Release Invest Rpt:	False
DEP App Letter 1:	False
Correct Action Plan:	False
DEP App Letter 2:	False
Rem Sys Install:	False
Rem Sys Install Date:	Not reported
Closure Date:	Not reported
Rem Sys Monitoring Rpt:	False
Qrtly Gwater Mon Rpts:	False
Closure Req Rpt:	False
DEP Closure Letter:	False
Referred To:	Not reported
No Wells:	Not reported

GRACE BIBLE BAPTIST CHURCH (Continued)

DEP Bureau:

DEP Agency:

Not reported

Not reported

MAP FINDINGS

Database(s)

EDR ID Number EPA ID Number

Lph Wells: Not reported User Stamp: Not reported Date Stamp: Not reported Correspondence: Not reported **Environmental Impact:** Not reported FollowUp: Not reported GW Comments: Not reported Location Desc: Not reported NOV Comments: Not reported Release Desc: Not reported 1000, Heating Oil, PRIVATE, 1000 lust pulled , minor contamination , **Running Comments:** 20 tons removed Work Performed: Not reported SPILLS: Year of Database: 1999 9901407 Case Number: Who Took Spill: 933 Assigned To: 0 03/03/1999 Report Date: Report Time: 15:00:10 Date Release: 03/03/1999 Time Responded: Not reported Reported By: david upton 860 6463348 Phone: Representing: tank works Terminated: YES Recovd (Total): 0 Total (Water): 0 Closed Facility Status: Continuous Spill: False **Released Substance:** #2 FUEL OIL Qty: 0 (Gallons) **Emergency Measure:** 1000 lust pulled , minor contamination , 20 tons removed Water Body: Not reported Discharger: grace bible baptist church Telephone: 860 8723831 Responsible Party: YES RP Address 1: 85 prospect st RP City,St,Zip: **VERNON, CT 06066** Historic: False Waterbody: False Time Stamp: 1999-03-11 12:42:09 Santacroce, Jim Sr Inspector: At Inspctor: **NO RESPONSE User Stamp: Not reported Comments: Not reported Action: **Test Wells** Other Action: Not reported Action: **Removed Tank** Other Action: Not reported Action: Soil Removed Not reported Other Action: Local Fire Marshal Agency ID: Other Agency: Not reported

Database(s)

EDR ID Number **EPA ID Number**

Inground Tank Failure

Cause ID:

S105443364

	Other Cause:	Not reported	
	Media ID:	Ground Surf	face
	Other Media:	Not reported	
	Media ID:	Other	
	Other Media:	tank grave	
	Class ID:	Private	
	Other Class:	Not reported	
	Release Type:	petroleum	
	Other Release:	Not reported	1
(CPCS:		
	Site Type:		LUST
	Lust Status code:		4
	Lust Status:		Lust Completed (DEP's significant hazard definition)
	PTP Form:		Not reported
	Program:		Not reported
	Comments:		1000, Heating Oil, Private, 1000 Lust Pulled , Minor Contamination ,
			20 Tons Removed
	Site Type Definition	on:	Leaking Underground Storage Tanks Completed

LAVIGNES MOTORS INC F30 RCRA NonGen / NLR 1000252772 WNW 50 WARD ST FINDS CTD055513642 ROCKVILLE, CT 06066 1/8-1/4 0.183 mi. 968 ft. Site 1 of 3 in cluster F RCRA NonGen / NLR: Relative: Date form received by agency: 06/24/2005 Lower Facility name: LAVIGNES MOTORS INC Actual: Facility address: 50 WARD ST 377 ft. ROCKVILLE, CT 06066 EPA ID: CTD055513642 Mailing address: WARD ST ROCKVILLE, CT 06066 Contact: NANCY ROYCE Contact address: 50 WARD ST ROCKVILLE, CT 06066 Contact country: US Contact telephone: (860) 872-7379 Contact email: Not reported EPA Region: 01 Classification: Non-Generator Description: Handler: Non-Generators do not presently generate hazardous waste Owner/Operator Summary: Owner/operator name: **GERARD L LAVIGNE** Owner/operator address: 538 OLD POST RD TOLLAND, CT 06084 Owner/operator country: Not reported Owner/operator telephone: (860) 871-0568 Legal status: Private Owner/Operator Type: Owner Owner/Op start date: Not reported Owner/Op end date:

Not reported

Database(s)

EDR ID Number EPA ID Number

Handler Activities St U.S. importer of h Mixed waste (haz Recycler of hazar Transporter of ha Treater, storer or Underground inje On-site burner ex Furnace exemption Used oil fuel burn Used oil fuel burn Used oil processo User oil refiner: Used oil fuel marl Used oil fuel marl Used oil fuel marl Used oil fuel marl Used oil transfer Used oil transfer	azardous wa azardous waste: zardous waste: zardous wast disposer of H action activity: comption: br: br: br: keter to burned ation marketer facility:	tive): e: IW: er:	No No No No No No No No No No No No No N
. Waste code: . Waste name:		D001 IGNIT	ABLE WASTE
Historical Generator Date form receive Site name: Classification: . Waste code: . Waste name: Violation Status:		LAVIO Small D001 IGNIT	/1987 GNES MOTORS INC Quantity Generator TABLE WASTE
FINDS:			
Registry ID: Environmental Int	RCRAInfo is	ation S a nat	03016110 System ional information syste Recovery Act (RCRA)
			es related to facilities

RCRAInfo is a national information system that supports the Resource Conservation and Recovery Act (RCRA) program through the tracking of events and activities related to facilities that generate, transport, and treat, store, or dispose of hazardous waste. RCRAInfo allows RCRA program staff to track the notification, permit, compliance, and corrective action activities required under RCRA.

F31 WNW 1/8-1/4 0.183 mi. 968 ft.	LAVIGNES MOTORS INC DBA JERRYS TRANSMISSION CT MANIFEST 50 WARD ST ROCKVILLE, CT 06066 Site 2 of 3 in cluster F		
Relative:	CT MANIFEST:		
Lower	Detail:		
Actual: 377 ft.	Year: Manifest Id: EPA ID: TSDF EPA ID: TSDF Name: TSDF Address:	1993 CTF0318470 CTD055513642 CTD000845982 SAFETY KLEEN CORP 2 070 01 24 BRIXTON ST	

S109727555 N/A

Database(s)

EDR ID Number EPA ID Number

LAVIGNES MOTORS INC DBA JERRYS TRANSMISSION (Continued)		
TSDF City,St,Zip:	WEST HARTFORD, CT 06107	
TSDF Country:	USA	
TSDF Telephone:	Not reported	
Transport Date:	02/25/1993	
Transporter EPA ID:	ILD051060408	
Transporter Name:	SAFETY KLEEN CORP (TRANSP)	
Transporter Address:	Not reported	
Transporter City, St, Zip:	СТ	
Transporter Country:	USA	
Transporter Phone:	Not reported	
Trans 2 Date:	Not reported	
Trans 2 EPA ID:	Not reported	
Trans 2 Name:	Not reported	
Trans 2 Address:	Not reported	
Trans 2 City, St, Zip:	СТ	
Trans 2 Country:	USA	
Trans 2 Phone:	Not reported	
Generator Phone:	2038727379	
Generator Mailing Addr:	50 WARD ST	
Generator Mailing City/State/Zip:	06066	
Generator Mailing Country:	USA	
Special Handling:	Yes	
Discrepancies:	Yes	
Date Shipped:	02/25/1993	
Date Received:	02/25/1993	
Last modified date:	04/27/2004	
Last modified by:	IG	
Comments:	Not reported	
Waste:		
Year:	1993	
Manifest Id:	CTF0318470	
Waste Occurence:	1	
UNNA:	1993	
Hazard Class:	COMBUSTIBL	
US Dot Description:	WASTE PETROLEUM NAPHTHA LIQUID, NOS	
No of Containers:	001	
Container Type:	DM	
Quantity:	6	
Weight/Volume:	G	
Additional Description:	Y	
Handling Code:	S02	
Date Record Was Last Modified:	2004-04-27 00:00:00	
DEO Who Last Modified Record:	IG	
EPA Waste Code:	D001	
Recycled Waste?:	True	
Date Record Was Last Modified:	2004-04-27 00:00:00	
Datailt		
Detail: Year:	1992	
i our.		

Jelan.	
Year:	1992
Manifest Id:	CTF0140365
EPA ID:	CTD055513642
TSDF EPA ID:	CTD000845982
TSDF Name:	SAFETY KLEEN CORP 2-070-01
TSDF Address:	24 BRIXTON ST

Database(s)

EDR ID Number EPA ID Number

LAVIGNES MOTORS INC DBA JERRYS TRANSMISSION (Continued) TSDF City,St,Zip: WEST HARTFORD, CT 06107 **TSDF** Country: USA TSDF Telephone: Not reported Transport Date: 12/29/1992 Transporter EPA ID: ILD051060408 Transporter Name: SAFETY KLEEN CORP (TRANSP) Transporter Address: Not reported Transporter City,St,Zip: СТ Transporter Country: USA Transporter Phone: Not reported Trans 2 Date: Not reported Trans 2 EPA ID: Not reported Trans 2 Name: Not reported Trans 2 Address: Not reported Trans 2 City, St, Zip: СТ Trans 2 Country: USA Trans 2 Phone: Not reported Generator Phone: 2038727379 Generator Mailing Addr: 50 WARD ST Generator Mailing City/State/Zip: 06066 Generator Mailing Country: USA Special Handling: Yes Discrepancies: No Date Shipped: 12/29/1992 Date Received: 12/29/1992 04/27/2004 Last modified date: Last modified by: IG Comments: Not reported Waste: 1992 Year: Manifest Id: CTF0140365 Waste Occurence: 1 UNNA: 1993 Hazard Class: COMBUSTIBL US Dot Description: WASTE COMBUSTIBLE LIQUID No of Containers: 001 Container Type: DM Quantity: 86 Weight/Volume: Р Additional Description: Y Handling Code: S02

S109727555

Detail:	
Year:	1991
Manifest Id:	MAF607170
EPA ID:	CTD055513642
TSDF EPA ID:	CTD000845982
TSDF Name:	SAFETY KLEEN CORP 2-070-01
TSDF Address:	24 BRIXTON ST

2004-04-27 00:00:00

D0018

False

Date Record Was Last Modified: 2004-04-27 00:00:00

Date Record Was Last Modified:

EPA Waste Code:

Recycled Waste?:

DEO Who Last Modified Record: IG

Map ID Direction Distance Elevation Site MAP FINDINGS

Database(s)

EDR ID Number EPA ID Number

LAVIGNES MOTORS INC DBA JERRYS TRANSMISSION (Continued)				
TSDF City,St,Zip: TSDF Country: TSDF Telephone: Transport Date: Transporter EPA ID: Transporter Name: Transporter Address: Transporter City,St,Zip: Transporter Country: Transporter Phone: Trans 2 Date: Trans 2 Date: Trans 2 Date: Trans 2 Name: Trans 2 Name: Trans 2 Address: Trans 2 Country: Trans 2 Country: Trans 2 Country: Trans 2 Phone: Generator Phone: Generator Mailing Addr: Generator Mailing Country: Special Handling: Discrepancies: Date Shipped: Date Received: Last modified date: Last modified by: Comments:	WEST HARTFORD, CT 06107 USA Not reported 10/01/1991 ILD051060408 SAFETY-KLEEN CORP (TRANSPORTER ONLY) Not reported CT USA Not reported Not reported Not reported Not reported Not reported CT USA Not reported 2038727379 50 WARD ST 06066 USA Yes No 10/01/1991 10/01/1991 04/27/2004 IG Not reported			
Waste: Year: Manifest Id: Waste Occurence: UNNA: Hazard Class: US Dot Description: No of Containers: Container Type: Quantity: Weight/Volume: Additional Description: Handling Code: Date Record Was Last Modified: DEO Who Last Modified Record: EPA Waste Code: Recycled Waste?: Date Record Was Last Modified:	IG D001 True			

Database(s)

EDR ID Number EPA ID Number

F32 WNW 1/8-1/4 0.183 mi.	50 WARD ST VERNON ROCKVILLE, CT	06066	EDR US Hist Auto Stat	1015521765 N/A
968 ft.	Site 3 of 3 in cluster F			
Relative:	EDR Historical Auto Stati	ons:		
Lower	Name:	JERRYS TRANSMISSION SERVICE		
	Year:	1999		
Actual: 377 ft.	Address:	50 WARD ST		
	Name:	JERRYS TRANSMISSION SERVICE		
	Year:	2000		
	Address:	50 WARD ST		
	Name:	JERRYS TRANSMISSION SERVICE		
	Year:	2002		
	Address:	50 WARD ST		
	Name:	LAVIGNE MOTORS INC		
	Year:	2003		
	Address:	50 WARD ST		
	Name:	LAVIGNE MOTORS INC		
	Year:	2005		
	Address:	50 WARD ST		
	Name:	LAVIGNE MOTORS INC		
	Year:	2006		
	Address:	50 WARD ST		
	Name:	JERRYS TRANSMISSION		
	Year:	2007		
	Address:	50 WARD ST		
	Name:	JERRYS TRANSMISSION		
	Year:	2008		
	Address:	50 WARD ST		

G33 West 1/8-1/4 0.215 mi. 1136 ft.	ROCKVILLE XTRA MART 81 UNION ST. VERNON-ROCKVILLE, CT 06066 Site 1 of 5 in cluster G		CT LUST CT ENF CT MANIFEST	S109738086 N/A
Relative:	LUST:			
Lower	LUST Id:	3775		
	UST Facility Id:	3021		
Actual:	LUST Case Id:	31801		
354 ft.	Lust Status:	Cleanup Initiated		
	Processing Status:	Not reported		
	EPA Reportable:	True		
	Motor Fuel:	False		
	Diesel:	False		
	Gasoline:	False		
	Other:	False		
	Other Release:	Not reported		
	No Release:	False		
	Leak:	False		
	Tank:	False		

Database(s)

EDR ID Number EPA ID Number

Piping: False Overfill: False Removal: False Incident Date: 08/04/1989 Entry Date: Not reported Site Case Id: Not reported UST Site Id: 130 Cost Recovery Spill Case #: Not reported Old SITS Number: Not reported Case Log Id: Not reported Monthly Report Id: 0 3818 UST Owner Id: LUST Owner Id: Not reported UST Event Id: 3858 Contact Info: Not reported Contact EMail: Not reported UNKNOWN Site Contact City, St, Zip: 2nd Contact: Not reported 2nd Contact EMail: Not reported 2nd Contact Address: Not reported 2nd Contact City,St,Zip: UNKNOWN Not reported 2nd Contact Address 2: Not reported 2nd Contact City 2: 2nd Contact Phone Number: Not reported 2nd Contact Fax Number: Not reported 2nd Contact Type: Not reported Facility City Num: 146 Site Contact: Not reported Site Contact Address: Not reported Site Contact Add 2: Not reported Site Contact City 2: Not reported Site Contact Phone: Not reported Site Contact Fax: Not reported Site Contact Type: Not reported Department Contact 1: Not reported **Department Contact 2:** Not reported Referral Source: Not reported Offsite Source: False Date Referred: Not reported Emergency: False Private Heating Fuel: False Commercial Heating Fuel: False Commercial HF < 2100 Gal .: False Commercial HF > 2100 Gal .: False Commercial HF - Size Unk: False No LUST Site: False Cost Recvry Prgm Candidate: False OCSRD Complete: False Follow Up Flag: False Alternate Water Supply: False Relocation: False Responsible Party: False Responsible EMail: malabiso@warreneq.com **Resp Party Name:** Drake Petroleum Company, Inc. 221 Quinebaug Road **Resp Party Address:** Resp Party City, St, Zip: North Grosvenor Dale, CT 06255 Resp Party Town Number: 141

Database(s)

EDR ID Number EPA ID Number

ROCKVILLE XTRA MART (Continued)

Resp Party Phone: 4017819900 4014617160 **Resp Party Fax:** Resp Party Name 2: Michele Alabiso (Manager of ESA) Resp Party Address 2: Not reported Resp Party Phone 2: 4015956615 Investigator Id: 35 Follow Update: Not reported Area Lextent: Not reported Annual Precipitation: Not reported Affected Population: Not reported Population Setting: Not reported Ground Water Direction: Not reported Not reported Ground Water Gradient: Hydro Basin: Not reported Drastic: Not reported Geo Setting: Not reported Ground Water Classification: GB Receptor: Not reported Ground Water Flow Direction: Not reported Ground Water Depth: Not reported Areas Of Concern: Not reported Free Product Inches: Not reported Fund Date: Not reported Fund Planned: No Fund Obligated: No Fund Outlayed: No Fund Judgment: No Fund Recovered: No Cellar Borings: False Install Micro Wells: False Ground Water Sample: False Soil Sample: False Soil Gas: False Site Inspect: False Soil Excavate: False Geo Probe: False Survey: False Potable Well Sample: False Sample MWS: False Ground Water Gauging: False Soil Venting: False Active: False NOV Action: None Not reported NOV Issued: NOV Due: Not reported NOV Received: Not reported NOV Closed: Not reported NOV Disc Date: Not reported NOV Issued Date: Not reported Not reported NOV Compliance Sched: NOV Admin Order: Not reported NOV Referred To Ag: Not reported Stop All NOV Actions: False Release Invest Rpt: False DEP App Letter 1: False Correct Action Plan: False DEP App Letter 2: False

False

Not reported

Database(s)

EDR ID Number EPA ID Number

S109738086

ROCKVILLE XTRA MART (Continued)

Rem Sys Install:

Rem Sys Install Date:

Rem Sys Install Date:	Not reported
Closure Date:	Not reported
Rem Sys Monitoring Rpt:	False
Qrtly Gwater Mon Rpts:	False
Closure Reg Rpt:	False
DEP Closure Letter:	False
Referred To:	Not reported
No Wells:	Not reported
Lph Wells:	Not reported
•	•
User Stamp:	allison forrest/ForrestA
Date Stamp:	08/08/2013
Correspondence:	Not reported
Environmental Impact:	Not reported
FollowUp:	Not reported
GW Comments:	Not reported
Location Desc:	Not reported
NOV Comments:	Not reported
Release Desc:	Not reported
Running Comments:	Spills Files, UST Enforcement Files, and Cleanup Fund FilesOpen LUST
C C	Cases:F146-03021 is linked to 130
Work Performed:	Not reported
	·
ENFORCEMENT:	
Enforcement Action ID:	NVAR1738214100
Enforcement Type Code:	Notice Of Violation
Program Id:	Not reported
Enforcement Action Date:	06/30/2014
Penalty Amount:	\$0.00
Sep Amt:	Not reported
Bureau Name:	Air Management
Program:	Air Enforcement
Status:	Active
Date of Discovery:	06/27/2014
Resolution Date:	Not reported
Resolution Type:	Not reported
Staff:	Stephenson Lakisha
ENF Action Comment:	1
	Late Stage I testing.
Number Violations:	Not reported
Civil Penalty:	Not reported
SEP Description:	Not reported
Associated Els:	Not reported
Client Affiliation Type:	Respondent
Affiliation Name:	NAINA, LLC
Affiliation Address Line1:	81 UNION ST
Affiliation Address Line2:	Not reported
Affiliation City/State/Zip:	VERNON ROCKVILLE, CT 06066 3130
Contact Title:	Not reported
Contact Name:	Not reported
Contact EMail:	Not reported
	•

CT MANIFEST:

Detail:	
Year:	
Manifest Id:	
EPA ID:	

1988 CTC0135541 CTP000008562

TC4453324.2s Page 65

Database(s)

EDR ID Number EPA ID Number

ROCKVILLE XTRA MART (Continued)

TSDF EPA ID: CTD021816889 UNITED INDUSTRIAL SERVICES INC TSDF Name: **TSDF** Address: 136 GRACEY AVE TSDF City,St,Zip: MERIDEN, CT 06450 **TSDF** Country: USA **TSDF** Telephone: Not reported 11/30/1988 Transport Date: CTD004533063 Transporter EPA ID: Transporter Name: KESSLER INSTALLATION CORP Transporter Address: Not reported Transporter City, St, Zip: СТ USA Transporter Country: Transporter Phone: Not reported Trans 2 Date: Not reported Not reported Trans 2 EPA ID: Trans 2 Name: Not reported Trans 2 Address: Not reported Trans 2 City, St, Zip: СТ Trans 2 Country: USA Not reported Trans 2 Phone: Generator Phone: 2038759360 81 UNION ST Generator Mailing Addr: Generator Mailing City/State/Zip: 06066 Generator Mailing Country: USA Special Handling: No Discrepancies: No Date Shipped: 11/30/1988 Date Received: 11/30/1988 04/27/2004 Last modified date: Last modified by: IG Not reported Comments: Waste: 1988 Year: Manifest Id: CTC0135541 Waste Occurence: 1 UNNA: 1993 FLAMMABLE Hazard Class: WASTE LIQ NOS WATER/GAS US Dot Description: No of Containers: 001 DM Container Type: Quantity: 40 Weight/Volume: G Additional Description: Υ Handling Code: S02 Date Record Was Last Modified: 2004-04-27 00:00:00 DEO Who Last Modified Record: IG EPA Waste Code: D001 Recycled Waste?: False Date Record Was Last Modified: 2004-04-27 00:00:00

Database(s)

EDR ID Number EPA ID Number

G34 West 1/8-1/4 0.215 mi.	NAINA, LLC 81 UNION ST VERNON, CT 06066		CT UST	U002173100 N/A
1136 ft.	Site 2 of 5 in cluster G			
Relative: Lower Actual: 354 ft.	UST: Facility State: Facility Id: Latitude: Longitude:	CT 146-3021 41.867122 -72.453730		
	Contact: Owner Name: Owner Address: Owner City/State/Zip: Owner Phone Contact Phone Ext: Affiliation Type: Contact Name: Contact Title: Contact EMail: Owner Name: Owner Address: Owner City/State/Zip: Owner Phone Ext: Affiliation Type: Contact Name: Contact Title: Contact EMail: Owner Name: Owner Address: Owner City/State/Zip: Owner Phone Ext: Affiliation Type: Contact Name: Owner Phone Ext: Affiliation Type: Contact Name: Contact Title: Contact Title: Contact EMail: Owner Phone Ext: Affiliation Type: Contact EMail: Owner Name: Owner Address: Owner City/State/Zip: Owner Address: Owner City/State/Zip: Owner Phone Ext: Affiliation Type: Contact EMail: Tank ID: Contact Title: Contact Title: Contact Title: Contact Title: Contact Title: Contact Title: Contact Title: Contact Title: Contact Title: Contact EMail:	MICHELE ALABISCO Not reported Not reported Not reported Operator Not reported Not reported Not reported ALI MALIK 81 UNION ST VERNON, CT 060663130 860-872-0001 Not reported Operator Not reported Not reported Not reported Not reported Not reported Not reported Owner JOHN HODGKINS Not reported Not Pol Not		

Map ID Direction Distance Elevation Site

MAP FINDINGS

Database(s)

EDR ID Number EPA ID Number

NAINA, LLC (Continued)

Date Last Used:

Substance: Gasoline 10/01/1972 Date Installed: Date Last Used: Not reported Closure Status: Tank was Removed From Ground Pipe Material: **Bare Steel** Pipe Mode Description: Not reported Spill Installed: Not reported Not reported Overfill Installed: Tank Latitude: Not reported Tank Longitude: Not reported A1R1 Tank ID: Compartment ID: а Tank Status: **Currently In Use** Tank Material: Coated & Cathodically Protected Steel (sti-P3) Secondary Material: Not reported 6000 Capacity: Substance: Gasoline 08/01/1989 Date Installed: Date Last Used: Not reported **Closure Status:** Not reported Pipe Material: **Rigid Fiberglass Reinforced Plastic** Pipe Mode Description: Not reported Spill Installed: Spill Bucket Ball Float Device Overfill Installed: Tank Latitude: 41.867068 Tank Longitude: -72.453645 Tank ID: A2 Compartment ID: а **Tank Status: Permanently Closed** Tank Material: Asphalt Coated or Bare Steel Secondary Material: Not reported Capacity: 4000 Substance: Gasoline Date Installed: 10/01/1972 Date Last Used: Not reported Tank was Removed From Ground **Closure Status:** Pipe Material: Bare Steel Pipe Mode Description: Not reported Spill Installed: Not reported Overfill Installed: Not reported Not reported Tank Latitude: Tank Longitude: Not reported Tank ID: В3 Compartment ID: а Tank Status: **Permanently Closed** Tank Material: Asphalt Coated or Bare Steel Secondary Material: Not reported Capacity: 4000 Substance: Gasoline Date Installed: 01/01/1970

Not reported

U002173100

Database(s)

EDR ID Number EPA ID Number

U002173100

NAINA, LLC (Continued) **Closure Status:** Tank was Removed From Ground Pipe Material: Bare Steel Pipe Mode Description: Not reported Spill Installed: Not reported Overfill Installed: Not reported Tank Latitude: Not reported Not reported Tank Longitude: Tank ID: **B3R1** Compartment ID: а Tank Status: **Currently In Use** Coated & Cathodically Protected Steel (sti-P3) Tank Material: Secondary Material: Not reported Capacity: 6000 Substance: Gasoline Date Installed: 08/01/1989 Date Last Used: Not reported **Closure Status:** Not reported **Rigid Fiberglass Reinforced Plastic** Pipe Material: Pipe Mode Description: Not reported Spill Installed: Spill Bucket Overfill Installed: **Ball Float Device** Tank Latitude: 41.867068 Tank Longitude: -72.453645 Tank ID: Β4 Compartment ID: а Tank Status: **Permanently Closed** Tank Material: Asphalt Coated or Bare Steel Secondary Material: Not reported Capacity: 2000 Substance: Gasoline Date Installed: 01/01/1970 Date Last Used: Not reported **Closure Status:** Tank was Removed From Ground Pipe Material: **Bare Steel** Pipe Mode Description: Not reported Spill Installed: Not reported Not reported Overfill Installed: Tank Latitude: Not reported Tank Longitude: Not reported Tank ID: B5 Compartment ID: а Tank Status: **Currently In Use** Tank Material: Coated & Cathodically Protected Steel (sti-P3) Secondary Material: Not reported Capacity: 6000 Substance: Gasoline 08/01/1989 Date Installed: Date Last Used: Not reported **Closure Status:** Not reported **Rigid Fiberglass Reinforced Plastic** Pipe Material: Pipe Mode Description: Not reported

Map ID Direction Distance Elevation Site

MAP FINDINGS

Database(s)

EDR ID Number EPA ID Number

	NAINA, LLC (Continued)					11002472400
		uea)				U002173100
	Spill Installed:		Spill Bucket			
	Overfill Installed: Tank Latitude:		Ball Float Device 41.867068			
	Tank Longitude:		-72.453645			
	. a 20g. au					
G35 West 1/8-1/4 0.215 mi.	XTRA MART 81 UNION ST. VERNON-ROCKVILLE	E, CT			CT SPILLS CT CPCS CT ENF	S105458045 N/A
1136 ft.	Site 3 of 5 in cluster 0	G				
Relative:	SPILLS:					
Lower	Year of Database	e: 20	03			
	Case Number:	20	0304567			
Actual:	Who Took Spill:	93				
354 ft.	Assigned To:	91				
	Report Date:		/19/2003			
	Report Time:		:32:12			
	Date Release:		/19/2003 t reported			
	Time Responded Reported By:		t reported ny paterizz			
	Phone:		0 8839710 - 860 8703652)		
	Representing:		mon fd	-		
	Terminated:	YE				
	Recovd (Total):	0				
	Total (Water):	0				
	Facility Status:	-	bsed			
	Continuous Spill:		False			
	Released Substa	ance:	ANANDONED DRUM	S		
	Qty:		0 (Gallons)			
	Emergency Meas	sure:	investigated			
	Water Body: Discharger:		none unknown			
	Telephone:		Not reported			
	Responsible Part	tv-	NO			
	RP Address 1:	.y.	Not reported			
	RP City,St,Zip:		CT			
	Historic:	Fa	lse			
	Waterbody:	Fa				
	Time Stamp:		03-07-25 07:16:12			
	Sr Inspector:		offord, Ron			
	At Inspctor:		avola, Rosanne			
	User Stamp:		t reported			
	Comments: Action:	Other	t reported			
	Other Action:	investiga	ted			
	Action:	Investiga				
	Other Action:	Not repo				
	Agency ID:	•	e Marshal			
	Other Agency:	Not repo	rted			
	DEP Bureau:	Not repo				
	DEP Agency:	Not repo				
	Cause ID:	Containe				
	Other Cause:	Not repo				
	Cause ID:	Dumping				
	Other Cause:	Not repo				

Seepage Not reported

Cause ID: Other Cause:

Database(s)

EDR ID Number EPA ID Number

S105458045

XTRA MART (Continued)

Contact Name: Contact EMail:

Media ID:

Ground Surface

	Other Media: Class ID: Other Class: Release Type: Other Release:	Not reporte Commercia Not reporte hazardous Not reporte	d al od waste
	CPCS:		
	Site Type:		LUST
	Lust Status code:		3
	Lust Status:		Cleanup Initiated
	PTP Form:		Not reported
	Program:		Not reported
	Comments:		Ust Cleanup Fund Id: 130A 8/4/89 Spill Report Mentions A 4k Lust That Was Old And Had A Small Pinhole Caused By Rust. The Site Status Is Unknown.A Ust Notification Form Received On 11/3/86 Has 2-4k Leaded Gasoline, And 4k, 2k Unleaded Gasoline Us
	Site Type Definition	on:	Leaking Underground Storage Tanks Rem. Started
I	ENFORCEMENT:		
	Enforcement Acti		COAR170003003
	Enforcement Type	e Code:	CO
	Program Id:	5.4	Not reported
	Enforcement Action	on Date:	12/23/2002
	Penalty Amount:		900 Not see a to d
	Sep Amt: Bureau Name:		Not reported BUREAU OF AIR MANAGEMENT
	Program: Status:		Not reported Not reported
	Date of Discovery	<i>.</i> -	Not reported
	Resolution Date:		Not reported
	Resolution Type:		Not reported
	Staff:		Not reported
	ENF Action Comr	ment:	Not reported
	Number Violation	s:	Not reported
	Civil Penalty:		Not reported
	SEP Description:		Not reported
	Associated Els:		Not reported
	Client Affiliation T	ype:	Not reported
	Affiliation Name:		Not reported
	Affiliation Address		Not reported
	Affiliation Address		Not reported
	Affiliation City/Sta	ite/Zip:	Not reported
	Contact Title:		Not reported
	Contact Name:		Not reported
	Contact EMail		Not reported

Not reported

Map ID Direction Distance Elevation Site MAP FINDINGS

Database(s)

EDR ID Number EPA ID Number

G36 West	EXTRA MART 81 UNION ST		CT MANIFEST	S109739063 N/A
1/8-1/4 0.215 mi.	VERNON, CT 06066			N/A
1136 ft.	Site 4 of 5 in cluster G			
Relative: Lower	CT MANIFEST:			
	Detail: Year:	1989		
Actual: 354 ft.		1989 CTC0271180 CTP000009774 CTD021816889 UNITED OIL RECOVERY INC 136 GRACEY AVE MERIDEN, CT 06450 USA Not reported 08/01/1989 CTD021816889 UNITED OIL RECOVERY INC Not reported CT USA Not reported Not reported		
	Generator Mailing Addr: Generator Mailing City/State/Zip: Generator Mailing Country:	81 UNION ST		
	Special Handling: Discrepancies: Date Shipped: Date Received: Last modified date: Last modified by: Comments:	No No 08/01/1989 08/01/1989 04/27/2004 IG Not reported		
	Waste: Year: Manifest Id: Waste Occurence: UNNA: Hazard Class: US Dot Description: No of Containers: Container Type: Quantity: Weight/Volume: Additional Description: Handling Code: Date Record Was Last Modified: DEO Who Last Modified Record:			

Database(s)

EDR ID Number EPA ID Number

	EXTRA MART (Continued)			S109739063
	EPA Waste Code: Recycled Waste?: Date Record Was Last Modified:	D001 False 2004-04-27 00:00:00		
G37 West 1/8-1/4 0.215 mi.	EXTRA MART (X-TRA?) 81 UNION ST ROCKVILLE, CT 06066		CT MANIFEST	S109737070 N/A
1136 ft.	Site 5 of 5 in cluster G			
Relative: Lower	CT MANIFEST:			
Actual: 354 ft.	Detail: Year: Manifest Id: EPA ID: TSDF EPA ID: TSDF Address: TSDF Address: TSDF City,St,Zip: TSDF Country: TSDF Telephone: Transport Date: Transporter EPA ID: Transporter Name: Transporter Address: Transporter City,St,Zip: Transporter Country: Transporter Phone: Trans 2 Date: Trans 2 Date: Trans 2 PA ID: Trans 2 Address: Trans 2 Address: Trans 2 City,St,Zip: Trans 2 City,St,Zip: Trans 2 Country: Trans 2 Phone: Generator Phone: Generator Phone: Generator Mailing Addr: Generator Mailing Country: Special Handling: Discrepancies: Date Shipped: Date Received: Last modified date: Last modified by: Comments:	1992 CTF0101134 CTP000013692 CTD021816889 UNITED IND SERV DBA ADV LIQ RECY 136 GRACEY AVE MERIDEN, CT 06450 USA Not reported 06/03/1992 CTD021816889 UNITED INDUSTRIAL SERV DBA ADV LIQ RECY Not reported CT USA Not reported Not reported Not reported Not reported Not reported Not reported CT USA Not reported Not reported Sa Not reported USA Not reported 2039741400 81 UNION ST 06066 USA Yes No 06/03/1992 06/03/1992 06/03/1992 06/03/1992		
	Waste: Year: Manifest Id: Waste Occurence: UNNA: Hazard Class: US Dot Description: No of Containers: Container Type:	1992 CTF0101134 1 1993 FLAMMABLE WASTE FLAMMABLE LIQUID, NOS 001 TT		

Database(s)

EDR ID Number **EPA ID Number**

EXTRA MART (X-TRA?) (Continued)

Quantity:	35
Weight/Volume:	G
Additional Description:	Υ
Handling Code:	S02
Date Record Was Last Modified:	2004-04-27 00:00:00
DEO Who Last Modified Record:	IG
EPA Waste Code:	D001
Recycled Waste?:	False
Date Record Was Last Modified:	2004-04-27 00:00:00

Detail:

1988 Year: CTC0108172 Manifest Id: EPA ID: CTP000007203 TSDF EPA ID: CTD021816889 TSDF Name: UNITED WASTE OIL CO INC **TSDF** Address: 136 GRACEY AVE TSDF City,St,Zip: MERIDEN, CT 06450 TSDF Country: USA **TSDF** Telephone: Not reported Transport Date: 03/16/1988 Transporter EPA ID: CTD021816889 Transporter Name: UNITED WASTE OIL CO INC Transporter Address: Not reported Transporter City, St, Zip: СТ Transporter Country: USA Transporter Phone: Not reported Trans 2 Date: Not reported Trans 2 EPA ID: Not reported Trans 2 Name: Not reported Trans 2 Address: Not reported Trans 2 City, St, Zip: СТ Trans 2 Country: USA Trans 2 Phone: Not reported 2038759360 Generator Phone: Generator Mailing Addr: 81 UNION ST Generator Mailing City/State/Zip: 06066 Generator Mailing Country: USA Special Handling: Yes Discrepancies: No Date Shipped: 03/16/1988 Date Received: 03/16/1988 Last modified date: 04/27/2004 Last modified by: IG Comments: Not reported Waste: 1988 Year: CTC0108172 Manifest Id: Waste Occurence: 1 UNNA: 1993 Hazard Class: FLAMMABLE US Dot Description: WASTE FLAMMABLE LIQUID NOS No of Containers: 001 Container Type: ΤT

Database(s)

EDR ID Number EPA ID Number

S109737070

EXTRA MART (X-TRA?) (Continued)

Quantity:	75
Weight/Volume:	G
Additional Description:	Υ
Handling Code:	S02
Date Record Was Last Modified:	2004-04-27 00:00:00
DEO Who Last Modified Record:	IG
EPA Waste Code:	D001
Recycled Waste?:	False
Date Record Was Last Modified:	2004-04-27 00:00:00

38 SSW 1/8-1/4 0.221 mi. 1168 ft.	FALLS MILL CORPORATION 16 VERNON AVE VERNON, CT 06066		CT UST	U002025723 N/A
Relative: Lower Actual: 342 ft.	UST: Facility State: Facility Id: Latitude: Longitude:	CT 146-9496 41.864337 -72.451183		
	Contact: Owner Name: Owner Address: Owner City/State/Zip: Owner Phone: Owner Phone Ext: Affiliation Type: Contact Name: Contact Title: Contact Title: Contact EMail: Owner Name: Owner Address: Owner City/State/Zip: Owner Phone: Owner Phone Ext: Affiliation Type: Contact Name: Contact Name: Contact Title: Contact Title: Contact Title: Contact Title: Contact Title: Contact Title: Contact Title: Contact EMail: Tank ID: Tank ID: Tank Status: Tank Material: Secondary Material: Capacity: Substance: Date Installed: Date Last Used: Closure Status: Pipe Material: Pipe Mode Description: Spill Installed:	FALLS MILL CORPORATION 237 HOPMEADOW ST WEATOGUE, CT 060899763 (203) 651-9337 Not reported Owner Not reported Not reported Not reported FALLS MILL CORPORATION 237 HOPMEADOW ST WEATOGUE, CT 060899763 Not reported Not reported Registrant Not reported Not reported Not reported Not reported Not reported Not reported Not reported Not reported Z0000 Heating Oil(on-site consumption) 01/01/1950 03/01/1988 Tank was Removed From Ground Not reported Not reported		

Database(s)

EDR ID Number EPA ID Number

FALLS MILL CORPORATION (Continued)

Overfill Installed: Tank Latitude: Tank Longitude:

Tank ID: Compartment ID: Tank Status: Tank Material: Secondary Material: Capacity: Substance: Date Installed: Date Last Used: **Closure Status:** Pipe Material: Pipe Mode Description: Spill Installed: Overfill Installed: Tank Latitude: Tank Longitude:

Tank ID: Compartment ID: Tank Status: Tank Material: Secondary Material: Capacity: Substance: Date Installed: Date Last Used: **Closure Status:** Pipe Material: Pipe Mode Description: Spill Installed: Overfill Installed: Tank Latitude: Tank Longitude:

Tank ID: Compartment ID: Tank Status: Tank Material: Secondary Material: Capacity: Substance: Date Installed: Date Last Used: **Closure Status:** Pipe Material: Pipe Mode Description: Spill Installed: Overfill Installed: Tank Latitude: Tank Longitude:

Not reported Not reported Not reported

> B2 а **Permanently Closed** Asphalt Coated or Bare Steel Not reported 1000 Heating Oil(on-site consumption) 01/01/1950 03/01/1988 Tank was Removed From Ground Not reported Not reported Not reported Not reported Not reported Not reported

C3 a

Permanently Closed

Asphalt Coated or Bare Steel Not reported 550 Gasoline 01/01/1950 03/01/1988 **Tank was Removed From Ground** Not reported Not reported

D4 a

Permanently Closed Asphalt Coated or Bare Steel

Not reported 550 Gasoline 01/01/1950 03/01/1988 **Tank was Removed From Ground** Not reported Not reported

U002025723

Map ID Direction		MAF	PFINDINGS		
Distance Elevation	Site			Database(s)	EDR ID Number EPA ID Number
				_	
	FALLS MILL CORPORATION (Continued)			U002025723
	Tank ID:	E5			
	Compartment ID:	a			
	Tank Status: Tank Material:	Permanently Clo Asphalt Coated o			
	Secondary Material:	Not reported			
	Capacity:	1000			
	Substance:	Heating Oil(on-sit	te consumption)		
	Date Installed: Date Last Used:	01/01/1950 03/01/1988			
	Closure Status:		ved From Ground		
	Pipe Material:	Not reported			
	Pipe Mode Description:	Not reported			
	Spill Installed: Overfill Installed:	Not reported Not reported			
	Tank Latitude:	Not reported			
	Tank Longitude:	Not reported			
H39 East 1/8-1/4 0.231 mi.	ANO-COIL CORPORATION 60 EAST MAIN STREET VERNON, CT 06066			CT SDADB CT CPCS	U002025880 N/A
1221 ft.	Site 1 of 7 in cluster H				
Relative:	Site Discovery and Assessmer	t:			
Higher	Facility ID:		5173		
Actual:	Rem Master ID: PTP Id:		5411 1938		
436 ft.	WPC Number:		Not reported		
	Postal District:		Not reported		
	Latitude:		Not reported		
	Longitude: Lat/Long Determined By:		Not reported Not reported		
	Ground Water Quality Class	ification:	Not reported		
	Surface Water Quality Class		Not reported		
	Waste Type:		Not reported		
	Disposal: Sample Data Available:		Not reported False		
	Updated By:		Not reported		
	Update Program:		Not reported		
	Updated:		Not reported		
	Date Created: Duplicate:		Not reported False		
	SDA Federal:				
	EPA CERCLIS Id:		Not reported		
	Number EPA RCRIS Id:		Not reported		
	Site on EPA's CERCLIS: Site Archived from CERCLIS	2.	Not reported Not reported		
	Archive Date:	<i>.</i>	Not reported		
	EPA's Removal at Site:		Not reported		
	Deferred to another EPA Pro	•	Not reported		
	EPA Env Priority Initiative S Federal Facility:	te:	Not reported Not reported		
	Site on EPA's National Prior	ity List:	Not reported		
	Part of an NPL site:	,	Not reported		
	RCRA Generator Status:		Not reported		
	RCRA Permit Status:		Not reported		

Database(s)

EDR ID Number EPA ID Number

ANO-COIL CORPORATION (Continued)

SDA Referral: Referral Id: Source of referral: Date Received: Staff Assigned: Remediation Program:	5348 PTP 1/13/1986 CZECZOTKA, J. PTP
Date dt_assigned: Remediation Complete Approved DEP/Verified by LEP: Outcome:	Not reported 1/13/1986 PTP
SDA Remedial: Remedial Id: PTP Id: Remediation Program: Remediation Program Entered: Staff Assigned: Remediation Program: Date dt_assign: Project Phase: Order issued: Order number: Date order issued: Remedial Investigation Start: Remedial Investigation Start: Remedial Investigation Completed: Remedial Design Start: Remedial Design complet: Remedial Action Start: Remedial Action Completed: Date Oper/ maintenance Started:	Not reported Not reported
GW monitoring: Remediation complete Approved DEP/Verified by LEP:	Not reported Not reported
SDA Orders: Order Id: Order Number: Date order issued: Staff Assigned: Type of Order: Order Respondent: Admin Appeal Date: Date of Admin Appeal Ruling: Date of Admin Appeal Ruling: Date of Admin Appeal Ruling: Date of Final Order: Date of Final Order: Date of Court Appeal: Date of Court Ruling: Date of Court Ruling: Date of Court Ruling: Date Order Modified: Date Referred to AG: Judgement: Date of AGR judgement: Penalty assessed: Order Complete: In compliance: Comments:	Not reported Not reported

U002025880

Projects

Site Type:

Map ID Direction		MAP FINDINGS		
Distance Elevation	Site		Database(s)	EDR ID Number EPA ID Number
	ANO-COIL CORPORATION (Co	ntinued)		U002025880
	Lust Status code: Lust Status: PTP Form: Program: Comments: Site Type Definition:	Not reported Not reported III Property Transfer Program Projects Property Transfer Form III		
H40 East 1/8-1/4 0.231 mi. 1221 ft.	ANO COIL 60 EAST MAIN STREET VERNON, CT Site 2 of 7 in cluster H		CT LWDS	S108301491 N/A
Relative: Higher	LWDS: Leachate and Wastewater N			
Actual: 436 ft.	Status of the Discharge Acti Leachate and Waste Flow: Alias: Alias2:	vity: Active Surface Not reported Not reported		
H41 East 1/8-1/4 0.231 mi. 1221 ft.	ANOCOIL CORPORATION 60 E MAIN ST VERNON ROCKVILLE, CT 0606 Site 3 of 7 in cluster H	6	CT UST	U004140732 N/A
Relative: Higher Actual: 436 ft.	UST: Facility State: Facility Id: Latitude: Longitude:	CT 146-9846 41.867699 -72.444846		
	Contact: Owner Name: Owner Address: Owner City/State/Zip: Owner Phone Ext: Affiliation Type: Contact Name: Contact Title: Contact EMail: Owner Name: Owner Address: Owner City/State/Zip: Owner Phone:	HOWARD A. FROMSON 60 E MAIN ST VERNON, CT 060663245 (203) 871-1200 Not reported Owner Not reported Not reported Not reported HOWARD A. FROMSON 60 E MAIN ST VERNON, CT 060663245 Not reported		
	Owner Phone Ext: Affiliation Type: Contact Name: Contact Title: Contact EMail: Tank ID: Compartment ID: Tank Status:	Not reported Registrant Not reported Not reported Not reported T01 a Permanently Closed		

Database(s)

EDR ID Number **EPA ID Number**

ANOCOIL CORPORATION (Continued)

Tank Material:

Capacity:

Substance:

Date Installed:

Date Last Used:

Closure Status:

Pipe Material:

Spill Installed:

Tank Latitude:

Overfill Installed:

Tank Longitude:

Secondary Material:

Asphalt Coated or Bare Steel Not reported 25000 Heating Oil(on-site consumption) 01/01/1950 10/01/1989 Tank was Removed From Ground Bare Steel Pipe Mode Description: Not reported Not reported Not reported Not reported Not reported

Tank ID: Compartment ID: Tank Status: Tank Material: Secondary Material: Capacity: Substance: Date Installed: Date Last Used: **Closure Status:** Pipe Material: Pipe Mode Description: Spill Installed: Overfill Installed: Tank Latitude: Tank Longitude:

T02

а **Permanently Closed** Asphalt Coated or Bare Steel Not reported 25000 Heating Oil(on-site consumption) 01/01/1950 10/01/1989 Tank was Removed From Ground Bare Steel Not reported Not reported Not reported Not reported Not reported

Respondent

H42 MAQ096092 Ε

East 1/8-1/4 0.231 mi.	60 E MAIN ST ROCKVILLE, CT 06066	
1221 ft.	Site 4 of 7 in cluster H	
Relative: Higher	ENFORCEMENT: Enforcement Action ID: Enforcement Type Code:	FNOVWRIN14301 Field Notice of Violation
Actual: 436 ft.	Program Id: Enforcement Action Date: Penalty Amount: Sep Amt:	Not reported 01/09/2014 \$0.00 Not reported
	Bureau Name: Program: Status:	Materials Management & Compliance Assurance Industrial NPDES Enforcement Active
	Date of Discovery: Resolution Date: Resolution Type:	Not reported Not reported Not reported
	Staff: ENF Action Comment: Number Violations:	Langan Rita Not reported
	Civil Penalty: SEP Description: Associated EIs:	Not reported Not reported Not reported Not reported

Client Affiliation Type:

U004140732

S108911989 CT ENF **CT MANIFEST** N/A **CT NPDES**

Map ID Direction Distance Elevation Site

MAP FINDINGS

Database(s)

EDR ID Number EPA ID Number

MAQ096092 (Continued)	
Affiliation Name:	Not reported
Affiliation Address Line1:	Not reported
Affiliation Address Line2:	Not reported
Affiliation City/State/Zip:	Not reported
Contact Title:	Senior Project Manager
Contact Name:	Richard Bombardier
Contact EMail:	Not reported
CT MANIFEST:	
Detail:	
Year:	2011
Manifest Id:	003589368fle
EPA ID:	CTD018800458
TSDF EPA ID:	MAD096287354
TSDF Name:	SAFETY-KLEEN SYSTEMS, INC.
TSDF Address:	224 EAST MAIN STREET W BROOKFIELD, MA 01585
TSDF City,St,Zip: TSDF Country:	USA
TSDF Telephone:	Not reported
Transport Date:	03/18/2011
Transporter EPA ID:	TXR000050930
Transporter Name:	SAFETY-KLEEN SYSTEMS, INC.
Transporter Address:	Not reported
Transporter City,St,Zip:	СТ
Transporter Country:	USA
Transporter Phone:	Not reported
Trans 2 Date:	Not reported
Trans 2 EPA ID:	Not reported
Trans 2 Name: Trans 2 Address:	Not reported Not reported
Trans 2 City,St,Zip:	CT
Trans 2 Country:	USA
Trans 2 Phone:	Not reported
Generator Phone:	8608711200
Generator Mailing Addr:	60 E MAIN ST
Generator Mailing City/State/Zip:	06066
Generator Mailing Country:	USA
Special Handling:	Not reported
Discrepancies:	Not reported
Date Shipped:	03/18/2011
Date Received: Last modified date:	03/18/2011 04/19/2011
Last modified by:	DPW
Comments:	Not reported
Waste:	
Year:	2011
Manifest Id:	003589368fle
Waste Occurence:	1
UNNA:	1993
Hazard Class:	
US Dot Description:	WASTE COMBUSTIBLE LIQUID, N.O.S.
No of Containers:	001
Container Type: Quantity:	DM 8
Weight/Volume:	° G
	-

Database(s)

EDR ID Number EPA ID Number

S108911989

MAQ096092 (Continued)

Additional Description:	Not reported
Handling Code:	Not reported
Date Record Was Last Modified:	2011-04-19 00:00:00
DEO Who Last Modified Record:	DPW
EPA Waste Code:	D039
Recycled Waste?:	False
Date Record Was Last Modified:	2011-04-19 00:00:00

Detail: Yea

Detail:	
Year:	2010
Manifest Id:	003670186fle
EPA ID:	CTD018800458
TSDF EPA ID:	MAD096287354
TSDF Name:	SAFETY-KLEEN SYSTEMS, INC.
TSDF Address:	224 EAST MAIN STREET
TSDF City,St,Zip:	W BROOKFIELD, MA 01585
TSDF Country:	USA
TSDF Telephone:	Not reported
Transport Date:	11/19/2010
Transporter EPA ID:	TXR000050930
Transporter Name:	SAFETY-KLEEN SYSTEMS, INC.
Transporter Address:	Not reported
Transporter City,St,Zip:	СТ
Transporter Country:	USA
Transporter Phone:	Not reported
Trans 2 Date:	Not reported
Trans 2 EPA ID:	Not reported
Trans 2 Name:	Not reported
Trans 2 Address:	Not reported
Trans 2 City, St, Zip:	CT
Trans 2 Country:	USA
Trans 2 Phone:	Not reported
Generator Phone:	8608711200
Generator Mailing Addr:	60 E MAIN ST CALL DAY B/4
Generator Mailing City/State/Zip:	
Generator Mailing Country:	USA
Special Handling:	Not reported
Discrepancies:	Not reported
Date Shipped:	11/19/2010
Date Received:	11/19/2010
Last modified date:	
	01/11/2011
Last modified by: Comments:	DPW Not reported
Comments:	Not reported
Waste:	
Year:	2010
Manifest Id:	003670186fle
Waste Occurence:	1
UNNA:	1993
Hazard Class:	3
US Dot Description:	WASTE COMBUSTIBLE LIQUID, N.O.S.
No of Containers:	001
Container Type:	DM
Quantity:	8
Weight/Volume:	G

Database(s)

EDR ID Number EPA ID Number

MAQ096092 (Continued)

Additional Description:	Not reported
Handling Code:	Not reported
Date Record Was Last Modified:	2011-01-11 00:00:00
DEO Who Last Modified Record:	DPW
EPA Waste Code:	D039
Recycled Waste?:	False
Date Record Was Last Modified:	2011-01-11 00:00:00

Detail: Yea

Detail:	
Year:	2008
Manifest Id:	001419588SKS
EPA ID:	CTD018800458
TSDF EPA ID:	MAD096287354
TSDF Name:	SAFETY-KLEEN SYSTEMS, INC.
TSDF Address:	224 EAST MAIN STREET
TSDF City,St,Zip:	W BROOKFIELD, MA 01585
TSDF Country:	USA
TSDF Telephone:	Not reported
Transport Date:	08/04/2008
Transporter EPA ID:	TXR000050930
Transporter Name:	SAFETY-KLEEN SYSTEMS, INC
Transporter Address:	Not reported
Transporter City,St,Zip:	CT
Transporter Country:	USA
Transporter Phone:	Not reported
Trans 2 Date:	Not reported
Trans 2 EPA ID:	
Trans 2 EPA ID. Trans 2 Name:	Not reported
	Not reported
Trans 2 Address:	Not reported
Trans 2 City,St,Zip:	CT
Trans 2 Country:	USA
Trans 2 Phone:	Not reported
Generator Phone:	8608711200
Generator Mailing Addr:	60 E MAIN ST
Generator Mailing City/State/Zip:	
Generator Mailing Country:	USA
Special Handling:	Not reported
Discrepancies:	Not reported
Date Shipped:	08/04/2008
Date Received:	08/04/2008
Last modified date:	02/17/2012
Last modified by:	PG
Comments:	Not reported
Waste:	
Year:	2008
Manifest Id:	001419588SKS
Waste Occurence:	1
UNNA:	1993
Hazard Class:	3
US Dot Description:	WASTE COMBUSTIBLE LIQUID, N.O.S.
•	
No of Containers:	001 DM
Container Type:	
Quantity:	8
Weight/Volume:	G

Database(s)

EDR ID Number EPA ID Number

S108911989

MAQ096092 (Continued)

Additional Description:	Not reported
Handling Code:	Not reported
Date Record Was Last Modified:	2008-10-17 00:00:00
DEO Who Last Modified Record:	DPW
EPA Waste Code:	D001
Recycled Waste?:	False
Date Record Was Last Modified:	2008-10-17 00:00:00

Detail: Yea

Detail:	
Year:	2007
Manifest Id:	000950842SKS
EPA ID:	CTD018800458
TSDF EPA ID:	MAD096287354
TSDF Name:	SAFETY-KLEEN SYSTEMS INC
TSDF Address:	224 EAST MAIN ST
TSDF City,St,Zip:	W BROOKFIELD, MA 01585
TSDF Country:	USA
TSDF Telephone:	Not reported
Transport Date:	12/28/2007
Transporter EPA ID:	TXR000050930
Transporter Name:	SAFETY-KLEEN SYSTEMS INC
Transporter Address:	Not reported
Transporter City,St,Zip:	СТ
Transporter Country:	USA
Transporter Phone:	Not reported
Trans 2 Date:	Not reported
Trans 2 EPA ID:	Not reported
Trans 2 Name:	Not reported
Trans 2 Address:	Not reported
Trans 2 City,St,Zip:	СТ
Trans 2 Country:	USA
Trans 2 Phone:	Not reported
Generator Phone:	8608711200
Generator Mailing Addr:	60 E MAIN ST CALL DAY B 4
Generator Mailing City/State/Zip:	
Generator Mailing Country:	USA
Special Handling:	Not reported
Discrepancies:	Not reported
Date Shipped:	12/28/2007
Date Received:	12/28/2007
Last modified date:	09/16/2008
Last modified by:	DMG
Comments:	Not reported
Comments.	Not reported
Waste:	
Year:	2007
Manifest Id:	000950842SKS
Waste Occurence:	1
UNNA:	1993
Hazard Class:	3
US Dot Description:	COMBUSTIBLE LIQUID, N.O.S.
No of Containers:	001
Container Type:	DM
Quantity:	8
Weight/Volume:	G

Database(s)

EDR ID Number EPA ID Number

MAQ096092 (Continued)

Additional Description:	Not reported
Handling Code:	Not reported
Date Record Was Last Modified:	2008-01-15 00:00:00
DEO Who Last Modified Record:	DPW
EPA Waste Code:	D001
Recycled Waste?:	False
Date Record Was Last Modified:	2008-01-15 00:00:00

Detail: Yea

Detail:	
Year:	2006
Manifest Id:	001012826JJK
EPA ID:	CTD018800458
TSDF EPA ID:	MAD096287354
TSDF Name:	SAFETY-KLEEN SYSTEMS INC
TSDF Address:	224 EAST MAIN ST
TSDF City,St,Zip:	W BROOKFIELD, MA 01585
TSDF Country:	USA
TSDF Telephone:	Not reported
Transport Date:	10/06/2006
Transporter EPA ID:	TXR000050930
Transporter Name:	SAFETY-KLEEN SYSTEMS INC
Transporter Address:	Not reported
Transporter City,St,Zip:	TX
Transporter Country:	USA
Transporter Phone:	Not reported
Trans 2 Date:	Not reported
Trans 2 EPA ID:	Not reported
Trans 2 Name:	Not reported
Trans 2 Address:	Not reported
Trans 2 City,St,Zip:	CT
Trans 2 Country:	USA
Trans 2 Phone:	
Generator Phone:	Not reported
	8608711200
Generator Mailing Addr:	60 E MAIN ST
Generator Mailing City/State/Zip:	
Generator Mailing Country:	USA
Special Handling:	Not reported
Discrepancies:	Not reported
Date Shipped:	10/06/2006
Date Received:	10/09/2006
Last modified date:	03/03/2008
Last modified by:	DMG
Comments:	Not reported
Waste:	
Year:	2006
Manifest Id:	001012826JJK
Waste Occurence:	1
UNNA:	1993
Hazard Class:	3
US Dot Description:	WASTE COMBUSTIBLE LIQUID, N.O.S.
No of Containers:	001
Container Type:	DM
Quantity:	8
Weight/Volume:	° G
	0

Database(s)

EDR ID Number EPA ID Number

S108911989

MAQ096092 (Continued)

Additional Description:	Not reported
Handling Code:	Not reported
Date Record Was Last Modified:	2007-01-16 00:00:00
DEO Who Last Modified Record:	DPW
EPA Waste Code:	D001
Recycled Waste?:	False
Date Record Was Last Modified:	2007-01-16 00:00:00

Detail:

Detail:	
Year:	2005
Manifest Id:	MAU158058
EPA ID:	CTD018800458
TSDF EPA ID:	MAD096287354
TSDF Name:	SAFETY-KLEEN SYSTEMS, INC.
TSDF Address:	224 EAST MAIN STREET
TSDF City,St,Zip:	W BROOKFIELD, MA 01585
TSDF Country:	USA
TSDF Telephone:	Not reported
Transport Date:	11/10/2005
Transporter EPA ID:	TXR000050930
Transporter Name:	SAFETY-KLEEN SYSTEMS, INC
Transporter Address:	Not reported
Transporter City,St,Zip:	CT
Transporter Country:	USA
Transporter Phone:	Not reported
Trans 2 Date:	
	Not reported
Trans 2 EPA ID:	Not reported
Trans 2 Name:	Not reported
Trans 2 Address:	Not reported
Trans 2 City,St,Zip:	СТ
Trans 2 Country:	USA
Trans 2 Phone:	Not reported
Generator Phone:	8608711200
Generator Mailing Addr:	60 E MAIN ST CALL DAY B/4
Generator Mailing City/State/Zip:	06066
Generator Mailing Country:	USA
Special Handling:	Not reported
Discrepancies:	Not reported
Date Shipped:	11/10/2005
Date Received:	11/11/2005
Last modified date:	02/14/2006
Last modified by:	DMG
Comments:	Not reported
	•
Waste:	
Year:	2005
Manifest Id:	MAU158058
Waste Occurence:	1
UNNA:	1993
Hazard Class:	3
US Dot Description:	WASTE COMBUSTIBLE LIQUID, N.O.S.
No of Containers:	001
Container Type:	DM
Quantity:	12
Weight/Volume:	G

Database(s)

EDR ID Number EPA ID Number

S108911989

Additional Description:	Not reported
Handling Code:	Not reported
Date Record Was Last Modified:	2006-01-18 00:00:00
DEO Who Last Modified Record:	IG
EPA Waste Code:	D001
Recycled Waste?:	False
Date Record Was Last Modified:	2006-01-18 00:00:00

Detail: Year:

Waste:

6	etail:	
	Year:	2004
	Manifest Id:	maq927593
	EPA ID:	CTD018800458
	TSDF EPA ID:	MAD096287354
	TSDF Name:	SAFETY KLEEN SYSTEMS INC
	TSDF Address:	PO BOX 11393
	TSDF City,St,Zip:	COLUMBIA, SC 29211
	TSDF Country:	USA
	TSDF Telephone:	2038759599
	Transport Date:	09/27/2004
	Transporter EPA ID:	TXR000050930
	Transporter Name:	
	•	SAFETY-KLEEN SYSTEMS INC (KELLER)
	Transporter Address:	7273 US HWY 45
	Transporter City,St,Zip:	NEENAH, WI 54956
	Transporter Country:	USA
	Transporter Phone:	(800)558-5011
	Trans 2 Date:	Not reported
	Trans 2 EPA ID:	Not reported
	Trans 2 Name:	Not reported
	Trans 2 Address:	Not reported
	Trans 2 City,St,Zip:	СТ
	Trans 2 Country:	USA
	Trans 2 Phone:	Not reported
	Generator Phone:	8608711200
	Generator Mailing Addr:	PO BOX 1318
	Generator Mailing City/State/Zip:	06066
	Generator Mailing Country:	USA
	Special Handling:	Not reported
	Discrepancies:	Not reported
	Date Shipped:	09/27/2004
	Date Received:	Not reported
	Last modified date:	09/27/2005
	Last modified by:	DMG
	Comments:	Not reported
,	aste:	
v	Year:	2004
	Manifest Id:	
		maq927593
	Waste Occurence:	1
	UNNA:	
	Hazard Class:	
	US Dot Description:	COMBUSTIBLE LIQUID, N.O.S.
	No of Containers:	001
	Container Type:	DM
	Quantity:	8
	Weight/Volume:	G

Database(s)

EDR ID Number EPA ID Number

MAQ096092 (Continued)

Additional Description:	Not reported
Handling Code:	Not reported
Date Record Was Last Modified:	2005-09-23 00:00:00
DEO Who Last Modified Record:	DMG
EPA Waste Code:	D001
Recycled Waste?:	False
Date Record Was Last Modified:	2005-09-23 00:00:00

Detail:

2003 Year: Manifest Id: MAQ425323 EPA ID: CTD018800458 TSDF EPA ID: MAD096287354 SAFETY-KLEEN SYSTEMS INC TSDF Name: **TSDF** Address: 224 EAST MAIN ST TSDF City,St,Zip: W BROOKFIELD, MA 01585 TSDF Country: USA **TSDF** Telephone: Not reported Transport Date: 03/31/2003 Transporter EPA ID: TXR000050930 SAFETY-KLEEN SYS INC Transporter Name: Transporter Address: 5400 LEGACY DR PLANO, TX Transporter City, St, Zip: Transporter Country: USA Transporter Phone: Not reported Trans 2 Date: Not reported Trans 2 EPA ID: Not reported Trans 2 Name: Not reported Not reported Trans 2 Address: Trans 2 City,St,Zip: СТ Trans 2 Country: USA Trans 2 Phone: Not reported Generator Phone: 8608711200 Generator Mailing Addr: 60 E MAIN ST Generator Mailing City/State/Zip: 06066 Generator Mailing Country: USA Special Handling: Not reported Discrepancies: Not reported Date Shipped: 03/31/2003 Date Received: 04/02/2003 Last modified date: 05/26/2004 Last modified by: IG Comments: Not reported

Detail:

Year: 2002 Manifest Id: MAQ190602 EPA ID: CTD018800458 TSDF EPA ID: MAD096287354 TSDF Name: SAFETY-KLEEN SYSTEMS INC TSDF Address: 224 EAST MAIN ST TSDF City,St,Zip: W BROOKFIELD, MA 01585 TSDF Country: USA **TSDF** Telephone: Not reported

Database(s)

EDR ID Number EPA ID Number

MAQ096092 (Continued)

Transport Date: 02/26/2002 Transporter EPA ID: SCR000075150 Transporter Name: SAFETY-KLEEN SYSTEMS INC Transporter Address: Not reported Transporter City, St, Zip: СТ Transporter Country: USA Transporter Phone: Not reported Trans 2 Date: Not reported Trans 2 EPA ID: Not reported Trans 2 Name: Not reported Trans 2 Address: Not reported Trans 2 City, St, Zip: СТ Trans 2 Country: USA Trans 2 Phone: Not reported 8608711200 Generator Phone: 60 E MAIN ST Generator Mailing Addr: Generator Mailing City/State/Zip: 06066 Generator Mailing Country: USA Special Handling: Not reported Discrepancies: Not reported 02/26/2002 Date Shipped: Date Received: 02/27/2002 Last modified date: 04/27/2004 Last modified by: IG Comments: Not reported Waste: Year: 2002 Manifest Id: MAQ190602 Waste Occurence: 1 UNNA: 1993 Hazard Class: 3 WASTE COMBUSTIBLE LIQUID, N.O.S. US Dot Description: No of Containers: 001 Container Type: DM Quantity: 8 Weight/Volume: G Additional Description: Not reported Handling Code: Not reported Date Record Was Last Modified: 2004-04-27 00:00:00 DEO Who Last Modified Record: IG EPA Waste Code: D001 Recycled Waste?: False Date Record Was Last Modified: 2004-04-27 00:00:00

Detail:

Year:	2001
Manifest Id:	MAQ097321
EPA ID:	CTD018800458
TSDF EPA ID:	MAD096287354
TSDF Name:	SAFETY-KLEEN SYSTEMS INC
TSDF Address:	224 EAST MAIN ST
TSDF City,St,Zip:	W BROOKFIELD, MA 01585
TSDF Country:	USA
TSDF Telephone:	Not reported

Database(s)

EDR ID Number EPA ID Number

MAQ096092 (Continued)

12/05/2001 Transport Date: Transporter EPA ID: SCR000075150 Transporter Name: SAFETY-KLEEN SYSTEMS INC Transporter Address: Not reported Transporter City, St, Zip: СТ Transporter Country: USA Transporter Phone: Not reported Trans 2 Date: Not reported Trans 2 EPA ID: Not reported Trans 2 Name: Not reported Trans 2 Address: Not reported Trans 2 City, St, Zip: СТ USA Trans 2 Country: Trans 2 Phone: Not reported 8608711200 Generator Phone: 60 E MAIN ST Generator Mailing Addr: Generator Mailing City/State/Zip: 06066 Generator Mailing Country: USA Special Handling: Not reported Discrepancies: Not reported 12/05/2001 Date Shipped: Date Received: 12/06/2001 Last modified date: 04/27/2004 Last modified by: IG Comments: Not reported Waste: Year: 2001 Manifest Id: MAQ097321 Waste Occurence: 1 UNNA: 1993 Hazard Class: 3 WASTE COMBUSTIBLE LIQUID, N.O.S. US Dot Description: No of Containers: 001 DM Container Type: Quantity: 8 Weight/Volume: G Additional Description: Not reported Handling Code: Not reported Date Record Was Last Modified: 2004-04-27 00:00:00 DEO Who Last Modified Record: IG EPA Waste Code: D001 Recycled Waste?: False Date Record Was Last Modified: 2004-04-27 00:00:00

Detail:

Year: 2000 Manifest Id: MAM568603 EPA ID: CTD018800458 TSDF EPA ID: MAD096287354 SAFETY-KLEEN SYSTEMS INC TSDF Name: **TSDF** Address: 224 EAST MAIN ST TSDF City,St,Zip: W BROOKFIELD, MA 01585 TSDF Country: USA **TSDF** Telephone: Not reported

Database(s)

EDR ID Number EPA ID Number

MAQ096092 (Continued)

Transport Date: 09/25/2000 Transporter EPA ID: SCR000075150 Transporter Name: SAFETY-KLEEN SYSTEMSINC Transporter Address: Not reported Transporter City, St, Zip: СТ Transporter Country: USA Transporter Phone: Not reported Trans 2 Date: Not reported Trans 2 EPA ID: Not reported Trans 2 Name: Not reported Trans 2 Address: Not reported Trans 2 City, St, Zip: СТ USA Trans 2 Country: Trans 2 Phone: Not reported 8608711200 Generator Phone: 60 E MAIN ST Generator Mailing Addr: Generator Mailing City/State/Zip: 06066 Generator Mailing Country: USA Special Handling: Not reported Discrepancies: Not reported 09/25/2000 Date Shipped: Date Received: 09/25/2000 Last modified date: 04/27/2004 Last modified by: IG Comments: Not reported Waste: Year: 2000 Manifest Id: MAM568603 Waste Occurence: 1 UNNA: 1993 Hazard Class: 3 WASTE COMBUSTIBLE LIQUID, N.O.S. US Dot Description: No of Containers: 001 Container Type: DM Quantity: 10 Weight/Volume: G Not reported Additional Description: Handling Code: Not reported Date Record Was Last Modified: 2004-04-27 00:00:00 DEO Who Last Modified Record: IG EPA Waste Code: D001 Recycled Waste?: False Date Record Was Last Modified: 2004-04-27 00:00:00

Detail:

Year: 1999 Manifest Id: MAM361480 EPA ID: CTD018800458 TSDF EPA ID: MAD096287354 SAFETY-KLEEN SYSTEMS INC TSDF Name: **TSDF** Address: 224 EAST MAIN ST TSDF City,St,Zip: W BROOKFIELD, MA 01585 TSDF Country: USA **TSDF** Telephone: Not reported

Database(s)

EDR ID Number EPA ID Number

MAQ096092 (Continued)

Transport Date: 12/30/1999 Transporter EPA ID: ILD984908202 Transporter Name: SAFETY-KLEEN SYSTEMS INC Transporter Address: Not reported Transporter City, St, Zip: СТ Transporter Country: USA Transporter Phone: Not reported Trans 2 Date: Not reported Trans 2 EPA ID: Not reported Trans 2 Name: Not reported Trans 2 Address: Not reported Trans 2 City, St, Zip: СТ USA Trans 2 Country: Trans 2 Phone: Not reported 8608711200 Generator Phone: 60 E MAIN ST Generator Mailing Addr: Generator Mailing City/State/Zip: 06066 Generator Mailing Country: USA Special Handling: Not reported Discrepancies: Not reported 12/30/1999 Date Shipped: Date Received: 12/30/1999 Last modified date: 04/26/2004 Last modified by: IG Comments: Not reported Waste: Year: 1999 Manifest Id: MAM361480 Waste Occurence: 1 UNNA: 1993 Hazard Class: 3 WASTE COMBUSTIBLE LIQUID, N.O.S. US Dot Description: No of Containers: 001 Container Type: DM Quantity: 8 Weight/Volume: G Additional Description: Not reported Handling Code: Not reported Date Record Was Last Modified: 2004-04-26 00:00:00 DEO Who Last Modified Record: IG EPA Waste Code: D001 Recycled Waste?: False Date Record Was Last Modified: 2004-04-26 00:00:00

Detail:

Year: 1998 Manifest Id: CTF0712466 EPA ID: CTD018800458 TSDF EPA ID: CTD000845982 SAFETY-KLEEN SYSTEMS INC TSDF Name: 24 BRIXTON ST **TSDF** Address: TSDF City,St,Zip: WEST HARTFORD, CT 06110 TSDF Country: USA **TSDF** Telephone: Not reported

Database(s)

EDR ID Number EPA ID Number

MAQ096092 (Continued)

Transport Date: 06/23/1998 Transporter EPA ID: ILD984908202 Transporter Name: SAFETY-KLEEN CORP Transporter Address: Not reported Transporter City, St, Zip: СТ Transporter Country: USA Transporter Phone: Not reported Trans 2 Date: Not reported Trans 2 EPA ID: Not reported Trans 2 Name: Not reported Trans 2 Address: Not reported Trans 2 City, St, Zip: СТ USA Trans 2 Country: Trans 2 Phone: Not reported 8608711200 Generator Phone: 60 E MAIN ST Generator Mailing Addr: Generator Mailing City/State/Zip: 06066 Generator Mailing Country: USA Special Handling: Not reported Discrepancies: Not reported 06/23/1998 Date Shipped: Date Received: 06/23/1998 Last modified date: 04/26/2004 Last modified by: IG Comments: Not reported Waste: Year: 1998 Manifest Id: CTF0712466 Waste Occurence: 1 UNNA: 1993 Hazard Class: 3 WASTE COMBUSTIBLE LIQUID, N.O.S. US Dot Description: No of Containers: 001 DM Container Type: Quantity: 8 Weight/Volume: G Additional Description: Not reported Handling Code: Not reported Date Record Was Last Modified: 2004-04-26 00:00:00 DEO Who Last Modified Record: IG EPA Waste Code: D001 Recycled Waste?: False Date Record Was Last Modified: 2004-04-26 00:00:00

Detail:

Year: 1997 Manifest Id: CTF0633345 EPA ID: CTD018800458 TSDF EPA ID: CTD000845982 TSDF Name: SAFETY-KLEEN CORP 24 BRIXTON ST **TSDF** Address: TSDF City,St,Zip: WEST HARTFORD, CT 06110 TSDF Country: USA **TSDF** Telephone: Not reported

Database(s)

EDR ID Number EPA ID Number

MAQ096092 (Continued)

Transport Date: 08/14/1997 Transporter EPA ID: ILD984908202 Transporter Name: SAFETY-KLEEN CORP Transporter Address: Not reported Transporter City, St, Zip: СТ Transporter Country: USA Transporter Phone: Not reported Trans 2 Date: Not reported Trans 2 EPA ID: Not reported Trans 2 Name: Not reported Trans 2 Address: Not reported Trans 2 City, St, Zip: СТ Trans 2 Country: USA Trans 2 Phone: Not reported 8608711200 Generator Phone: 60 E MAIN ST Generator Mailing Addr: Generator Mailing City/State/Zip: 06066 Generator Mailing Country: USA Special Handling: Not reported Discrepancies: Not reported 08/14/1997 Date Shipped: Date Received: 08/14/1997 Last modified date: 04/26/2004 Last modified by: IG Comments: Not reported Waste: Year: 1997 Manifest Id: CTF0633345 Waste Occurence: 1 UNNA: 1993 Hazard Class: 3 WASTE COMBUSTIBLE LIQUID, N.O.S. US Dot Description: No of Containers: 001 Container Type: DM Quantity: 9 Weight/Volume: G Additional Description: Not reported Handling Code: Not reported Date Record Was Last Modified: 2004-04-26 00:00:00 DEO Who Last Modified Record: IG EPA Waste Code: D001 Recycled Waste?: False Date Record Was Last Modified: 2004-04-26 00:00:00

Detail:

Year:	1995
Manifest Id:	MAH119935
EPA ID:	CTD018800458
TSDF EPA ID:	CTD000845982
TSDF Name:	SAFETY KLEEN CORP 2 070 01
TSDF Address:	24 BRIXTON ST
TSDF City,St,Zip:	WEST HARTFORD, CT 06107
TSDF Country:	USA
TSDF Telephone:	Not reported

Database(s)

EDR ID Number EPA ID Number

MAQ096092 (Continued)

Transport Date: 01/31/1995 Transporter EPA ID: ILD984908202 Transporter Name: SAFETY KLEEN CORP Transporter Address: Not reported Transporter City, St, Zip: СТ Transporter Country: USA Transporter Phone: Not reported Trans 2 Date: Not reported Trans 2 EPA ID: Not reported Trans 2 Name: Not reported Trans 2 Address: Not reported Trans 2 City, St, Zip: СТ Trans 2 Country: USA Trans 2 Phone: Not reported 2038711200 Generator Phone: 60 EAST MAIN ST Generator Mailing Addr: Generator Mailing City/State/Zip: 06066 Generator Mailing Country: USA Special Handling: Not reported Discrepancies: Yes Date Shipped: 01/31/1995 Date Received: 01/31/1995 Last modified date: 04/26/2004 Last modified by: IG Comments: Not reported Waste: Year: 1995 Manifest Id: MAH119935 Waste Occurence: 1 UNNA: 1993 Hazard Class: 4 WASTE COMBUSTIBLE LIQUID NOS US Dot Description: No of Containers: 001 Container Type: DM Quantity: 7 Weight/Volume: G Additional Description: Not reported Handling Code: Not reported Date Record Was Last Modified: 2004-04-26 00:00:00 DEO Who Last Modified Record: IG EPA Waste Code: D001 Recycled Waste?: True Date Record Was Last Modified: 2004-04-26 00:00:00

NPDES:

Town Id:	Not reported
Company Name:	Not reported
Permit Number:	CT0020389
Permit Issued Date:	12/03/2010
Permit Expiration Date:	12/02/2015
Application Received Date:	Not reported
Affiliation Type:	Permittee
Permit EI Type:	Surface Water Discharge
App Id:	200100816

Database(s) EPA ID Nun

EDR ID Number EPA ID Number

MAQ096092 (Continued)

S108911989

Site Address Description: Not reported Not reported Site Address Line 2: Permit Description: RENEWAL PERMIT #CT0020389 - Issued 11/20/2006, Company appealed permit, reissued after hearing on 12/03/2010. Status: Continued Affiliate Address Line 1: PO BOX 1318 60 EAST MAIN ST Affiliate Address Line 2: Affiliate City/State/Zip: VERNON ROCKVILLE, CT 06066-1318 Contact Name: DICK BOMBARDIER Contact Title: Not reported Contact EMail: Not reported Town Id: Not reported Company Name: Not reported SP0001242 Permit Number: 08/11/2011 Permit Issued Date: Permit Expiration Date: 08/10/2016 Application Received Date: Not reported Affiliation Type: Permittee Sewer Discharge Permit EI Type: App Id: 200600238 Site Address Description: Not reported Site Address Line 2: Not reported Permit Description: RENEWAL PERMIT #SP0001242-60 EAST MAIN ST., ROCKVILLE, CT Status: Active Affiliate Address Line 1: PO BOX 1318 60 EAST MAIN ST Affiliate Address Line 2: Affiliate City/State/Zip: VERNON ROCKVILLE, CT 06066-1318 Contact Name: David Bujese Contact Title: President DBujese@anocoil.com Contact EMail: Town Id: Not reported Company Name: Not reported GSI002047 Permit Number: Permit Issued Date: 10/01/2011 09/30/2016 Permit Expiration Date: Application Received Date: Not reported Affiliation Type: Permittee Stormwater Industrial Activities - GP Permit EI Type: App Id: 201105337 Site Address Description: Not reported Site Address Line 2: Not reported 60 E MAIN ST. VERNON ROCKVILLE, CT 06066-3245 Permit Description: Status: Active Affiliate Address Line 1: 60 E MAIN ST Affiliate Address Line 2: PO BOX 1318 Affiliate City/State/Zip: ROCKVILLE, CT Contact Name: David Bujese Contact Title: President Contact EMail: DBujese@anocoil.com

Database(s)

EDR ID Number EPA ID Number

H43	ANO COIL		CT MANIFEST	S113474404
East 1/8-1/4	60 E MAIN ST CALL ROCKVILLE, CT 06066			N/A
0.231 mi. 1221 ft.	Site 5 of 7 in cluster H			
Relative:	CT MANIFEST:			
Higher	Detail:			
Actual:	Year: Manifest Id:	2009 001883388SKS		
436 ft.	EPA ID:	CTD018800458		
	TSDF EPA ID:	MAD096287354		
	TSDF Name:	SAFETY-KLEEN SYSTEMS, INC.		
	TSDF Address:	224 EAST MAIN STREET		
	TSDF City,St,Zip: TSDF Country:	W BROOKFIELD, MA 01585 USA		
	TSDF Telephone:	Not reported		
	Transport Date:	07/09/2009		
	Transporter EPA ID:	TXR000050930		
	Transporter Name:	SAFETY-KLEEN SYSTEMS, INC.		
	Transporter Address:	Not reported CT		
	Transporter City,St,Zip: Transporter Country:	USA		
	Transporter Phone:	Not reported		
	Trans 2 Date:	Not reported		
	Trans 2 EPA ID:	Not reported		
	Trans 2 Name:	Not reported		
	Trans 2 Address: Trans 2 City,St,Zip:	Not reported CT		
	Trans 2 Country:	USA		
	Trans 2 Phone:	Not reported		
	Generator Phone:	8608711200		
	Generator Mailing Addr:	60 E MAIN ST CALL DAY B/4		
	Generator Mailing City/State/Zip			
	Generator Mailing Country: Special Handling:	USA Not reported		
	Discrepancies:	Not reported		
	Date Shipped:	07/09/2009		
	Date Received:	07/09/2009		
	Last modified date:	11/04/2009		
	Last modified by: Comments:	DPW Not reported		
	Comments.	Not reported		
H44	ANO COIL CORP		RCRA-SQG	1000108139
East	60 E MAIN ST		US AIRS	CTD018800458
1/8-1/4	ROCKVILLE, CT 06066		RI MANIFEST	
0.231 mi. 1221 ft.	Site 6 of 7 in cluster H			
Relative:	RCRA-SQG:			
Higher	Date form received by agency:			
Actual:	···· · · · ·	ANO COIL CORP		
436 ft.	,	60 E MAIN ST ROCKVILLE, CT 060660000		
		CTD018800458		
		IAMES F WINKLER		
		Not reported		
	1	Not reported		

Database(s)

EDR ID Number EPA ID Number

1000108139

ANO COIL CORP (Continued)		
Contact country:	US	
Contact telephone:		871-1200
Telephone ext.:	507	
Contact email:	Not re	eported
EPA Region:	01	•
Land type:	Priva	te
Classification:	Smal	Small Quantity Generator
Description:	Hand	ler: generates more than 100 and less than 1000 kg of hazardous
	hazaı waste	e during any calendar month and accumulates less than 6000 kg of dous waste at any time; or generates 100 kg or less of hazardous e during any calendar month, and accumulates more than 1000 kg of
	nazai	dous waste at any time
Handler Activities Summary:		
U.S. importer of hazardous w	/aste:	No
Mixed waste (haz. and radioa	active):	No
Recycler of hazardous waste	:	No
Transporter of hazardous wa	ste:	No
Treater, storer or disposer of	HW:	No
Underground injection activity	y:	No
On-site burner exemption:		No
Furnace exemption:		No
Used oil fuel burner:		No
Used oil processor:		No
User oil refiner:		No
Used oil fuel marketer to burr		No
Used oil Specification market	ter:	No
Used oil transfer facility:		No
Used oil transporter:		No
Historical Generators:		
Date form received by agenc	·v· 02/26	3/1996
Site name:		COIL CORP.
Classification:		e Quantity Generator
	Large	
Date form received by agenc	y:03/01	/1994
Site name:	ANO	COIL CORP.
Classification:	Large	Quantity Generator
Date form received by agenc	y:02/28	/1992
Site name:	ANO	COIL CORP.
Classification:	Large	Quantity Generator
Date form received by agenc	v:05/30	/1990
Site name:	,	COIL CORP
Classification:	Large	Quantity Generator
Date form received by agenc	v:06/04	/1986
Site name:	•	COIL CORP
Classification:	Smal	Quantity Generator
. Waste code:	D001	
. Waste name:		TABLE WASTE
Wests and -	Doto	
. Waste code:	D018	
. Waste name:	BENZ	

Database(s)

EDR ID Number EPA ID Number

ANO COIL CORP (Continued)

Facility Has Received Notices of Violations: Regulation violated: SR - 22a-449(c)-102(b)(2) Generators - Pre-transport Area of violation: Date violation determined: 06/25/1996 Date achieved compliance: 06/24/1998 Violation lead agency: State WRITTEN INFORMAL Enforcement action: Enforcement action date: 01/21/1998 Enf. disposition status: Not reported Enf. disp. status date: Not reported Enforcement lead agency: State Proposed penalty amount: Not reported Final penalty amount: Not reported Paid penalty amount: Not reported Regulation violated: SR - 22a-449(c)-102(b)(2) Area of violation: Generators - Pre-transport 06/25/1996 Date violation determined: Date achieved compliance: 07/31/1996 Violation lead agency: State Enforcement action: FIELD NOTICE OF VIOLATION Enforcement action date: 06/25/1996 Enf. disposition status: Not reported Enf. disp. status date: Not reported Enforcement lead agency: State Not reported Proposed penalty amount: Final penalty amount: Not reported Paid penalty amount: Not reported Regulation violated: SR - 22a-449(c)-102(a) Generators - Pre-transport Area of violation: Date violation determined: 06/25/1996 Date achieved compliance: 06/24/1998 Violation lead agency: State WRITTEN INFORMAL Enforcement action: Enforcement action date: 01/21/1998 Not reported Enf. disposition status: Enf. disp. status date: Not reported Enforcement lead agency: State Proposed penalty amount: Not reported Final penalty amount: Not reported Paid penalty amount: Not reported Regulation violated: SR - 22a-449(c)-102(b)(3) Generators - Manifest Area of violation: Date violation determined: 06/25/1996 Date achieved compliance: 06/24/1998 Violation lead agency: State WRITTEN INFORMAL Enforcement action: Enforcement action date: 01/21/1998 Not reported Enf. disposition status: Enf. disp. status date: Not reported Enforcement lead agency: State Proposed penalty amount: Not reported Final penalty amount: Not reported Paid penalty amount: Not reported

Database(s)

EDR ID Number EPA ID Number

ANO COIL CORP (Continued)

1000108139

	Regulation violated: Area of violation: Date violation determined: Date achieved compliance: Violation lead agency: Enforcement action: Enforcement action date: Enf. disposition status: Enf. disp. status date: Enforcement lead agency: Proposed penalty amount: Final penalty amount: Paid penalty amount:	SR - 22a-449(c)-102(a) Generators - General 06/25/1996 06/24/1998 State WRITTEN INFORMAL 01/21/1998 Not reported Not reported State Not reported Not reported Not reported Not reported Not reported Not reported
	Regulation violated: Area of violation: Date violation determined: Date achieved compliance: Violation lead agency: Enforcement action: Enforcement action date: Enf. disposition status: Enf. disp. status date: Enforcement lead agency: Proposed penalty amount: Final penalty amount: Paid penalty amount:	SR - 22a-449(c)-102(a) Generators - Pre-transport 06/25/1996 07/31/1996 State FIELD NOTICE OF VIOLATION 06/25/1996 Not reported Not reported State Not reported Not reported Not reported Not reported Not reported
	Regulation violated: Area of violation: Date violation determined: Date achieved compliance: Violation lead agency: Enforcement action: Enf. disposition status: Enf. disp. status date: Enf. disp. status date: Enforcement lead agency: Proposed penalty amount: Final penalty amount: Paid penalty amount:	Not reported Generators - General 03/26/1986 07/28/1986 State WRITTEN INFORMAL 06/27/1986 Not reported Not reported State Not reported Not reported Not reported Not reported Not reported
Ev	valuation Action Summary: Evaluation date: Evaluation: Area of violation: Date achieved compliance: Evaluation lead agency: Evaluation date: Evaluation: Area of violation: Date achieved compliance: Evaluation lead agency:	02/02/2005 FOCUSED COMPLIANCE INSPECTION Not reported Not reported State 06/24/1998 COMPLIANCE SCHEDULE EVALUATION Not reported Not reported State
	Evaluation date: Evaluation:	06/25/1996 COMPLIANCE EVALUATION INSPECTION ON-SITE

Database(s)

EDR ID Number EPA ID Number

ANO COIL CORP (Continued)

1000108139

NO COIL CORP (Continued)	
Area of violation:	Generators - Pre-transport
Date achieved compliance:	07/31/1996
Evaluation lead agency:	State
Evaluation date:	06/25/1996
Evaluation:	COMPLIANCE EVALUATION INSPECTION ON-SITE
Area of violation:	Generators - General
Date achieved compliance:	06/24/1998
Evaluation lead agency:	State
Evaluation date:	06/25/1996
Evaluation:	COMPLIANCE EVALUATION INSPECTION ON-SITE
Area of violation:	Generators - Manifest
Date achieved compliance:	06/24/1998
Evaluation lead agency:	State
Evaluation date:	06/25/1996
Evaluation:	COMPLIANCE EVALUATION INSPECTION ON-SITE
Area of violation:	Generators - Pre-transport
Date achieved compliance:	06/24/1998
Evaluation lead agency:	State
Evaluation date:	03/26/1986
Evaluation:	COMPLIANCE EVALUATION INSPECTION ON-SITE
Area of violation:	Generators - General
Date achieved compliance:	07/28/1986
Evaluation lead agency:	State
RI MANIFEST: EPA Id: Manifest Document Number: GEN Cert Date: TSDF Id: TSDF Name: TSDF Date: Transporter 2 Id: Transporter 2 Name: Transporter Receipt Date: Number Of Containers: Container Type: Waste Code1: Waste Code2: Waste Code3: Fee Exempt Code: Comment:	CTD018800458 CTF0111065 9/2/1992 RID040098352 NORTHLAND Not reported Not reported Not reported Not reported 0 Not reported D008 Not reported Not reported
Details: EPA ID: Manifest Docket Number: Waste Description: Quantity: WT/Vol Units: Item Number: Transporter Name: Transporter PA ID: GEN Cert Date: Transporter Receipt Date: Transporter 2 Receipt Date:	CTD018800458 CTF0111065 HW SOL 1914 P 1 BECHEM CTD982191942 9/2/1992 Not reported Not reported

Database(s)

EDR ID Number EPA ID Number

	ANO COIL CORP (Continued)			1000108139
	TSDF Receipt Date: Transporter 2 ID:	Not reported Not reported		
H45 East 1/8-1/4 0.231 mi. 1221 ft.	ANCO COIL CORP 60 EAST MAIN ST ROCKVILLE, CT 06066 Site 7 of 7 in cluster H		CT MANIFEST	S109726113 N/A
Relative:	CT MANIFEST:			
Higher	Detail:			
Actual: 436 ft.	Year: Manifest Id: EPA ID: TSDF EPA ID: TSDF Name: TSDF Address: TSDF City,St,Zip: TSDF Country: TSDF Telephone: Transport Date: Transporter EPA ID: Transporter Name: Transporter Address: Transporter Country: Transporter Country: Transporter Phone: Trans 2 Date: Trans 2 Date: Trans 2 Date: Trans 2 PA ID: Trans 2 Name: Trans 2 Address: Trans 2 Country: Trans 2 Country: Trans 2 Phone: Generator Phone: Generator Phone: Generator Mailing Addr: Generator Mailing City/State/Zip: Generator Mailing City/State/Zip: Discrepancies: Date Shipped: Date Received: Last modified by: Comments:	1996 MI4203467 CTD018800458 MID000724831 ENVOTECH MGT SERVICES INC 49350 NORTH SERVICE DR BELLEVILLE, MI 48111 USA Not reported 03/20/1996 NYD982792814 FRANKS VACUUM TRUCK SVC INC Not reported CT USA Not reported Not reported Not reported Not reported Not reported Not reported CT USA Not reported SA Not reported 2038711200 60 EAST MAIN ST 06066 USA Not reported Not reported 03/20/1996 Not reported 03/20/1996 Not reported 03/20/1996 Not reported 03/20/1996 Not reported		
	Waste: Year:	1996		
	Manifest Id:	MI4203467		
	Waste Occurence:	1		
	UNNA: Hazard Class:	3082 9		
	US Dot Description:	env. Hazardous substance liquid nos		
	No of Containers:	007 DM		
	Container Type: Quantity:	4622		

Database(s)

EDR ID Number EPA ID Number

ANCO COIL CORP (Continued)

Weight/Volume: Additional Description: Handling Code: Date Record Was Last Modified: DEO Who Last Modified Record: EPA Waste Code: Recycled Waste?: Date Record Was Last Modified:	IG D008 False
EPA Waste Code: Recycled Waste?: Date Record Was Last Modified:	D008 False 2004-04-26 00:00:00
EPA Waste Code: Recycled Waste?: Date Record Was Last Modified:	D007 False 2004-04-26 00:00:00
Year: Manifest Id: Waste Occurence: UNNA: Hazard Class: US Dot Description: No of Containers: Container Type: Quantity: Weight/Volume: Additional Description: Handling Code: Date Record Was Last Modified: DEO Who Last Modified Record: EPA Waste Code: Recycled Waste?: Date Record Was Last Modified:	IG D008 False
EPA Waste Code: Recycled Waste?: Date Record Was Last Modified:	D008 False 2004-04-26 00:00:00
EPA Waste Code: Recycled Waste?: Date Record Was Last Modified:	D007 False 2004-04-26 00:00:00
Year: Manifest Id: Waste Occurence: UNNA: Hazard Class: US Dot Description: No of Containers: Container Type: Quantity: Weight/Volume: Additional Description: Handling Code: Date Record Was Last Modified: DEO Who Last Modified Record:	

Database(s) EPA ID

EDR ID Number EPA ID Number

ANCO COIL CORP (Continued)

NC		
	EPA Waste Code:	D008
	Recycled Waste?:	False
	Date Record Was Last Modified:	
	Date Record Was East Mounica.	2004 04 20 00.00.00
	EPA Waste Code:	D008
		False
	Recycled Waste?:	
	Date Record Was Last Modified:	2004-04-26 00:00:00
		D 4 4 5
	EPA Waste Code:	D007
	Recycled Waste?:	False
	Date Record Was Last Modified:	2004-04-26 00:00:00
	etail:	
De		1004
	Year:	1994
	Manifest Id:	MAH114088
	EPA ID:	CTD018800458
	TSDF EPA ID:	CTD000845982
	TSDF Name:	SAFETY KLEEN CORP 2 070 01
	TSDF Address:	24 BRIXTON ST
	TSDF City,St,Zip:	WEST HARTFORD, CT 06107
	TSDF Country:	USA
	TSDF Telephone:	Not reported
	Transport Date:	12/06/1994
	Transporter EPA ID:	ILD984908202
	Transporter Name:	SAFETY KLEEN CORP
	Transporter Address:	Not reported
	Transporter City,St,Zip:	СТ
	Transporter Country:	USA
	Transporter Phone:	Not reported
	•	•
	Trans 2 Date:	Not reported
	Trans 2 EPA ID:	Not reported
	Trans 2 Name:	Not reported
	Trans 2 Address:	Not reported
	Trans 2 City,St,Zip:	СТ
	Trans 2 Country:	USA
	Trans 2 Phone:	Not reported
	Generator Phone:	2038711200
	Generator Mailing Addr:	60 EAST MAIN ST
	Generator Mailing City/State/Zip:	06066
	Generator Mailing Country:	USA
	Special Handling:	Not reported
	Discrepancies:	No
	Date Shipped:	12/06/1994
	Date Received:	12/06/1994
	Last modified date:	04/26/2004
	Last modified by:	IG
	Comments:	Not reported
	Comments.	Not reported
W	aste:	
	Year:	1994
	Manifest Id:	MAH114088
	Waste Occurence:	1
	UNNA:	1993
	Hazard Class:	COMBUSTIB
	US Dot Description:	WASTE COMBUSTIBLE LIQUID

Database(s)

EDR ID Number **EPA ID Number**

ANCO COIL CORP (Continued)

No of Containers:	001
Container Type:	DM
Quantity:	6
Weight/Volume:	G
Additional Description:	Not reported
Handling Code:	Not reported
Date Record Was Last Modified:	2004-04-26 00:00:00
DEO Who Last Modified Record:	IG
EPA Waste Code:	D001
Recycled Waste?:	True
Date Record Was Last Modified:	2004-04-26 00:00:00

Detail:

1993 Year: Manifest Id: CTF0316173 EPA ID: CTD018800458 TSDF EPA ID: CTD000845982 SAFETY KLEEN CORP 2 070 01 **TSDF** Name: TSDF Address: 24 BRIXTON ST TSDF City,St,Zip: WEST HARTFORD, CT 06107 TSDF Country: USA **TSDF** Telephone: Not reported Transport Date: 02/02/1993 Transporter EPA ID: ILD051060408 Transporter Name: SAFETY KLEEN CORP (TRANSP) Transporter Address: Not reported Transporter City, St, Zip: СТ Transporter Country: USA Transporter Phone: Not reported Trans 2 Date: Not reported Trans 2 EPA ID: Not reported Trans 2 Name: Not reported Trans 2 Address: Not reported Trans 2 City,St,Zip: СТ Trans 2 Country: USA Trans 2 Phone: Not reported 2038711200 Generator Phone: 60 EAST MAIN ST Generator Mailing Addr: Generator Mailing City/State/Zip: 06066 Generator Mailing Country: USA Special Handling: Yes Discrepancies: No Date Shipped: 02/02/1993 Date Received: 02/03/1993 Last modified date: 04/27/2004 Last modified by: IG Not reported Comments: Waste: Year: 1993 CTF0316173 Manifest Id: Waste Occurence: UNNA: 1993 Hazard Class: COMBUSTIBL US Dot Description: WASTE LIQUID NOS, MINERAL SPIRITS

Database(s)

EDR ID Number **EPA ID Number**

ANCO COIL CORP (Continued)

No of Containers:	001
Container Type:	DM
Quantity:	7
Weight/Volume:	G
Additional Description:	Υ
Handling Code:	S02
Date Record Was Last Modified:	2004-04-27 00:00:00
DEO Who Last Modified Record:	IG
EPA Waste Code:	D001
Recycled Waste?:	True
Date Record Was Last Modified:	2004-04-27 00:00:00

Detail:

1992 Year: Manifest Id: CTF0189694 EPA ID: CTD018800458 TSDF EPA ID: CTD000845982 SAFETY KLEEN CORP 2-070-01 **TSDF** Name: TSDF Address: 24 BRIXTON ST TSDF City,St,Zip: WEST HARTFORD, CT 06107 TSDF Country: USA **TSDF** Telephone: Not reported Transport Date: 04/28/1992 Transporter EPA ID: ILD051060408 Transporter Name: SAFETY KLEEN CORP (TRANSP) Transporter Address: Not reported Transporter City,St,Zip: СТ Transporter Country: USA Transporter Phone: Not reported Trans 2 Date: Not reported Trans 2 EPA ID: Not reported Trans 2 Name: Not reported Trans 2 Address: Not reported Trans 2 City,St,Zip: СТ Trans 2 Country: USA Trans 2 Phone: Not reported 2038711200 Generator Phone: 60 EAST MAIN ST Generator Mailing Addr: Generator Mailing City/State/Zip: 06066 Generator Mailing Country: USA Special Handling: Yes Discrepancies: No Date Shipped: 04/28/1992 Date Received: 04/28/1992 Last modified date: 04/27/2004 Last modified by: IG Comments: Not reported Waste: Year: 1992 CTF0189694 Manifest Id: Waste Occurence: UNNA: 1255 Hazard Class: COMBUSTIBL US Dot Description: WASTE PETROLEUM NAPHTHA

Database(s)

EDR ID Number **EPA ID Number**

ANCO COIL CORP (Continued)

No of Containers:	001
Container Type:	DM
Quantity:	45
Weight/Volume:	Р
Additional Description:	Υ
Handling Code:	S02
Date Record Was Last Modified:	2004-04-27 00:00:00
DEO Who Last Modified Record:	IG
EPA Waste Code:	D001
Recycled Waste?:	True
Date Record Was Last Modified:	2004-04-27 00:00:00

Detail:

Waste: Year:

UNNA:

Year:

EPA ID:

1991 Manifest Id: CTF0037162 CTD018800458 TSDF EPA ID: CTD000845982 SAFETY KLEEN CORP 2-070-01 **TSDF** Name: TSDF Address: 24 BRIXTON ST TSDF City,St,Zip: WEST HARTFORD, CT 06107 TSDF Country: USA **TSDF** Telephone: Not reported Transport Date: 01/10/1991 Transporter EPA ID: ILD051060408 Transporter Name: SAFETY-KLEEN CORP (TRANSPORTER ONLY) Transporter Address: Not reported Transporter City, St, Zip: СТ Transporter Country: USA Transporter Phone: Not reported Trans 2 Date: Not reported Trans 2 EPA ID: Not reported Trans 2 Name: Not reported Trans 2 Address: Not reported Trans 2 City,St,Zip: СТ Trans 2 Country: USA Trans 2 Phone: Not reported 2038711200 Generator Phone: 60 EAST MAIN ST Generator Mailing Addr: Generator Mailing City/State/Zip: 06066 Generator Mailing Country: USA Special Handling: No Discrepancies: No Date Shipped: 01/10/1991 Date Received: 01/10/1991 Last modified date: 04/27/2004 Last modified by: IG Comments: Not reported 1991 CTF0037162 Manifest Id: Waste Occurence: 1255 Hazard Class: COMBUSTIBL US Dot Description: WASTE PETRO NAPHTHA LIQ

Database(s)

EDR ID Number **EPA ID Number**

ANCO COIL CORP (Continued)

No of Containers:	001
Container Type:	DM
Quantity:	45
Weight/Volume:	Р
Additional Description:	Ν
Handling Code:	S02
Date Record Was Last Modified:	2004-04-27 00:00:00
DEO Who Last Modified Record:	IG
EPA Waste Code:	D001
Recycled Waste?:	False
Date Record Was Last Modified:	2004-04-27 00:00:00

Detail:

Waste: Year:

UNNA:

Year:

EPA ID:

1990 Manifest Id: CTC0311344 CTD018800458 TSDF EPA ID: CTD072138969 **TSDF** Name: ENVIRONMENTAL WASTE RESOURCES INC TSDF Address: 130 FREIGHT ST TSDF City,St,Zip: WATERBURY, CT 06702 TSDF Country: USA **TSDF** Telephone: Not reported Transport Date: 07/23/1990 Transporter EPA ID: CTD072138969 Transporter Name: ENVIRONMENTAL WASTE RESOURCES INC Transporter Address: Not reported Transporter City, St, Zip: СТ Transporter Country: USA Transporter Phone: Not reported Trans 2 Date: Not reported Trans 2 EPA ID: Not reported Trans 2 Name: Not reported Trans 2 Address: Not reported Trans 2 City,St,Zip: СТ Trans 2 Country: USA Trans 2 Phone: Not reported 2038711200 Generator Phone: 60 EAST MAIN ST Generator Mailing Addr: Generator Mailing City/State/Zip: 06066 Generator Mailing Country: USA Special Handling: Yes Discrepancies: No Date Shipped: 07/23/1990 Date Received: 07/23/1990 Last modified date: 04/27/2004 Last modified by: IG Comments: Not reported 1990 CTC0311344 Manifest Id: Waste Occurence: 9189 Hazard Class: ORM-E US Dot Description: WASTE ACID LIQUID NOS

Database(s)

EDR ID Number **EPA ID Number**

ANCO COIL CORP (Continued)

No of Containers:	030
Container Type:	DM
Quantity:	1650
Weight/Volume:	G
Additional Description:	Y
Handling Code:	S01
Date Record Was Last Modified:	2004-04-27 00:00:00
DEO Who Last Modified Record:	IG
EPA Waste Code:	D002
Recycled Waste?:	False
Date Record Was Last Modified:	2004-04-27 00:00:00

Detail:

Waste: Year:

UNNA:

Year:

EPA ID:

1989 Manifest Id: CTC0221561 CTD018800458 TSDF EPA ID: CTD000845982 SAFETY KLEEN CORP 2-070-01 **TSDF** Name: TSDF Address: 24 BRIXTON ST TSDF City,St,Zip: WEST HARTFORD, CT 06107 TSDF Country: USA **TSDF** Telephone: Not reported Transport Date: 01/09/1989 Transporter EPA ID: ILD051060408 Transporter Name: SAFETY-KLEEN CORP (TRANSPORTER ONLY) Transporter Address: Not reported Transporter City, St, Zip: СТ Transporter Country: USA Transporter Phone: Not reported Trans 2 Date: Not reported Trans 2 EPA ID: Not reported Trans 2 Name: Not reported Trans 2 Address: Not reported Trans 2 City,St,Zip: СТ Trans 2 Country: USA Trans 2 Phone: Not reported 2038711200 Generator Phone: 60 EAST MAIN ST Generator Mailing Addr: Generator Mailing City/State/Zip: 06066 Generator Mailing Country: USA Special Handling: Yes Discrepancies: No Date Shipped: 01/09/1989 Date Received: 01/09/1989 Last modified date: 04/27/2004 Last modified by: IG Not reported Comments: 1989 CTC0221561 Manifest Id: Waste Occurence: 1255 Hazard Class: COMBUSTIBL US Dot Description: WASTE PETROLEUM NAPHTHA LIQUID

Database(s)

EDR ID Number **EPA ID Number**

ANCO COIL CORP (Continued)

No of Containers:	001
Container Type:	DM
Quantity:	45
Weight/Volume:	Р
Additional Description:	Υ
Handling Code:	S02
Date Record Was Last Modified:	2004-04-27 00:00:00
DEO Who Last Modified Record:	IG
EPA Waste Code:	D001
Recycled Waste?:	False
Date Record Was Last Modified:	2004-04-27 00:00:00

Detail:

Waste: Year:

UNNA:

Year:

EPA ID:

1988 Manifest Id: CTC0170075 CTD018800458 TSDF EPA ID: CTD072138969 **TSDF** Name: ENVIRONMENTAL WASTE RESOURCES INC TSDF Address: 130 FREIGHT ST TSDF City,St,Zip: WATERBURY, CT 06702 TSDF Country: USA **TSDF** Telephone: Not reported Transport Date: 12/19/1988 Transporter EPA ID: CTD072138969 Transporter Name: ENVIRONMENTAL WASTE RESOURCES INC Transporter Address: Not reported Transporter City, St, Zip: СТ Transporter Country: USA Transporter Phone: Not reported Trans 2 Date: Not reported Trans 2 EPA ID: Not reported Trans 2 Name: Not reported Trans 2 Address: Not reported Trans 2 City,St,Zip: СТ Trans 2 Country: USA Trans 2 Phone: Not reported 2038711200 Generator Phone: 60 EAST MAIN ST Generator Mailing Addr: Generator Mailing City/State/Zip: 06066 Generator Mailing Country: USA Special Handling: Yes Discrepancies: Yes Date Shipped: 12/19/1988 Date Received: 12/20/1988 Last modified date: 04/27/2004 Last modified by: IG Comments: Not reported 1988 CTC0170075 Manifest Id: Waste Occurence: 9189 Hazard Class: ORM-E US Dot Description: HAZARDOUS WASTE LIQUID, NOS

Database(s)

EDR ID Number **EPA ID Number**

ANCO COIL CORP (Continued)

No of Containers:	001
Container Type:	TT
Quantity:	715
Weight/Volume:	G
Additional Description:	Y
Handling Code:	T01
Date Record Was Last Modified:	2004-04-27 00:00:00
DEO Who Last Modified Record:	IG
EPA Waste Code:	D007
Recycled Waste?:	False
Date Record Was Last Modified:	2004-04-27 00:00:00

Detail:

Waste: Year:

UNNA:

Year:

EPA ID:

1987 Manifest Id: CTB0068896 CTD018800458 TSDF EPA ID: CTD072138969 **TSDF** Name: ENVIRONMENTAL WASTE RESOURCES INC TSDF Address: 130 FREIGHT ST TSDF City,St,Zip: WATERBURY, CT 06702 TSDF Country: USA **TSDF** Telephone: Not reported Transport Date: 07/01/1987 Transporter EPA ID: CTD072138969 Transporter Name: ENVIRONMENTAL WASTE RESOURCES INC Transporter Address: Not reported Transporter City, St, Zip: СТ Transporter Country: USA Transporter Phone: Not reported Trans 2 Date: Not reported Trans 2 EPA ID: Not reported Trans 2 Name: Not reported Trans 2 Address: Not reported Trans 2 City,St,Zip: СТ Trans 2 Country: USA Trans 2 Phone: Not reported 2038711200 Generator Phone: 60 EAST MAIN ST Generator Mailing Addr: Generator Mailing City/State/Zip: 06066 Generator Mailing Country: USA Special Handling: Yes Discrepancies: No Date Shipped: 07/01/1987 Date Received: 07/01/1987 Last modified date: 04/27/2004 Last modified by: IG Comments: Not reported 1987 CTB0068896 Manifest Id: Waste Occurence: 9189 Hazard Class: ORM-E US Dot Description: HAZARDOUS WASTE LIQUID, NOS

Database(s)

EDR ID Number **EPA ID Number**

ANCO COIL CORP (Continued)

No of Containers:	004
Container Type:	DM
Quantity:	220
Weight/Volume:	G
Additional Description:	Υ
Handling Code:	S01
Date Record Was Last Modified:	2004-04-27 00:00:00
DEO Who Last Modified Record:	IG
EPA Waste Code:	D008
Recycled Waste?:	False
Date Record Was Last Modified:	2004-04-27 00:00:00

Detail:

Waste: Year:

UNNA:

Year:

1986 Manifest Id: CTB0035254 EPA ID: CTD018800458 TSDF EPA ID: CTD072138969 **TSDF** Name: ENVIRONMENTAL WASTE RESOURCES INC TSDF Address: 130 FREIGHT ST TSDF City,St,Zip: WATERBURY, CT 06702 TSDF Country: USA **TSDF** Telephone: Not reported Transport Date: 11/14/1986 Transporter EPA ID: CTD072138969 Transporter Name: ENVIRONMENTAL WASTE RESCOURCES INC Transporter Address: Not reported Transporter City, St, Zip: СТ Transporter Country: USA Transporter Phone: Not reported Trans 2 Date: Not reported Trans 2 EPA ID: Not reported Trans 2 Name: Not reported Trans 2 Address: Not reported Trans 2 City,St,Zip: СТ Trans 2 Country: USA Trans 2 Phone: Not reported 2038711200 Generator Phone: 60 EAST MAIN ST Generator Mailing Addr: Generator Mailing City/State/Zip: 06066 Generator Mailing Country: USA Special Handling: Yes Discrepancies: No Date Shipped: 11/14/1986 Date Received: 11/14/1986 Last modified date: 04/27/2004 Last modified by: IG Comments: Not reported 1986 CTB0035254 Manifest Id: Waste Occurence: 9189 Hazard Class: ORM-E US Dot Description: HAZARDOUS WASTE LIQUID, NOS

I46

MAP FINDINGS

Database(s)

US BROWNFIELDS

EDR ID Number EPA ID Number

No of Containers:	008
Container Type:	DM
Quantity:	440
Weight/Volume:	G
Additional Description:	Υ
Handling Code:	S01
Date Record Was Last Modified:	2004-04-27 00:00:00
DEO Who Last Modified Record:	IG
EPA Waste Code:	D008
Recycled Waste?:	False
Date Record Was Last Modified:	2004-04-27 00:00:00

AMBERBELLE TEXTILES-DYE AND TREATMENT OF FABRIC PRODUCTION F

S109726113

East 1/4-1/2 0.334 mi.	104 EAST MAIN STREET AND 5 VERNON, CT 06066	BROOKLYN STREET N/A
1765 ft.	Site 1 of 2 in cluster I	
Relative: Higher	US BROWNFIELDS: Recipient name: Grant type:	Capitol Region Council of Governments Assessment
Actual: 496 ft.	Property name: Property #: Parcel size:	AMBERBELLE TEXTILES-DYE AND TREATMENT OF FABRIC PRODUCTION FACILITY Not reported 4.68
	Property Description:	The site has historically been used for textile operations. The site was formerly owned and operated by the Amerbelle Corporation. The

Falcel Size.	4.08
Property Description:	The site has historically been used for textile operations. The site was formerly owned and operated by the Amerbelle Corporation. The mill buildings on site were constructed between 1865 and 1869. The Amerbelle Corporation was in arrears in its sewer payments to the town, and was prepared to close its Vernon operations and bankruptcy in November 2003. To help preserve the business and its 107 jobs for the town, the town enlisted the Hockanum Industrial Development and Venture Corporation HIDVC to work with Amerbelle Corporation to transfer the property. The HIDVC is a non-profit corporation established by the Town of Vernon to take ownership of industrial properties within the town that have closed or are in danger of closing, and assist the town in maintaining productive uses of such sites. The site is currently owned by the HIDVC. The site is comprised of a northern and southern parcel. The 1.5 acre northern parcel is occupied by an approximately 42,700 square-foot mill complex. The northern parcel mill complex currently houses solvent and latex-based textile coating operations, the companys industrial boiler systems, and storage areas. In addition to these operations, these latter buildings also house a Quality Control laboratory, various administrative offices, and the operations of Challenge Sailcloth, a tenant at the site. The 2.7-acre southern parcel is occupied by an approximately 54,500 square-foot two-story brick building, which currently houses textile dyeing and finishing operations.
Latitude:	41.86906
Longitude:	-72.44190
HCM label:	Address Matching-House Number
Map scale:	1:24000
Point of reference: Datum:	Entrance Point of a Facility or Station
ACRES property ID:	World Geodetic System of 1984 11395
Start date:	Not reported
Completed date:	Not reported

Map ID Direction Distance Elevation Site MAP FINDINGS

EDR ID Number Database(s) EPA ID Number

Acres cleaned up:	Not reported	
Cleanup funding:	Not reported	
Cleanup funding source:	Not reported	
Assessment funding:	50341	
Assessment funding source:	US EPA - Brownfields Assessment Cooperative Agreement	
Redevelopment funding:	Not reported	
Redev. funding source:	Not reported	
Redev. funding entity name:	Not reported	
Redevelopment start date:	Not reported	
Assessment funding entity:	EPA	
Cleanup funding entity:	Not reported	
Grant type:	Н	
Accomplishment type:	Phase II Environmental Assessment	
Accomplishment count:	0	
Cooperative agreement #:	97179301	
Ownership entity:	Private	
Current owner:	Hockanum Industrial Development and Venture Corp.	
Did owner change:	N	
Cleanup required:	Unknown	
Video available:	No	
Photo available:	No	
Institutional controls required:	U	
IC Category proprietary controls:	Not reported	
IC cat. info. devices:	Not reported	
IC cat. gov. controls:	Not reported	
IC cat. enforcement permit tools:	Not reported	
IC in place date:	Not reported	
IC in place:	Not reported	
State/tribal program date:	Not reported	
State/tribal program ID:	Not reported	
State/tribal NFA date:	Not reported	
Air contaminated:	Not reported	
Air cleaned:	Not reported	
Asbestos found:	Not reported	
Asbestos cleaned:	Not reported	
Controled substance found:	Not reported	
Controled substance cleaned:	Not reported	
Drinking water affected:	Not reported	
Drinking water cleaned:	Not reported	
Groundwater affected:	Y	
Groundwater cleaned:	Not reported	
Lead contaminant found:	Y	
Lead cleaned up:	Not reported	
No media affected:	Not reported	
Unknown media affected:	Not reported	
Other cleaned up:	Not reported	
Other metals found:	Not reported	
Other metals cleaned:	Not reported	
Other contaminants found:	Not reported	
Other contaminants found description:	Not reported	
PAHs found:	Y	
PAHs cleaned up:	Not reported	
PCBs found:	Not reported	
PCBs cleaned up:	Not reported Y	
Petro products found:		
Petro products cleaned:	Not reported	
Sediments found:	Not reported	

EDR ID Number EPA ID Number

Database(s)

AMBERBELLE TEXTILES-DYE AND TREATMENT OF FABRIC PRODUCTION F (Continued) 1009309726 Sediments cleaned: Not reported Soil affected: Υ Soil cleaned up: Not reported Surface water cleaned: Not reported VOCs found: Y VOCs cleaned: Not reported Cleanup other description: Not reported Num. of cleanup and re-dev. jobs: Not reported Past use greenspace acreage: Not reported Past use residential acreage: Not reported Not reported Past use commercial acreage: Past use industrial acreage: 4.68 Future use greenspace acreage: Not reported Future use residential acreage: Not reported Future use commercial acreage: Not reported Future use industrial acreage: Not reported Not reported Greenspace acreage and type: Superfund Fed. landowner flag: Ν Arsenic cleaned up: Not reported Cadmium cleaned up: Not reported Chromium cleaned up: Not reported Copper cleaned up: Not reported Iron cleaned up: Not reported mercury cleaned up: Not reported nickel cleaned up: Not reported Not reported No clean up: Pesticides cleaned up: Not reported Selenium cleaned up: Not reported SVOCs cleaned up: Not reported Not reported Unknown clean up: Arsenic contaminant found: Not reported Cadmium contaminant found: Not reported Chromium contaminant found: Not reported Copper contaminant found: Not reported Not reported Iron contaminant found: Not reported Mercury contaminant found: Nickel contaminant found: Not reported No contaminant found: Not reported Pesticides contaminant found: Not reported Selenium contaminant found: Not reported Not reported SVOCs contaminant found: Not reported Unknown contaminant found: Future Use: Multistory Not reported Not reported Media affected Bluiding Material: Media affected indoor air: Not reported Building material media cleaned up: Not reported Indoor air media cleaned up: Not reported Unknown media cleaned up: Not reported Past Use: Multistory Not reported Recipient name: R1 TBA (STAG Funded) Grant type: TBA AMBERBELLE TEXTILES-DYE AND TREATMENT OF FABRIC PRODUCTION FACILITY Property name: Property #: Not reported Parcel size: 4.68 The site has historically been used for textile operations. The site Property Description: was formerly owned and operated by the Amerbelle Corporation. The

Latitude: Longitude:

HCM label:

Map scale:

Start date:

Datum:

Point of reference:

ACRES property ID:

Completed date:

Acres cleaned up:

Cleanup funding:

Cleanup funding source:

Redevelopment funding:

Redev. funding source:

Cleanup funding entity:

Accomplishment type:

Ownership entity:

Did owner change:

Cleanup required:

IC cat. info. devices:

IC cat. gov. controls:

Video available:

Photo available:

Current owner:

Accomplishment count:

Cooperative agreement #:

Institutional controls required:

Grant type:

Assessment funding source:

Redev. funding entity name:

Redevelopment start date:

Assessment funding entity:

Assessment funding:

MAP FINDINGS

EDR ID Number **EPA ID Number** Database(s)

AMBERBELLE TEXTILES-DYE AND TREATMENT OF FABRIC PRODUCTION F (Continued)

1009309726

mill buildings on site were constructed between 1865 and 1869. The Amerbelle Corporation was in arrears in its sewer payments to the town, and was prepared to close its Vernon operations and bankruptcy in November 2003. To help preserve the business and its 107 jobs for the town, the town enlisted the Hockanum Industrial Development and Venture Corporation HIDVC to work with Amerbelle Corporation to transfer the property. The HIDVC is a non-profit corporation established by the Town of Vernon to take ownership of industrial properties within the town that have closed or are in danger of closing, and assist the town in maintaining productive uses of such sites. The site is currently owned by the HIDVC. The site is comprised of a northern and southern parcel. The 1.5 acre northern parcel is occupied by an approximately 42,700 square-foot mill complex. The northern parcel mill complex currently houses solvent and latex-based textile coating operations, the companys industrial boiler systems, and storage areas. In addition to these operations, these latter buildings also house a Quality Control laboratory, various administrative offices, and the operations of Challenge Sailcloth, a tenant at the site. The 2.7-acre southern parcel is occupied by an approximately 54,500 square-foot two-story brick building, which currently houses textile dyeing and finishing operations. 41.86906 -72.44190 Address Matching-House Number 1:24000 Entrance Point of a Facility or Station World Geodetic System of 1984 11395 Not reported Not reported Not reported Not reported Not reported 95000 US EPA - TBA Funding Not reported Not reported Not reported Not reported EPA Not reported н Phase II Environmental Assessment 0 n/a Private Hockanum Industrial Development and Venture Corp. N Unknown No No U IC Category proprietary controls: Not reported Not reported Not reported IC cat. enforcement permit tools: Not reported

EDR ID Number EPA ID Number

Database(s)

AMBERBELLE TEXTILES-DYE AND TREATMENT OF FABRIC PRODUCTION F (Continued)

AMBERBELLE TEXTILES-DYE AND TR	EATMENT OF FABRIC PRODUCTION F (Continued)) 1009309726
IC in place date:	Not reported	
IC in place:	Not reported	
State/tribal program date:	Not reported	
State/tribal program ID:	Not reported	
State/tribal NFA date:	Not reported	
Air contaminated:	Not reported	
Air cleaned:	Not reported	
Asbestos found:	Not reported	
Asbestos cleaned:	Not reported	
Controled substance found:	Not reported	
Controled substance cleaned:	Not reported	
Drinking water affected:	Not reported	
Drinking water cleaned:	Not reported	
Groundwater affected:	Y	
Groundwater cleaned:	Not reported	
Lead contaminant found:	Y	
Lead cleaned up:	Not reported	
No media affected:	Not reported	
Unknown media affected:	Not reported	
Other cleaned up:	Not reported	
Other metals found: Other metals cleaned:	Not reported	
Other contaminants found:	Not reported	
Other contaminants found. Other contams found description:	Not reported Not reported	
PAHs found:	Y	
PAHs cleaned up:	Not reported	
PCBs found:	Not reported	
PCBs cleaned up:	Not reported	
Petro products found:	Y	
Petro products cleaned:	Not reported	
Sediments found:	Not reported	
Sediments cleaned:	Not reported	
Soil affected:	Y	
Soil cleaned up:	Not reported	
Surface water cleaned:	Not reported	
VOCs found:	Y	
VOCs cleaned:	Not reported	
Cleanup other description:	Not reported	
Num. of cleanup and re-dev. jobs:	Not reported	
Past use greenspace acreage:	Not reported	
Past use residential acreage:	Not reported	
Past use commercial acreage:	Not reported	
Past use industrial acreage:	4.68	
Future use greenspace acreage:	Not reported	
Future use residential acreage: Future use commercial acreage:	Not reported	
Future use industrial acreage:	Not reported	
Greenspace acreage and type:	Not reported Not reported	
Superfund Fed. landowner flag:	N	
Arsenic cleaned up:	Not reported	
Cadmium cleaned up:	Not reported	
Chromium cleaned up:	Not reported	
Copper cleaned up:	Not reported	
Iron cleaned up:	Not reported	
mercury cleaned up:	Not reported	
nickel cleaned up:	Not reported	
No clean up:	Not reported	

EDR ID Number Database(s) EPA ID Number

Pesticides cleaned up:	Not reported
Selenium cleaned up:	Not reported
SVOCs cleaned up:	Not reported
Unknown clean up:	Not reported
Arsenic contaminant found:	Not reported
Cadmium contaminant found:	Not reported
Chromium contaminant found:	Not reported
Copper contaminant found:	Not reported
Iron contaminant found:	Not reported
Mercury contaminant found:	Not reported
Nickel contaminant found:	Not reported
No contaminant found:	Not reported
Pesticides contaminant found:	Not reported
Selenium contaminant found:	Not reported
SVOCs contaminant found:	Not reported
Unknown contaminant found:	Not reported
Future Use: Multistory	Not reported
Media affected Bluiding Material:	Not reported
Media affected indoor air:	Not reported
Building material media cleaned up:	Not reported
Indoor air media cleaned up:	Not reported
Unknown media cleaned up:	Not reported
Past Use: Multistory	Not reported
Recipient name:	Capitol Region Council of Governments
Grant type:	Assessment
Property name:	AMBERBELLE TEXTILES-DYE AND TREATMENT OF FABRIC PRODUCTION FAC
Property #:	Not reported
Parcel size:	4.68
Property Description:	The site has historically been used for textile operations. The site
	was formerly owned and operated by the Amerbelle Corporation. The
	mill buildings on site were constructed between 1865 and 1869. The
	Amerbelle Corporation was in arrears in its sewer payments to the
	town, and was prepared to close its Vernon operations and bankruptcy
	in November 2003. To help preserve the business and its 107 jobs for
	the town, the town enlisted the Hockanum Industrial Development and
	Venture Corporation HIDVC to work with Amerbelle Corporation to
	transfer the property. The HIDVC is a non-profit corporation
	established by the Town of Vernon to take ownership of industrial
	properties within the town that have closed or are in danger of
	closing, and assist the town in maintaining productive uses of such
	sites. The site is currently owned by the HIDVC. The site is
	comprised of a northern and southern parcel. The 1.5 acre northern
	parcel is occupied by an approximately 42,700 square-foot mill
	complex. The northern parcel mill complex currently houses solvent
	and latex-based textile coating operations, the companys industrial
	boiler systems, and storage areas. In addition to these operations,
	these latter buildings also house a Quality Control laboratory,
	various administrative offices, and the operations of Challenge
	Sailcloth, a tenant at the site. The 2.7-acre southern parcel is
	occupied by an approximately 54,500 square-foot two-story brick
	building, which currently houses textile dyeing and finishing
1. 22. 1	operations.
Latitude:	41.86906
Longitude:	-72.44190
Longitude:	
HCM label: Map scale:	Address Matching-House Number 1:24000

EDR ID Number Database(s) EPA ID Number

AMBERBELLE TEXTILES-DYE AND TREATMENT OF FABRIC PRODUCTION F (Continued)

1009309726

Point of reference: Entrance Point of a Facility or Station World Geodetic System of 1984 Datum: ACRES property ID: 11395 Start date: Not reported Completed date: Not reported Not reported Acres cleaned up: Cleanup funding: Not reported Not reported Cleanup funding source: Assessment funding: 9601 Assessment funding source: US EPA - Brownfields Assessment Cooperative Agreement Redevelopment funding: Not reported Redev. funding source: Not reported Redev. funding entity name: Not reported Redevelopment start date: Not reported Assessment funding entity: EPA Cleanup funding entity: Not reported Grant type: н Accomplishment type: Phase II Environmental Assessment Accomplishment count: 1 97133201 Cooperative agreement #: Ownership entity: Private Current owner: Hockanum Industrial Development and Venture Corp. Did owner change: Ν Cleanup required: Unknown Video available: No Photo available: No Institutional controls required: U IC Category proprietary controls: Not reported IC cat. info. devices: Not reported Not reported IC cat. gov. controls: IC cat. enforcement permit tools: Not reported IC in place date: Not reported IC in place: Not reported State/tribal program date: Not reported Not reported State/tribal program ID: State/tribal NFA date: Not reported Air contaminated: Not reported Air cleaned: Not reported Asbestos found: Not reported Asbestos cleaned: Not reported Not reported Controled substance found: Not reported Controled substance cleaned: Drinking water affected: Not reported Drinking water cleaned: Not reported Groundwater affected: γ Groundwater cleaned: Not reported Lead contaminant found: Y Lead cleaned up: Not reported No media affected: Not reported Not reported Unknown media affected: Other cleaned up: Not reported Other metals found: Not reported Other metals cleaned: Not reported Other contaminants found: Not reported Not reported Other contams found description: PAHs found: Y PAHs cleaned up: Not reported

EDR ID Number EPA ID Number

Database(s)

PCBs found:	Not reported
PCBs cleaned up:	Not reported
Petro products found:	Y
Petro products cleaned:	Not reported
Sediments found:	Not reported
Sediments cleaned:	Not reported
Soil affected:	Y
Soil cleaned up:	Not reported
Surface water cleaned:	Not reported
VOCs found:	Y
VOCs cleaned:	Not reported
Cleanup other description:	Not reported
Num. of cleanup and re-dev. jobs:	Not reported
Past use greenspace acreage:	Not reported
Past use residential acreage:	Not reported
Past use commercial acreage:	Not reported
Past use industrial acreage:	4.68
Future use greenspace acreage:	Not reported
Future use residential acreage:	Not reported
Future use commercial acreage:	Not reported
Future use industrial acreage:	Not reported
Greenspace acreage and type: Superfund Fed. landowner flag:	Not reported N
Arsenic cleaned up:	
Cadmium cleaned up:	Not reported Not reported
Cadmium cleaned up: Chromium cleaned up:	Not reported
Copper cleaned up:	Not reported
Iron cleaned up:	Not reported
mercury cleaned up:	Not reported
nickel cleaned up:	Not reported
No clean up:	Not reported
Pesticides cleaned up:	Not reported
Selenium cleaned up:	Not reported
SVOCs cleaned up:	Not reported
Unknown clean up:	Not reported
Arsenic contaminant found:	Not reported
Cadmium contaminant found:	Not reported
Chromium contaminant found:	Not reported
Copper contaminant found:	Not reported
Iron contaminant found:	Not reported
Mercury contaminant found:	Not reported
Nickel contaminant found:	Not reported
No contaminant found:	Not reported
Pesticides contaminant found:	Not reported
Selenium contaminant found:	Not reported
SVOCs contaminant found:	Not reported
Unknown contaminant found:	Not reported
Future Use: Multistory	Not reported
Media affected Bluiding Material:	Not reported
Media affected indoor air:	Not reported
Building material media cleaned up:	Not reported
Indoor air media cleaned up:	Not reported
I Inknown madia alaanad wax	Not reported
Unknown media cleaned up:	
Past Use: Multistory	Not reported
•	Not reported R1 TBA (STAG Funded)

EDR ID Number Database(s) EPA ID Number

Property name:	AMBERBELLE TEXTILES-DYE AND TREATMENT OF FABRIC PRODUCTIO	N FACI
Property #:	Not reported	
Parcel size:	4.68	
Property Description:	The site has historically been used for textile operations. The site	
	was formerly owned and operated by the Amerbelle Corporation. The	
	mill buildings on site were constructed between 1865 and 1869. The	
	Amerbelle Corporation was in arrears in its sewer payments to the	
	town, and was prepared to close its Vernon operations and bankruptcy	
	in November 2003. To help preserve the business and its 107 jobs for	
	the town, the town enlisted the Hockanum Industrial Development and	
	Venture Corporation HIDVC to work with Amerbelle Corporation to	
	transfer the property. The HIDVC is a non-profit corporation	
	established by the Town of Vernon to take ownership of industrial	
	properties within the town that have closed or are in danger of	
	closing, and assist the town in maintaining productive uses of such	
	sites. The site is currently owned by the HIDVC. The site is	
	comprised of a northern and southern parcel. The 1.5 acre northern	
	parcel is occupied by an approximately 42,700 square-foot mill	
	complex. The northern parcel mill complex currently houses solvent	
	and latex-based textile coating operations, the companys industrial	
	boiler systems, and storage areas. In addition to these operations,	
	these latter buildings also house a Quality Control laboratory,	
	various administrative offices, and the operations of Challenge	
	Sailcloth, a tenant at the site. The 2.7-acre southern parcel is	
	occupied by an approximately 54,500 square-foot two-story brick	
	building, which currently houses textile dyeing and finishing	
La Photo .	operations.	
Latitude:	41.86906	
Longitude:	-72.44190	
HCM label: Map scale:	Address Matching-House Number 1:24000	
Point of reference:	Entrance Point of a Facility or Station	
Datum:	World Geodetic System of 1984	
ACRES property ID:	11395	
Start date:	Not reported	
Completed date:	Not reported	
Acres cleaned up:	Not reported	
Cleanup funding:	Not reported	
Cleanup funding source:	Not reported	
Assessment funding:	5000	
Assessment funding source:	US EPA - TBA Funding	
Redevelopment funding:	Not reported	
Redev. funding source:	Not reported	
Redev. funding entity name:	Not reported	
Redevelopment start date:	Not reported	
Assessment funding entity:	EPA	
Cleanup funding entity:	Not reported	
Grant type:	Н	
Accomplishment type:	Phase I Environmental Assessment	
Accomplishment count:	0	
Cooperative agreement #:	n/a	
Ownership entity:	Private	
Current owner:	Hockanum Industrial Development and Venture Corp.	
Did owner change:	N	
Cleanup required:	Unknown	
Video available:	No	
Photo available:	No	

Map ID Direction Distance Elevation Site MAP FINDINGS

EDR ID Number EPA ID Number

Database(s)

Institutional controls required:	U	
IC Category proprietary controls:	Not reported	
IC cat. info. devices:	Not reported	
IC cat. gov. controls:	Not reported	
IC cat. enforcement permit tools:	Not reported	
IC in place date:	Not reported	
IC in place:	Not reported	
State/tribal program date:	Not reported	
State/tribal program ID:	Not reported	
State/tribal NFA date:	Not reported	
Air contaminated:	Not reported	
Air cleaned:	Not reported	
Asbestos found:	Not reported	
Asbestos cleaned:	Not reported	
Controled substance found:	Not reported	
Controled substance cleaned:	Not reported	
	•	
Drinking water affected:	Not reported	
Drinking water cleaned: Groundwater affected:	Not reported Y	
Groundwater cleaned:	Not reported	
Lead contaminant found:	Y Not reported	
Lead cleaned up:	Not reported	
No media affected:	Not reported	
Unknown media affected:	Not reported	
Other cleaned up:	Not reported	
Other metals found:	Not reported	
Other metals cleaned:	Not reported	
Other contaminants found:	Not reported	
Other contams found description:	Not reported	
PAHs found:	Ŷ	
PAHs cleaned up:	Not reported	
PCBs found:	Not reported	
PCBs cleaned up:	Not reported	
Petro products found:	Y	
Petro products cleaned:	Not reported	
Sediments found:	Not reported	
Sediments cleaned:	Not reported	
Soil affected:	Y	
Soil cleaned up:	Not reported	
Surface water cleaned:	Not reported	
VOCs found:	Y	
VOCs cleaned:	Not reported	
Cleanup other description:	Not reported	
Num. of cleanup and re-dev. jobs:	Not reported	
Past use greenspace acreage:	Not reported	
Past use residential acreage:	Not reported	
Past use commercial acreage:	Not reported	
Past use industrial acreage:	4.68	
Future use greenspace acreage:	Not reported	
Future use residential acreage:	Not reported	
Future use commercial acreage:	Not reported	
Future use industrial acreage:	Not reported	
Greenspace acreage and type:	Not reported	
Superfund Fed. landowner flag:	N	
Arsenic cleaned up:	Not reported	
Cadmium cleaned up:	Not reported	
ouumum oloanou up.	Hot reported	

Copper cleaned up:

Unknown contaminant found:

Media affected Bluiding Material:

Building material media cleaned up: Not reported

Future Use: Multistory

Past Use: Multistory

Media affected indoor air:

Indoor air media cleaned up:

Unknown media cleaned up:

MAP FINDINGS

EDR ID Number Database(s) **EPA ID Number**

1009309726

Not reported Iron cleaned up: mercury cleaned up: Not reported nickel cleaned up: Not reported No clean up: Not reported Not reported Pesticides cleaned up: Not reported Selenium cleaned up: SVOCs cleaned up: Not reported Unknown clean up: Not reported Arsenic contaminant found: Not reported Not reported Cadmium contaminant found: Not reported Chromium contaminant found: Copper contaminant found: Not reported Iron contaminant found: Not reported Mercury contaminant found: Not reported Nickel contaminant found: Not reported Not reported No contaminant found: Pesticides contaminant found: Not reported Selenium contaminant found: Not reported SVOCs contaminant found: Not reported

AMBERBELLE TEXTILES-DYE AND TREATMENT OF FABRIC PRODUCTION F (Continued)

Not reported

47	GRISTMILL PROPERTY
WSW	150-200 WEST MAIN STREET

1/4-1/2
0.341 mi.
1801 ft.

VERNON, CT

Relative:	Site Discovery and Assessment: Facility ID:	780
Lower	Rem Master ID:	224
Actual: 315 ft.	PTP Id: WPC Number: Postal District: Latitude: Longitude: Lat/Long Determined By: Ground Water Quality Classification: Surface Water Quality Classification: Waste Type: Disposal: Sample Data Available: Updated By:	Not reported Not reported Not reported Not reported Not reported Not reported Not reported Not reported Not reported False Not reported
	Update By: Update Program: Updated: Date Created: Duplicate: SDA Federal: EPA CERCLIS Id: Number EPA RCRIS Id:	Not reported Not reported Not reported False Not reported Not reported

CT SDADB S104255271 N/A

Database(s)

EDR ID Number EPA ID Number

S104255271

GRISTMILL PROPERTY (Continued)

Site on EPA's CERCLIS: Site Archived from CERCLIS: Archive Date: EPA's Removal at Site: Deferred to another EPA Program: EPA Env Priority Initiative Site: Federal Facility: Site on EPA's National Priority List: Part of an NPL site: RCRA Generator Status: RCRA Permit Status:	Not reported Not reported
SDA Referral: Referral Id: Source of referral: Date Received: Staff Assigned: Remediation Program: Date dt_assigned: Remediation Complete Approved DEP/Verified by LEP: Outcome:	737 PTP 3/6/1990 Not reported Not reported Not reported
SDA Remedial: Remedial Id: PTP Id: Remediation Program: Remediation Program Entered: Staff Assigned: Remediation Program: Date dt_assign: Project Phase: Order issued: Order Number: Date order issued: Remedial Investigation Start: Remedial Investigation Completed: Remedial Design Start: Remedial Design complet: Remedial Action Start: Remedial Action Completed: Date Oper/ maintenance Started: GW monitoring: Remediation complete Approved DEP/Verified by LEP:	Not reported Not reported
SDA Orders: Order Id: Order Number: Date order issued: Staff Assigned: Type of Order: Order Respondent: Admin Appeal Date: Date of Admin Appeal Ruling: Date of Admin Appeal Ruling: Date of Admin Appeal Ruling: Date of Final Order: Date of Final Order: Date of Court Appeal: Date of Court Ruling: Date of Court Ruling: Date Order Modified:	Not reported Not reported

Database(s)

EDR ID Number EPA ID Number

S104255271

GRISTMILL PROPERTY (Continued)

Date Referred to AG: Judgement: Date of AGR judgement: Penalty assessed: Order Complete: In compliance: Comments:

Not repor	ted
Not repor	ted

CT LUST S109738026 CT MANIFEST N/A

J48 NNW 1/4-1/2 0.359 mi.	FINE LINE AUTO 17 FLORENCE AVENUE ELLINGTON, CT 06029	
1895 ft.	Site 1 of 2 in cluster J	
0.359 mi.		206 9587 28232 Lust Completed Not reported True False
	UST Site Id: Cost Recovery Spill Case #: Old SITS Number: Case Log Id: Monthly Report Id: UST Owner Id: LUST Owner Id: UST Event Id: Contact Info: Contact EMail: Site Contact City,St,Zip: 2nd Contact EMail: 2nd Contact EMail: 2nd Contact Address: 2nd Contact Address 2: 2nd Contact City,St,Zip: 2nd Contact City 2: 2nd Contact City 2: 2nd Contact Fax Number: 2nd Contact Fax Number: 2nd Contact Type: Facility City Num: Site Contact: Site Contact Address:	Not reported Not reported Not reported Not reported 0 5718 Not reported 205 Not reported Not reported UNKNOWN Not reported Not reported

Database(s)

EDR ID Number **EPA ID Number**

FINE LINE AUTO (Continued)

Site Contact Add 2: Not reported Site Contact City 2: Not reported Site Contact Phone: Not reported Site Contact Fax: Not reported Site Contact Type: Not reported Department Contact 1: Not reported **Department Contact 2:** Not reported Referral Source: Not reported Offsite Source: False Date Referred: Not reported Emergency: False Private Heating Fuel: False **Commercial Heating Fuel:** False Commercial HF < 2100 Gal .: False Commercial HF > 2100 Gal .: False Commercial HF - Size Unk: False No LUST Site: False Cost Recvry Prgm Candidate: False OCSRD Complete: False Follow Up Flag: False Alternate Water Supply: False Relocation: False Responsible Party: False Responsible EMail: Not reported Resp Party Name: **Resp Party Address:** Resp Party City, St, Zip: Resp Party Town Number: 146 Resp Party Phone: 2038751932 Not reported Resp Party Fax: Resp Party Name 2: Not reported Resp Party Address 2: Not reported Resp Party Phone 2: Not reported Investigator Id: 20 Follow Update: Not reported Area Lextent: Not reported Annual Precipitation: Not reported Affected Population: Not reported **Population Setting:** Not reported Ground Water Direction: Not reported Ground Water Gradient: Not reported Not reported Hydro Basin: Drastic: Not reported Geo Setting: Not reported Ground Water Classification: Not reported Receptor: Not reported Ground Water Flow Direction: Not reported Ground Water Depth: Not reported Areas Of Concern: Not reported Free Product Inches: Not reported Fund Date: Not reported Fund Planned: No Fund Obligated: No Fund Outlayed: No Fund Judgment: No No Fund Recovered: Cellar Borings: False

Robert Juliano 321 Talcottville Road Vernon, CT 060664054

Database(s)

EDR ID Number **EPA ID Number**

FINE LINE AUTO (Continued)

Install Micro Wells: False Ground Water Sample: False Soil Sample: False Soil Gas: False Site Inspect: False Soil Excavate: False Geo Probe: False Survey: False Potable Well Sample: False Sample MWS: False Ground Water Gauging: False Soil Venting: False Active: False NOV Action: None NOV Issued: Not reported NOV Due: Not reported NOV Received: Not reported NOV Closed: Not reported NOV Disc Date: Not reported NOV Issued Date: Not reported NOV Compliance Sched: Not reported NOV Admin Order: Not reported NOV Referred To Ag: Not reported Stop All NOV Actions: False Release Invest Rpt: False DEP App Letter 1: False Correct Action Plan: False DEP App Letter 2: False Rem Sys Install: False Rem Sys Install Date: Not reported Closure Date: Not reported Rem Sys Monitoring Rpt: False Qrtly Gwater Mon Rpts: False Closure Req Rpt: False DEP Closure Letter: False Referred To: Not reported No Wells: Not reported Lph Wells: Not reported Allison Forrest/AForrest User Stamp: Date Stamp: 02/29/2012 Correspondence: Newland Sanitary Laboratory, Bloomfield CT (1/19/89) are located in file. **Environmental Impact:** Not reported FollowUp: Not reported GW Comments: Not reported Not reported Location Desc: NOV Comments: Not reported Release Desc: Not reported **Running Comments:** Not reported

Not reported

Action: OCSRD Inspectors Report (Matt Williamson) Issued:11/9/1988 Received:1/18/2001Inspectors report states discharge substance WO & paint thinner. He requested a EPA 8010/8020 analysis to be completed. Based on the test results NO RELEASE OCCURED!!! Results from The

S109738026

CT MANIFEST:

Work Performed:

Database(s)

EDR ID Number EPA ID Number

FINE LINE AUTO (Continued)

Detail:	
Year:	1988
Manifest Id:	CTC0213716
EPA ID:	CTP000008469
TSDF EPA ID:	CTD021816889
TSDF LFA ID. TSDF Name:	UNITED INDUSTRIAL SERVICES INC
TSDF Address:	136 GRACEY AVE
TSDF City,St,Zip:	MERIDEN, CT 06450
TSDF Country:	USA
TSDF Telephone: Transport Date:	Not reported
•	11/08/1988 MAD084814126
Transporter EPA ID: Transporter Name:	MAD084814136 FRANKLIN PUMPING SERVICE INC
•	Not reported
Transporter Address:	CT
Transporter City,St,Zip: Transporter Country:	USA
Transporter Phone:	Not reported
Trans 2 Date:	Not reported
Trans 2 EPA ID:	Not reported
Trans 2 Name:	Not reported
Trans 2 Address:	Not reported
Trans 2 City,St,Zip:	CT
Trans 2 Country:	USA
Trans 2 Phone:	Not reported
Generator Phone:	2038751932
Generator Mailing Addr:	17 FLORENCE AVE
Generator Mailing City/State/Zip:	
Generator Mailing Country:	USA
Special Handling:	Yes
Discrepancies:	No
Date Shipped:	11/08/1988
Date Received:	11/08/1988
Last modified date:	04/27/2004
Last modified by:	IG
Comments:	Not reported
Commente.	
Waste:	
Year:	1988
Manifest Id:	CTC0213716
Waste Occurence:	1
UNNA:	1993
Hazard Class:	FLAMMABLE
US Dot Description:	WASTE FLAMMABLE LIQUID, NOS
No of Containers:	001
Container Type:	ТТ
Quantity:	628
Weight/Volume:	G
Additional Description:	Y
Handling Code:	S02
Date Record Was Last Modified:	
DEO Who Last Modified Record:	
EPA Waste Code:	D001
Recycled Waste?:	False
Date Record Was Last Modified:	2004-04-27 00:00:00

Map ID		MAP FINDIN	IGS		
Direction Distance Elevation	Site				EDR ID Number EPA ID Number
				Database(s)	
J49 NW	FINE LINE AUTO FLORENCE AVE.			CT CPCS	S101405484 N/A
1/4-1/2 0.359 mi.	ELLINGTON, CT 06029				
1896 ft.	Site 2 of 2 in cluster J				
Relative: Higher	CPCS: Site Type: Lust Status code:	LUST 4			
Actual:	Lust Status:	Lust Completed (DEP's si	ignificant hazard definiti	on)	
459 ft.	PTP Form:	Not reported			
	Program: Comments:	Not reported Not reported			
	Site Type Definition:	Leaking Underground Sto	arage Tanks Completed		
K50	APOLLO PACKAGING			CT SDADB	1001201499
NE	20 MOUNTIAN ST			CT SPILLS	CTR000004044
1/4-1/2	ROCKVILLE, CT 06066			RCRA NonGen / NLR	
0.361 mi. 1907 ft.	Site 1 of 2 in cluster K			FINDS CT CPCS	
Relative:	Site Discovery and Assessment:				
Higher	Facility ID:		5518		
Actual:	Rem Master ID:		5084		
527 ft.	PTP Id: WPC Number:		0 Not reported		
	Postal District:		Not reported		
	Latitude:		0		
	Longitude:		0 Not reported		
	Lat/Long Determined By: Ground Water Quality Classifi	cation.	Not reported GB		
	Surface Water Quality Classif		A		
	Waste Type:		HYDRO/OIL		
	Disposal:		SPILL/DUMP		
	Sample Data Available: Updated By:		True HAMEL, M.		
	Update Program:		PTP		
	Updated:		4/11/2000		
	Date Created:		Not reported		
	Duplicate:		False		
	SDA Federal: EPA CERCLIS Id:		Not reported		
	Number EPA RCRIS Id:		Not reported		
	Site on EPA's CERCLIS:		Not reported		
	Site Archived from CERCLIS:		Not reported		
	Archive Date: EPA's Removal at Site:		Not reported Not reported		
	Deferred to another EPA Prog	gram:	Not reported		
	EPA Env Priority Initiative Site):	Not reported		
	Federal Facility: Site on EPA's National Priority	/list	Not reported Not reported		
	Part of an NPL site:		Not reported		
	RCRA Generator Status:		Not reported		
	RCRA Permit Status:		Not reported		
	SDA Referral:		5000		
	Referral Id: Source of referral:		5696 PTP		
	Date Received:		2/25/2000		
	Staff Assigned:		HAMEL, M.		

Database(s)

EDR ID Number EPA ID Number

APOLLO PACKAGING (Continued)

Remediation Program: Date dt_assigned: Remediation Complete Approved DEP/Verified by LEP: Outcome:	PTP 2/25/2000 7/10/2000 PTP
SDA Remedial: Remedial Id: PTP Id: Remediation Program: Remediation Program Entered: Staff Assigned: Remediation Program: Date dt_assign: Project Phase: Order Issued: Order Number: Date order issued: Remedial Investigation Start: Remedial Investigation Completed: Remedial Design Start: Remedial Design Start: Remedial Design complet: Remedial Action Start: Remedial Action Start: Remedial Action Completed: Date Oper/ maintenance Started: GW monitoring: Remediation complete Approved DEP/Verified by LEP:	642 0 PTP Not reported HAMEL, M. PTP Not reported 3 False Not reported Not r
SDA Orders: Order Id: Order Number: Date order issued: Staff Assigned: Type of Order: Order Respondent: Admin Appeal Date: Date of Admin Appeal Ruling: Date of Admin Appeal Ruling: Date of Admin Appeal Ruling: Date of Final Order: Date of Court Appeal: Date of Court Appeal: Date of Court Ruling: Date of Court Ruling: Date of Court Ruling: Date Order Modified: Date Referred to AG: Judgement: Date of AGR judgement: Penalty assessed: Order Complete: In compliance: Comments:	Not reported Not reported
SDADB:	Notroponou
SDA Waste: Waste Id: Waste Type: Description:	11 HYDRO/OIL Hydrocarbons and/or Fuel Oil

Database(s)

EDR ID Number EPA ID Number

APOLLO PACKAGING (Continued)

SPILLS: Year of Database:	2001
Case Number:	200102505
Who Took Spill:	
Assigned To:	918 931
•	04/19/2001
Report Date: Report Time:	
Date Release:	08:57:23 04/04/2001
Time Responded:	
	Not reported VERNON DEPT OF HEALTH
Reported By: Phone:	860 8721501
Representing: Terminated:	Self YES
Recovd (Total):	0
	0
Total (Water): Facility Status:	Closed
Continuous Spill:	False
Released Substan	
Qty: Emergency Measu	0 (Gallons) Ire: REPT'D BY VERNON HEALTH DEPT. TO BE OIL LEAKING FROM A REFRIGERATED
Emergency weas	TRAILER PARKED IN PARKING LOT OF THE ABOVE ADDRESS AND FLOWING TOWARD
	SURFACE WATER DRAIN 20' AWAY.
Water Body:	NA
Discharger:	L&B REALTY LLC
Telephone:	Not reported
Responsible Party	
RP Address 1:	62 CARROLL AVE
RP City,St,Zip:	BRIDGEPORT, CT 06602
Historic:	False
Waterbody:	False
Time Stamp:	2003-06-27 12:31:38
Sr Inspector:	LECLERC, KEN
At Inspector:	Coss, Brian
User Stamp:	Not reported
Comments:	Not reported
	DEP
0,	Not reported
	BUREAU OF WASTE MANAGEMENT
	OIL AND CHEMICAL SPILL RESPONSE
	Other
	LOCAL HEALTH DEPT.
	Not reported
	Not reported
	Other
Other Cause:	UNKNOWN
Media ID:	Ground Surface
Other Media:	Not reported
Class ID:	Commercial
Other Class:	Not reported
Release Type:	petroleum
Other Release:	Not reported
RCRA NonGen / NLF	2
	d by agency:01/10/2002
Facility name:	APOLLO PACKAGING
Facility address:	20 MOUNTIAN ST
-	

Database(s)

EDR ID Number EPA ID Number

APOLLO PACKAGING (Continued)

EPA ID: Mailing address: Contact: Contact address: Contact country: Contact telephone: Contact telephone: Contact email: EPA Region: Land type: Classification: Description:	ROCKVILLE, CT 06066 CTR00004044 UNUIN AVE BRIDGEPORT, CT 06607 ROBERT SMITH 20 MOUNTIAN ST ROCKVILLE, CT 06066 US (860) 872-8359 Not reported 01 Private Non-Generator Handler: Non-Generators do not presently generate hazardous waste
Owner/Operator Summary:	LEONARD KLEINMAN
Owner/operator name:	C O 20 MOUNTAIN ST
Owner/operator address:	ROCKVILLE, CT 06066
Owner/operator country:	Not reported
Owner/operator telephone:	(860) 872-8359
Legal status:	Private
Owner/Operator Type:	Owner
Owner/Op start date:	Not reported
Owner/Op end date:	Not reported
Handler Activities Summary: U.S. importer of hazardous wa Mixed waste (haz. and radioar Recycler of hazardous waste: Transporter of hazardous wass Treater, storer or disposer of H Underground injection activity On-site burner exemption: Furnace exemption: Used oil fuel burner: Used oil fuel burner: Used oil processor: User oil refiner: Used oil fuel marketer to burn Used oil fuel marketer to burn Used oil fuel marketer to burn Used oil specification marketer Used oil transfer facility: Used oil transporter:	ctive): No No ste: No HW: No : No No No No No No No No
. Waste code:	D001
. Waste name:	IGNITABLE WASTE
. Waste code:	D006
. Waste name:	CADMIUM
. Waste code:	D018
. Waste name:	BENZENE
Historical Generators: Date form received by agency Site name: Classification:	r: 04/14/1997 APOLLO PACKAGING Small Quantity Generator

Database(s)

EDR ID Number EPA ID Number

APOLLO PACKAGING (Continued)

Facility Has Received Notices of Violations: Regulation violated: FR - 262.11 Area of violation: Generators - General Date violation determined: 03/10/2000 Date achieved compliance: 10/31/2000 Violation lead agency: State Enforcement action: Not reported Enforcement action date: Not reported Enf. disposition status: Not reported Enf. disp. status date: Not reported Enforcement lead agency: Not reported Proposed penalty amount: Not reported Final penalty amount: Not reported Paid penalty amount: Not reported FR - 262.11 Regulation violated: Area of violation: Generators - General Date violation determined: 04/15/1982 Date achieved compliance: 10/31/2000 Violation lead agency: State UNILATERAL ORDER, NO PENALTIES Enforcement action: Enforcement action date: 07/27/1988 Enf. disposition status: Not reported Enf. disp. status date: Not reported Enforcement lead agency: State Proposed penalty amount: Not reported Final penalty amount: Not reported Paid penalty amount: Not reported Regulation violated: SR - 262.34(a)(1) Area of violation: Generators - Pre-transport Date violation determined: 04/15/1982 Date achieved compliance: 10/31/2000 Violation lead agency: State UNILATERAL ORDER, NO PENALTIES Enforcement action: Enforcement action date: 07/27/1988 Enf. disposition status: Not reported Enf. disp. status date: Not reported Enforcement lead agency: State Proposed penalty amount: Not reported Final penalty amount: Not reported Paid penalty amount: Not reported **Evaluation Action Summary:** Evaluation date: 10/31/2000 Evaluation: NON-FINANCIAL RECORD REVIEW Area of violation: Not reported Date achieved compliance: Not reported Evaluation lead agency: State Evaluation date: 03/10/2000 FOLLOW-UP INSPECTION Evaluation: Area of violation: Generators - Pre-transport Date achieved compliance: 10/31/2000 Evaluation lead agency: State

K51

NE

1/4-1/2

0.361 mi. 1907 ft.

Relative: Higher

Actual: 527 ft.

MAP FINDINGS

Database(s)

EDR ID Number EPA ID Number

APOLLO PACKAGING (Continued)

1001201499

APOLLO PACKAGING (Continue	ed)			
Evaluation date: Evaluation: Area of violation: Date achieved compliance: Evaluation lead agency:	03/10/2000 FOLLOW-UP INSPECTION Generators - General 10/31/2000 State			
Evaluation date: Evaluation: Area of violation: Date achieved compliance: Evaluation lead agency:	04/15/1982 COMPLIANCE EVALUATION INSPECTION ON-SITE Generators - General 10/31/2000 State			
Evaluation date: Evaluation: Area of violation: Date achieved compliance: Evaluation lead agency:	04/15/1982 COMPLIANCE EVALUATION INSPECTION ON-SITE Generators - Pre-transport 10/31/2000 State			
FINDS:				
Registry ID:	110002495256			
Conservati events and and treat, s program st	nation System is a national information system that supports the Resourc on and Recovery Act (RCRA) program through the tracking activities related to facilities that generate, transport, store, or dispose of hazardous waste. RCRAInfo allows RC aff to track the notification, permit, compliance, and action activities required under RCRA.	g of		
CPCS:				
Site Type:	Projects			
Lust Status code:	Not reported			
Lust Status:	Not reported			
PTP Form:	III			
Program:	Property Transfer Program			
Comments: Site Type Definition:	Projects Property Transfer Form III			
APOLLO PACKAGING, INC. 20 MOUNTAIN STREET VERNON, CT Site 2 of 2 in cluster K CT AUL: Facility ID: Site Description: Status: X Coordinate: Y Coordinate: DEP Staff Assigned: LEP Lead: LEP Program: Map Link:	4411 Not reported Certificate of Title Received 0 0 Michelle Bedson True Not reported Not reported	CT AUL CT PROPERTY CT ENF		
Date Release Exp First:	Not reported			
Date Release Evo Second:	Not reported			

Date Release Exp Second: Not reported

CT AUL S107412664

N/A

Database(s)

EDR ID Number EPA ID Number

APOLLO PACKAGING, INC. (Continued)

Date Release Exp Third: Not reported
How did the ELUR change the use of the property:
Date 1st Waiver Request Received:
Date of DEP Comments On The 1st Waiver Request:
Date Complete 1st Waiver Request Assembled:
Date 2nd Waiver Request Received:
Date of DEP Comments On The 2nd Waiver Request:
Date Complete 2nd Waiver Request Assembled:
Date 3rd Waiver Request Received:
Date of DEP Comments On The 3rd Waiver Request:
Date Complete 3rd Waiver Request Assembled:
Date of Approval of 3rd Waiver Request:
Date 1st ELUR received for review:
Date of DEP comments for 1st ELUR:
Date Complete Package for 1st ELUR Assembled:
Date 1st ELUR Approved by Commissioner:
Date 1st ELUR Received by Grantor:
Date 1st ELUR Executed by Grantor:
Date 2nd ELUR Received for Review:
Date of DEP comments for 2nd ELUR:
Date Complete Package for 2nd ELUR Assembled:
Date 2nd ELUR Approved by Commissioner:
Date 2nd ELUR Received by Grantor:
Date 2nd ELUR Executed by Grantor:
Date 3rd ELUR Received For Review:
Date of DEP Comments For Third ELUR:
Date Complete Package For Third ELUR Assembled:
Date Third Decision Document Approved by Commissioner:
Date Third ELUR Received by Grantor:
Date Third ELUR Executed by Grantor:
Date 1st ELUR Recorded On The Land Records:
Date 2nd ELUR Recorded On The Land Records:
Date 3rd ELUR Recorded On The Land Records:
Date 1st Certificate of Title Was Received:
Date 2nd Certificate of Title Was Received:
Date 3rd Certificate of Title Was Received:
Date Request For 1st ELUR Release Request Received:
Date of DEP Comments on the First ELUR Release Request:
Date of Complete Application For 1st ELUR Release Assembled:
Date Request For Second ELUR Release Request Received:
Date of DEP comments on the 2nd ELUR Release Request:
Date of Complete Application for 2nd ELUR Release Assembled:
Date Request for Third ELUR Release Request Received:
Date of DEP Comments on the third ELUR Release Request:
Date of Complete Application for 3rd ELUR Release Assembled:
Date of the 1st Release From the ELUR Approved:
Date of the 2nd Release From the ELUR Approved:
Date of the 3rd Release From the ELUR Approved: Was the 1st Release Recorded on the Land Records:
Was the 2nd Release Recorded on the Land Records:
Was the 3rd Release Recorded on the Land Records:
Date the 1st Release Recorded on the Land Records:
Date the 2nd Release Recorded on the Land Records:
Date Request for 1st ELUR Restoration Request Received:
Date of DEP comments on the 1st ELUR Restoration Request:
Date the 1st ELUR Was Restored:
Date Request For 2nd ELUR Restoration Request Received:
-

Not reported Not reported Not reported 04-JUN-12 Not reported 15-SEP-11 12-JAN-12 Not reported 04-JUN-12 Not reported 27-JUN-12 Not reported Not reported 05-JUL-12 Not reported False False False Not reported Not reported Not reported Not reported Not reported Not reported

Database(s)

EDR ID Number EPA ID Number

S107412664

APOLLO PACKAGING, INC. (Continued)

Date of DEP Comments on the 2nd ELUR	Not reported		
Date the 2nd ELUR Restoration Request	Was Complete:	Not reported	
Date the 2nd ELUR was Restored:		Not reported	
Date Request for 3rd ELUR Restoration R	Not reported		
Date of DEP Comments on the 3rd ELUR	•	Not reported	
Date the 3rd ELUR Restoration Request \	•	Not reported	
Date the 3rd ELUR Was Restored:	rad complete.	Not reported	
Was the 1st Restoration Recorded on the	Land Records:	False	
Was the 2nd Restoration Recorded on the	False		
Was the 3rd Restoration Recorded on the	False		
Date the 1st Restoration Recorded on the		Not reported	
Date the 2nd Restoration Recorded on the		Not reported	
Date the 3rd Restoration Recorded on the	e Land Records:	Not reported	
Date of NOV:		Not reported	
Date NOV in Compliance:		Not reported	
Name of Contact Person for ELUR:		David Selger	
Contact Firm:		Arcadis US	
Contact Address:		160 Chapel Road, Suite 201	
Contact City/State/Zip:		Manchester, CT 06042	
Request For Waiver Of Subordination Agr	eement Status	Request approved	
Direct Exposure Inaccessible Soil 22a-13		True	
Pollutant Mobility Criteria Environ Isola Sc		True	
Prevent Disturbance Of Engineered Contr	OI 22a-133K-2 F 2 B IV:	False	
NOV Number:		Not reported	
Reason for NOV:		Not reported	
Other Enforcement Action:		Not reported	
More Than One ELUR For Site:		False	
ELUR Covers All/Part Of Property?:		ELUR for all of the property	
Direct Exposure PCBs Industrial Use Only	/ 22a-133k-2 B 2 B:	False	
Use Ind Groundwater Volatilization Criteri	a 22a-133k-3 C 2:	False	
Use Ind Soil Gas Volatilization Criteria 22a-133k-3 C 3 A:		False	
Pot Gw Vol Criteria Exceed ELUR No Bld	False		
Tech Impract Of GW Remediation 22a-133k-3 E 2 C:		False	
ELUR Prior To Regs:		False	
ELONT NOT TO REAS.			
CT Property:			
Seller Name:	David DeAndrade et al		
Buyer Name:	ATP Plastics, Inc.		
Certifying Party:	ATP Plastics, Inc.		
Certifying Attention Person:	Francis B. Jacobs		
Title Of Certifying Person:	Not reported		
Certifying Person Address:	300 Delaware Ave., Suite	900	
	Wilmington, DE 19801 Form III (DEP-PERD-PTP-203) when a discharge, spillage, uncontrolled		
Property Transfer Forms:		,	
		of hazardous waste has occurred at the	
	•	Illy remediated or the environmental	
	•	e unknown. The person signing the Form III	
	certification agrees to inve	stigate and remediate the site in	
	accordance with the remed	diation standards. The statute does not	
require completion of remediation before the parcel is transferred.			
Any person submitting a Form III shall simultaneously submit a			
completed Environmental Condition Assessment Form			
	(ECAF)(DEP-PERD-PTP-2		
Date Recieved:			
Ackn Date:			
Determination Date: 04/06/2000 LEP Verified/DEP Approval Date: Not reported			
LEP Verified/DEP Approval Date:			

Database(s)

EDR ID Number EPA ID Number

APOLLO PACKAGING, INC. (Continued)

Rem Id: Remediation Location Id: Date Entered: Program: GAO Site: Staff Full Name: Super/Date: Stage Of Project: **RP** Level Of Activity: RP Needed Level Of Activity: Staff Level Of Activity: Staff Needed Level Of Activity: Public Intrest: **PRP** Cooperation: **Enforcement Status:** Level Of Complexity: Complex Eng Or Sci: Complex Due To Public Involvement: Politically Complex: Complex Enforcement: Coordination With Other Bureaus: EPA Involvement: Staff Prefrence: Readiness For Transfer: Project Transfer Time: Transfer Comments: Staff As Of July 2000: Initial Staff: Type Of Transfer: Salutation: Relationship To Transfer: Audit Date: Verif Type: Audit Outcome: GW: Basin: 1st Payment: Pay Tag1: 2nd Payment: Pay Tag2: RTN: Revised: ECAF Received: Old Determination Date: Redeterminationdate: Previous Determination: Monitoringoption: Postremedialmonitoring: Schedule Of I/R: Schedule Overdue: Aprvl Sched: Yr 1 Report: Yr 2 Report: Report Overdue: Ext Aprvl Sched: License #: Project Phase:

4411 4005 Not reported Property Transfer Program False Maurice Hamel Not reported False False False False False False Not reported Not reported Not reported Not reported Hamel Maurice MRH Not reported Mr. Jacobs transferee Not reported Not reported Not reported GB 0 2000 Not reported Not reported Not reported Not reported Not reported Not reported 04/06/00 Not reported Not reported Not reported Not reported 04/24/2000 Not reported Not reported 2004-02-11 00:00:00 2008-10-06 00:00:00 Not reported Not reported 0 3

Not reported

Closed with Final IV verification - Rem#11236

Database(s) EDR ID N

EDR ID Number EPA ID Number

APOLLO PACKAGING, INC. (Continued)

PT Comments: EPA Id Number: GW Class: SW Class: AO/C0: Water Lead(Y Or N): Priority: Project Status(A, I Or D): Last Updated: SR Comments: Priority Or Work-Load: Status: Notes: Special Project Name: **Special Project Comments:** DOT Project: Pt Counter: **Project Complete:** Project Inactive: Int Deposit #: Deposit #: Spill Case #: Diversion Id: Public Notice: **RAP Received:** RAP Approved: Compliance Category: Delete Record: ECAF Reviewed By: Not Locatable: Primary Address: AKA Site Name: Primary Site Name: AKA Site Address: Lead:

Seller Name: Buyer Name: Certifying Party: Certifying Attention Person: Title Of Certifying Person: Certifying Person Address: Certifying Person City,St,Zip: Property Transfer Forms: Not reported False False Not reported R False Not reported False True False True False LEP L&B Realty, LLC RAMIC, LLC ATP Plastics, Inc. Carl Deddens Chief Executive Officer P.O. Box 308

Maplewood, NJ 07040

Form IV (DEP-PERD-PTP-204) when there has been when a discharge, spillage, uncontrolled loss, seepage or filtration of hazardous waste on the parcel, and all actions to remediate the site have been taken in accordance with the remediation standards except postremediation monitoring or natural attenuation monitoring. The person or persons signing the Form IV must agree, in accordance with the representations made in the form, to conduct postremediation monitoring or natural attenuation monitoring or natural attenuation monitoring or natural attenuation monitoring in accordance with the representations is necessary based upon the results of such monitoring, to perform further actions to remediate the parcel in accordance with the remediation standards. Any person submitting a Form IV shall simultaneously submit a completed Environmental Condition Assessment Form (ECAF)(DEP-PERD-PTP-200).

Database(s)

EDR ID Number EPA ID Number

APOLLO PACKAGING, INC. (Continued)

Date Recieved: Ackn Date: **Determination Date:** LEP Verified/DEP Approval Date: Rem Id: Remediation Location Id: Date Entered: Program: GAO Site: Staff Full Name: Super/Date: Stage Of Project: **RP** Level Of Activity: RP Needed Level Of Activity: Staff Level Of Activity: Staff Needed Level Of Activity: Public Intrest: PRP Cooperation: **Enforcement Status:** Level Of Complexity: Complex Eng Or Sci: Complex Due To Public Involvement: Politically Complex: Complex Enforcement: Coordination With Other Bureaus: **EPA Involvement:** Staff Prefrence: Readiness For Transfer: Project Transfer Time: Transfer Comments: Staff As Of July 2000: Initial Staff: Type Of Transfer: Salutation: Relationship To Transfer: Audit Date: Verif Type: Audit Outcome: GW: Basin: 1st Payment: Pay Tag1: 2nd Payment: Pay Tag2: RTN: Revised: ECAF Received: Old Determination Date: Redeterminationdate: Previous Determination: Monitoringoption: Postremedialmonitoring: Schedule Of I/R: Schedule Overdue: Aprvl Sched: Yr 1 Report: Yr 2 Report:

11/21/2012 11/29/2012 Not reported Not reported 11236 4005 11/26/2012 Property Transfer Program False Rob Robinson 12/05/2012 Not reported False False False False False False Not reported Not reported Not reported Not reported Not reported Not reported real estate Mr. Deddens busniess Not reported Not reported Not reported GB Not reported 3000 11564 Not reported Not reported

Not reported

Not reported

Database(s)

EDR ID Number EPA ID Number

APOLLO PACKAGING, INC. (Continued)

Report Overdue: Ext Aprvl Sched: License #: Project Phase: PT Comments: EPA Id Number: GW Class: SW Class: AO/C0: Water Lead(Y Or N): Priority: Project Status(A, I Or D): Last Updated: SR Comments: Priority Or Work-Load: Status: Notes: Special Project Name: **Special Project Comments:** DOT Project: Pt Counter: Project Complete: Project Inactive: Int Deposit #: Deposit #: Spill Case #: Diversion Id: Public Notice: **RAP Received:** RAP Approved: Compliance Category: Delete Record: ECAF Reviewed By: Not Locatable: Primary Address: AKA Site Name: Primary Site Name: AKA Site Address: Lead: ENFORCEMENT: Enforcement Action ID: Enforcement Type Code: Program Id:

Enforcement Type Code: Program Id: Enforcement Action Date: Penalty Amount: Sep Amt: Bureau Name: Program: Status: Date of Discovery: Resolution Date: Resolution Type: Staff: ENF Action Comment: Number Violations: Civil Penalty: Not reported 0 False False Not reported Not reported Not reported 0 Not reported Not reported Not reported Not reported False Not reported False False False False False LEP

HW-1058 NOV HWENF 05/31/2000 Not reported Not reported BUREAU OF WASTE MANAGEMENT Not reported Not reported

Database(s)

EDR ID Number **EPA ID Number**

S107412664

SEP Description:			
Associated Els:			
Client Affiliation Type:			
Affiliation Name:			
Affiliation Address Line1:			
Affiliation Address Line2:			
Affiliation City/State/Zip:			
Contact Title:			
Contact Name:			
Contact EMail:			

Not reported Not reported

GROVE STREET (FORMER DRAKE SUNOCO) 1 GROVE STREET (ROUTE 74 AND ROUTE 31) 152 East

1/4-1/2 VERNON, CT 06066 0.367 mi.

1939 ft.

Relative:

Higher

Actual: 498 ft.

Site 2 of 2 in cluster I	
LUST:	
LUST Id:	1472
UST Facility Id:	2873
LUST Case Id:	29581
Lust Status:	Lust Completed
Processing Status:	Not reported
EPA Reportable:	True
Motor Fuel:	True
Diesel:	False
Gasoline:	True
Other:	False
Other Release:	Not reported
No Release:	False
Leak:	False
Tank:	True
Piping:	False
Overfill:	False
Removal:	True
Incident Date:	11/29/1989
Entry Date:	Not reported
Site Case Id:	Not reported
UST Site Id:	Not reported
Cost Recovery Spill Case #:	Not reported
Old SITS Number:	Not reported
Case Log Id:	Not reported
Monthly Report Id:	0
UST Owner Id:	5153
LUST Owner Id:	Not reported
UST Event Id:	1471
Contact Info:	Not reported
Contact EMail:	Not reported
Site Contact City,St,Zip:	UNKNOWN
2nd Contact:	Not reported
2nd Contact EMail:	Not reported
2nd Contact Address:	Not reported
2nd Contact City,St,Zip:	UNKNOWN
2nd Contact Address 2:	Not reported
2nd Contact City 2:	Not reported
2nd Contact Phone Number:	Not reported
2nd Contact Fax Number:	Not reported
2nd Contact Type:	Not reported

CT LUST S102414222 CT CPCS N/A

TC4453324.2s Page 141

Database(s)

EDR ID Number EPA ID Number

GROVE STREET (FORMER DRAKE SUNOCO) (Continued)

Facility City Num: 146 Not reported Site Contact: Site Contact Address: Not reported Site Contact Add 2: Not reported Site Contact City 2: Not reported Site Contact Phone: Not reported Site Contact Fax: Not reported Site Contact Type: Not reported Department Contact 1: Not reported **Department Contact 2:** Not reported **Referral Source:** Not reported Offsite Source: False Date Referred: Not reported Emergency: False Private Heating Fuel: False **Commercial Heating Fuel:** False Commercial HF < 2100 Gal.: False Commercial HF > 2100 Gal .: False Commercial HF - Size Unk: False No LUST Site: False Cost Recvry Prgm Candidate: False OCSRD Complete: False False Follow Up Flag: Alternate Water Supply: False Relocation: False Responsible Party: False Responsible EMail: Not reported Resp Party Name: Petroleum Marketers, Inc. Resp Party Address: 1148 Allens Avenue Resp Party City, St, Zip: North Grosvenor Dale, CT 06255 Resp Party Town Number: 141 **Resp Party Phone:** 2039741400 **Resp Party Fax:** Not reported Not reported Resp Party Name 2: Resp Party Address 2: Not reported Resp Party Phone 2: Not reported Investigator Id: 30 Follow Update: Not reported Area Lextent: Not reported Annual Precipitation: Not reported Not reported Affected Population: Population Setting: Not reported Ground Water Direction: Not reported Ground Water Gradient: Not reported Hydro Basin: Not reported Drastic: Not reported Geo Setting: Not reported Ground Water Classification: Not reported Receptor: Not reported Not reported Ground Water Flow Direction: Ground Water Depth: Not reported Areas Of Concern: Not reported Free Product Inches: Not reported Fund Date: Not reported Fund Planned: No Fund Obligated: No Fund Outlayed: No

Database(s)

EDR ID Number EPA ID Number

GROVE STREET (FORMER DRAKE SUNOCO) (Continued)

Fund Judgment: No Fund Recovered: No Cellar Borings: False Install Micro Wells: False Ground Water Sample: False Soil Sample: True Soil Gas: False Site Inspect: False Soil Excavate: True Geo Probe: False Survey: False Potable Well Sample: False Sample MWS: False Ground Water Gauging: False Soil Venting: False Active: False NOV Action: None NOV Issued: Not reported NOV Due: Not reported NOV Received: Not reported NOV Closed: Not reported NOV Disc Date: Not reported Not reported NOV Issued Date: NOV Compliance Sched: Not reported NOV Admin Order: Not reported NOV Referred To Ag: Not reported Stop All NOV Actions: False Release Invest Rpt: False DEP App Letter 1: False Correct Action Plan: False DEP App Letter 2: False Rem Sys Install: False Rem Sys Install Date: Not reported Closure Date: Not reported Rem Sys Monitoring Rpt: False Qrtly Gwater Mon Rpts: False Closure Reg Rpt: False **DEP Closure Letter:** False Referred To: Not reported Not reported No Wells: Not reported Lph Wells: User Stamp: Allison Forrest/ForrestA Date Stamp: 04/27/2012 Correspondence: Not reported Not reported **Environmental Impact:** FollowUp: Not reported GW Comments: Not reported Location Desc: Not reported NOV Comments: Not reported Release Desc: Not reported Spills Files Running Comments: Work Performed: Not reported

CPCS:

Site Type: Lust Status code: Lust Status: LUST 4 Lust Completed (DEP's significant hazard definition)

Map ID	
Direction	
Distance	
Elevation	Site

Database(s) E

EDR ID Number EPA ID Number

	GROVE STREET (FORMER DRAI PTP Form: Program: Comments: Site Type Definition:	KE SUNOCO) (Continued) Not reported Not reported Should Be Registered Facility Leaking Underground Storage Tanks Completed		S102414222
53 East 1/4-1/2 0.407 mi. 2148 ft.	RUTH HOLLMAN 26 PLEASANT ST. VERNON, CT 06066		CT LUST CT CPCS	S105457175 N/A
Relative: Higher	LUST: LUST Id:	2308		
Ingliei	UST Facility Id:	Not reported		
Actual:	LUST Case Id:	30379		
536 ft.	Lust Status:	Lust Completed		
	Processing Status:	Not reported		
	EPA Reportable:	False		
	Motor Fuel:	False		
	Diesel: Gasoline:	False False		
	Other:	False		
	Other Release:	Not reported		
	No Release:	False		
	Leak:	False		
	Tank:	False		
	Piping:	False		
	Overfill:	False		
	Removal:	False		
	Incident Date: Entry Date:	02/09/1995 Not reported		
	Site Case Id:	Not reported		
	UST Site Id:	Not reported		
	Cost Recovery Spill Case #:	Not reported		
	Old SITS Number:	Not reported		
	Case Log Id:	Not reported		
	Monthly Report Id:	0		
	UST Owner Id:	Not reported		
	LUST Owner Id: UST Event Id:	Not reported 2307		
	Contact Info:	Not reported		
	Contact EMail:	Not reported		
	Site Contact City,St,Zip:	UNKNOWN		
	2nd Contact:	Not reported		
	2nd Contact EMail:	Not reported		
	2nd Contact Address:	Not reported		
	2nd Contact City,St,Zip: 2nd Contact Address 2:	UNKNOWN Not reported		
	2nd Contact City 2:	Not reported		
	2nd Contact Phone Number:	Not reported		
	2nd Contact Fax Number:	Not reported		
	2nd Contact Type:	Not reported		
	Facility City Num:	146		
	Site Contact:	Not reported		
	Site Contact Address:	Not reported		
	Site Contact Add 2:	Not reported		
	Site Contact City 2:	Not reported		
	Site Contact Phone:	Not reported		

Database(s)

EDR ID Number **EPA ID Number**

RUTH HOLLMAN (Continued)

Site Contact Fax: Site Contact Type: Department Contact 1: Department Contact 2: **Referral Source:** Offsite Source: False Date Referred: Emergency: False Private Heating Fuel: True **Commercial Heating Fuel:** False Commercial HF < 2100 Gal.: False Commercial HF > 2100 Gal.: False Commercial HF - Size Unk: False No LUST Site: False Cost Recvry Prgm Candidate: False OCSRD Complete: False False Follow Up Flag: Alternate Water Supply: False Relocation: False Responsible Party: False Responsible EMail: **Resp Party Name: Resp Party Address:** Resp Party City, St, Zip: Resp Party Town Number: Resp Party Phone: **Resp Party Fax: Resp Party Name 2:** Resp Party Address 2: Resp Party Phone 2: Investigator Id: 20 Follow Update: Area Lextent: Annual Precipitation: Affected Population: Population Setting: Ground Water Direction: Ground Water Gradient: Hydro Basin: Drastic: Geo Setting: Ground Water Classification: Receptor: Ground Water Flow Direction: Ground Water Depth: Areas Of Concern: Free Product Inches: Fund Date: Fund Planned: No Fund Obligated: No Fund Outlayed: No Fund Judgment: No Fund Recovered: No Cellar Borings: False Install Micro Wells: False False Ground Water Sample: Soil Sample: False

Not reported UNKNOWN Not reported Not reported

Database(s)

EDR ID Number EPA ID Number

RUTH HOLLMAN (Continued)

Soil Gas: False False Site Inspect: False Soil Excavate: Geo Probe: False Survey: False Potable Well Sample: False Sample MWS: False Ground Water Gauging: False Soil Venting: False Active: False NOV Action: None NOV Issued: Not reported Not reported NOV Due: NOV Received: Not reported NOV Closed: Not reported NOV Disc Date: Not reported NOV Issued Date: Not reported NOV Compliance Sched: Not reported NOV Admin Order: Not reported NOV Referred To Ag: Not reported Stop All NOV Actions: False Release Invest Rpt: False DEP App Letter 1: False Correct Action Plan: False DEP App Letter 2: False Rem Sys Install: False Rem Sys Install Date: Not reported Not reported Closure Date: Rem Sys Monitoring Rpt: False Qrtly Gwater Mon Rpts: False False Closure Req Rpt: DEP Closure Letter: False Referred To: Not reported No Wells: Not reported Lph Wells: Not reported User Stamp: Not reported Not reported Date Stamp: Correspondence: Not reported **Environmental Impact:** Not reported FollowUp: Not reported GW Comments: Not reported Location Desc: Not reported NOV Comments: Not reported **Release Desc:** Not reported **Running Comments:** Not reported Work Performed: Not reported

CPCS:

Site Type: Lust Status code: Lust Status: PTP Form: Program: Comments: Site Type Definition: LUST

4 Lust Completed (DEP's significant hazard definition) Not reported Not reported Leaking Underground Storage Tanks Completed

	ſŗ			
Map ID		MAP FINDINGS		
Direction Distance	L			EDR ID Number
Elevation	Site		Database(s)	EPA ID Number
L54 NNW 1/4-1/2 0.439 mi.	PATRICK FORBES 33 ELLINGTON AVE ELLINGTON, CT 06029		CT CPCS	S101405490 N/A
2318 ft.	Site 1 of 2 in cluster L			
Relative:	CPCS:			
Higher	Site Type: Lust Status code:	LUST 4		
Actual:	Lust Status:	Lust Completed (DEP's significant hazard definition)		
493 ft.	PTP Form: Program:	Not reported Not reported		
	Comments:	Not reported		
	Site Type Definition:	Leaking Underground Storage Tanks Completed		
L55	PATRICK FORBES		CT LUST	S104098818
NNW	33 ELLINGTON AVE		CT SPILLS	N/A
1/4-1/2 0.439 mi.	ELLINGTON, CT 06029			
2318 ft.	Site 2 of 2 in cluster L			
Relative:	LUST:			
Higher	LUST Id:	2108		
Actual:	UST Facility Id: LUST Case Id:	Not reported 30217		
493 ft.	Lust Status:	Lust Completed		
	Processing Status:	Not reported		
	EPA Reportable:	False		
	Motor Fuel:	False		
	Diesel:	False		
	Gasoline: Other:	False False		
	Other Release:	Not reported		
	No Release:	False		
	Leak:	False		
	Tank:	False		
	Piping: Overfill:	False False		
	Removal:	False		
	Incident Date:	03/30/1995		
	Entry Date:	Not reported		
	Site Case Id:	Not reported		
	UST Site Id: Cost Recovery Spill Case	Not reported #: Not reported		
	Old SITS Number:	Not reported		
	Case Log Id:	Not reported		
	Monthly Report Id:	0		
	UST Owner Id:	Not reported		
	LUST Owner Id: UST Event Id:	Not reported 2107		
	Contact Info:	Not reported		
	Contact EMail:	Not reported		
	Site Contact City,St,Zip:	UNKNOWN		
	2nd Contact:	Not reported		
	2nd Contact EMail: 2nd Contact Address:	Not reported Not reported		
	2nd Contact Address. 2nd Contact City,St,Zip:	UNKNOWN		
	2nd Contact Address 2:	Not reported		
	2nd Contact City 2:	Not reported		
	2nd Contact Phone Numb	per: Not reported		

Database(s)

EDR ID Number **EPA ID Number**

PATRICK FORBES (Continued)

2nd Contact Fax Number: 2nd Contact Type: Facility City Num: 48 Site Contact: Site Contact Address: Site Contact Add 2: Site Contact City 2: Site Contact Phone: Site Contact Fax: Site Contact Type: Department Contact 1: Department Contact 2: **Referral Source:** Offsite Source: False Date Referred: Emergency: False **Private Heating Fuel:** True **Commercial Heating Fuel:** False Commercial HF < 2100 Gal .: False Commercial HF > 2100 Gal .: False Commercial HF - Size Unk: False No LUST Site: False Cost Recvry Prgm Candidate: False OCSRD Complete: False Follow Up Flag: False Alternate Water Supply: False Relocation: False Responsible Party: False Responsible EMail: Resp Party Name: Resp Party Address: Resp Party City, St, Zip: Resp Party Town Number: **Resp Party Phone:** Resp Party Fax: Resp Party Name 2: Resp Party Address 2: Resp Party Phone 2: Investigator Id: 4 Follow Update: Area Lextent: Annual Precipitation: Affected Population: Population Setting: Ground Water Direction: Ground Water Gradient: Hydro Basin: Drastic: Geo Setting: Ground Water Classification: Receptor: Ground Water Flow Direction: Ground Water Depth: Areas Of Concern: Free Product Inches: Fund Date: Fund Planned: No

Not reported UNKNOWN Not reported Not reported

Database(s)

EDR ID Number EPA ID Number

S104098818

Fund Obligated:	No
Fund Outlayed:	No
Fund Judgment:	No
Fund Recovered:	No
Cellar Borings:	False
Install Micro Wells:	False
Ground Water Sample:	False
Soil Sample:	False
Soil Gas:	False
Site Inspect:	False
Soil Excavate:	False
Geo Probe:	False
Survey:	False
Potable Well Sample:	False
Sample MWS:	False
Ground Water Gauging:	False
Soil Venting:	False
Active:	False
NOV Action:	None
NOV Issued:	Not reported
NOV Due:	Not reported
NOV Received:	Not reported
NOV Closed:	Not reported
NOV Disc Date:	Not reported
NOV Issued Date:	Not reported
NOV Compliance Sched:	Not reported
NOV Admin Order:	Not reported
NOV Referred To Ag:	Not reported
Stop All NOV Actions:	False
Release Invest Rpt:	False
DEP App Letter 1:	False
Correct Action Plan:	False
DEP App Letter 2:	False
Rem Sys Install:	False
Rem Sys Install Date:	Not reported
Closure Date:	Not reported
Rem Sys Monitoring Rpt:	False
Qrtly Gwater Mon Rpts:	False
Closure Req Rpt:	False
DEP Closure Letter:	False
Referred To:	
No Wells:	Not reported
Lph Wells:	Not reported Not reported
User Stamp:	Not reported
Date Stamp:	Not reported
Correspondence:	Not reported
Environmental Impact:	Not reported
FollowUp:	Not reported
GW Comments:	Not reported
Location Desc:	Not reported
NOV Comments:	Not reported
Release Desc:	Not reported
Running Comments:	Not reported
Work Performed:	Not reported

SPILLS:

Year of Database:

1995

Database(s)

EDR ID Number EPA ID Number

PATRICK FORBES (Continued)

Case Number:	1583
Who Took Spill:	CIASULLO
Assigned To:	Not reported
Report Date:	03/30/1995
Report Time:	1032
Date Release:	Not reported
Time Responded	Not reported
Reported By:	PATRICK FORBES
Phone:	Not reported
Representing:	Not reported
Terminated:	Y
Recovd (Total):	
Total (Water):	
Facility Status:	Not reported
Continuous Spill:	Not reported
Released Substa	•
Qty:	. (Gallons)
Emergency Meas	•
Water Body:	Not reported
Discharger:	Not reported
Telephone:	Not reported
Responsible Part	
RP Address 1:	Not reported
RP City,St,Zip: Historic:	Not reported
Waterbody:	Not reported Not reported
Time Stamp:	· · · ·
Sr Inspector:	Not reported Not reported
At Inspector:	Not reported
User Stamp:	Not reported
Comments:	Not reported
Year of Database	::1995 ELLINGTON
Town of Spill: Case Number:	1583
OCSRD Inspecto	
Spill Date:	03/30/95
Spill Time:	
Report Date:	03/30/95
Report Time:	1032
Reported By:	PATRICK FORBES
Representing:	COVEN CONSTRUCTION
Work Telephone:	
Home Telephone	
Telephone Pole#	•
Incident Type:	PETROLEUM
Substance:	2 FUEL OIL
Quantity:	. Gallon(s)
Concentration:	
Action Desc:	Not reported
On Going:	Not reported
Continuous Spill:	Not reported
Release Status:	Terminated, Contained
Misc Info:	1K UST REMOVED BADLY SATURATED SOIL
Water Body:	Not reported
Other Media:	Not reported
Release Area:	Ground Surface

Database(s)

EDR ID Number EPA ID Number

PATRICK FORBES (Continued)

Total (Water): Recovd (Water): . Recovd (Total): . Polluter Name: CHARLES BITTNER Polluted Address: 33 ELLINGTON AVE Polluted City, St, Zip: ELLINGTON, CT 6029 Polluter Phone: .- .- . Polluter Responisbility: Polluter accepts financial reponsibility Unknown Responsibility: Not reported Unknown Polluter: Not reported TANK/SOIL REMOVED **Cleanup Action:** Dun and Bradst#: Not reported UST Unit: Not reported Agency Notified: Not reported State Agency: Not reported Notify Date: Notify Time: Other Agency: Not reported Notify Other: Not reported Notify Status: Not reported Class1: Private Other Class: Not reported Cause1: Above Ground Tank Failure Other Cause: Not reported Actions1: **Removed Tank** Other Actions: Soil Removal **Cleanup Contractor:** Contractor Name: COVEN CONSTR Did DEP Hire Contractor: No Date Contractor Hired: Not reported When Contractor Requested: When Contractor Arrived: Not reported Who Took Spill: CIASULLO Badge # of Who Recieved Spill: 912 WILLIAMSON Who Assigned Spill: Badge # of Who Assigned Spill: 934 Date Assigned: 03/30/95 Assigned Time: 10:43 Spill Status: Closed Case 1136: Not reported Federal 311K: Case #1: Not reported Case #2: Cost Recovery: Property Owner: Not reported Property Other: Property Name: Not reported Property Addr: Not reported Property CSZ: Polluter: Not reported Owner: Not reported Operator: Not reported Vehicle Make: Not reported Vehicle Model: Not reported Truck Reg: Not reported Trail Reg: Not reported Additional Info: 500 UST REMOVED W 10 YDS SOIL TO 6 BELOW TANK BOTTOMS TO LIMITS OF

MAP FINDINGS

EDR ID Number Database(s) EPA ID Number

	LE	VAVATION NO GROUND WATER WAS ENCOL FT IN GRAVE PRPERTY IS ON CITY WATER/S RIOR TO BACKFILLING ENV SVC TO DISPOSE	EWER COVEN TO SAMPLEGRAVE
	Updated: Y Update Date: 03	/30/95	
6 VNW /4-1/2 .473 mi. 497 ft.	75 ORCHARD ST. 75 ORCHARD ST. VERNON, CT 06066		CTLUST S10545647 CTCPCS N/A
elative:	LUST:		
.ower	LUST Id:	974	
	UST Facility Id:	Not reported	
ctual:	LUST Case Id:	29102	
22 ft.	Lust Status:	Lust Completed	
	Processing Status:	Not reported False	
	EPA Reportable: Motor Fuel:	False	
	Diesel:	False	
	Gasoline:	False	
	Other:	False	
	Other Release:	Not reported	
	No Release:	False	
	Leak:	False	
	Tank: Piping:	False False	
	Overfill:	False	
	Removal:	False	
	Incident Date:	03/01/1996	
	Entry Date:	Not reported	
	Site Case Id:	Not reported	
	UST Site Id:	Not reported	
	Cost Recovery Spill		
	Old SITS Number: Case Log Id:	Not reported Not reported	
	Monthly Report Id:	0	
	UST Owner Id:	Not reported	
	LUST Owner Id:	Not reported	
	UST Event Id:	973	
	Contact Info:	Not reported	
	Contact EMail:	Not reported	
	Site Contact City,St, 2nd Contact:	Zip: UNKNOWN Not reported	
	2nd Contact EMail:	Not reported	
	2nd Contact Addres		
	2nd Contact City,St,	•	
	2nd Contact Addres		
	2nd Contact City 2:	Not reported	
	2nd Contact Phone	•	
	2nd Contact Fax Nu	•	
	2nd Contact Type:	Not reported	
	Facility City Num: Site Contact:	146 Not reported	
	Site Contact Addres		
	Site Contact Addres	Not reported	
	Site Contact City 2:	Not reported	

Database(s)

EDR ID Number **EPA ID Number**

75 ORCHARD ST. (Continued)

Site Contact Phone: Site Contact Fax: Site Contact Type: Department Contact 1: **Department Contact 2: Referral Source:** Offsite Source: False Date Referred: False Emergency: Private Heating Fuel: True **Commercial Heating Fuel:** False Commercial HF < 2100 Gal.: False Commercial HF > 2100 Gal.: False Commercial HF - Size Unk: False No LUST Site: False Cost Recvry Prgm Candidate: False False OCSRD Complete: Follow Up Flag: False Alternate Water Supply: False Relocation: False Responsible Party: False Responsible EMail: Resp Party Name: **Resp Party Address:** Resp Party City, St, Zip: Resp Party Town Number: Resp Party Phone: **Resp Party Fax: Resp Party Name 2:** Resp Party Address 2: Resp Party Phone 2: Investigator Id: 21 Follow Update: Area Lextent: Annual Precipitation: Affected Population: **Population Setting:** Ground Water Direction: Ground Water Gradient: Hydro Basin: Drastic: Geo Setting: Ground Water Classification: Receptor: Ground Water Flow Direction: Ground Water Depth: Areas Of Concern: Free Product Inches: Fund Date: Fund Planned: No Fund Obligated: No Fund Outlayed: No Fund Judgment: No Fund Recovered: No Cellar Borings: False Install Micro Wells: False Ground Water Sample: False

Not reported UNKNOWN Not reported Not reported

Database(s)

EDR ID Number EPA ID Number

Soil Sample: False False Soil Gas: Site Inspect: False Soil Excavate: False Geo Probe: False Survey: False Potable Well Sample: False Sample MWS: False Ground Water Gauging: False Soil Venting: False Active: False NOV Action: None NOV Issued: Not reported NOV Due: Not reported NOV Received: Not reported NOV Closed: Not reported NOV Disc Date: Not reported NOV Issued Date: Not reported NOV Compliance Sched: Not reported NOV Admin Order: Not reported NOV Referred To Ag: Not reported Stop All NOV Actions: False Release Invest Rpt: False DEP App Letter 1: False Correct Action Plan: False DEP App Letter 2: False Rem Sys Install: False Rem Sys Install Date: Not reported Closure Date: Not reported Rem Sys Monitoring Rpt: False False Qrtly Gwater Mon Rpts: Closure Reg Rpt: False **DEP Closure Letter:** False Referred To: Not reported No Wells: Not reported Not reported Lph Wells: User Stamp: Not reported Date Stamp: Not reported Correspondence: Not reported **Environmental Impact:** Not reported FollowUp: Not reported GW Comments: Not reported Location Desc: Not reported NOV Comments: Not reported Release Desc: Not reported **Running Comments:** Not reported Work Performed: Not reported

CPCS:

Site Type: Lust Status code: Lust Status: PTP Form: Program: Comments: Site Type Definition:

LUST

4 Lust Completed (DEP's significant hazard definition) Not reported Not reported Leaking Underground Storage Tanks Completed

EDR ID Number Database(s) EPA ID Number

M57 **HOCKANUM MILL US BROWNFIELDS** 1016338341 WSW 200 WEST MAIN STREET FINDS N/A 1/4-1/2 **VERNON, CT 06066** 0.476 mi. 2514 ft. Site 1 of 3 in cluster M US BROWNFIELDS: **Relative:** Lower Recipient name: R1 Brownfields TBA (previously Superfund TBA) Grant type: TBA Actual: Property name: HOCKANUM MILL 287 ft. Property #: Not reported Parcel size: 3 Property Description: Woolen and textile mill; machinery and plumbing supply 41.8652554 Latitude: Longitude: -72.4597942 HCM label: GPS (Pseudo Range) Precise Position 1:24,000 Map scale: Point of reference: Not reported Not reported Datum: ACRES property ID: 15894 Start date: Not reported Completed date: Not reported Acres cleaned up: Not reported Cleanup funding: Not reported Cleanup funding source: Not reported Assessment funding: 96196 US EPA - TBA Funding Assessment funding source: Not reported Redevelopment funding: Redev. funding source: Not reported Redev. funding entity name: Not reported Redevelopment start date: Not reported Assessment funding entity: EPA Cleanup funding entity: Not reported Grant type: н Accomplishment type: Phase I Environmental Assessment Accomplishment count: 1 n/a Cooperative agreement #: Ownership entity: Not reported Current owner: Hockanum Industrial Development and Venture Corp. Did owner change: Not reported Cleanup required: Yes Video available: Not reported Photo available: Not reported Institutional controls required: Not reported IC Category proprietary controls: U U IC cat. info. devices: υ IC cat. gov. controls: IC cat. enforcement permit tools: U IC in place date: Not reported IC in place: Unknown State/tribal program date: Not reported State/tribal program ID: Not reported State/tribal NFA date: Not reported Air contaminated: Not reported Not reported Air cleaned: Asbestos found: Not reported Asbestos cleaned: Not reported Controled substance found: Not reported Controled substance cleaned: Not reported

Database(s)

EDR ID Number **EPA ID Number**

HOCKANUM MILL (Continued)

Drinking water affected: Drinking water cleaned: Groundwater affected: Groundwater cleaned: Lead contaminant found: Lead cleaned up: No media affected: Unknown media affected: Other cleaned up: Other metals found: Other metals cleaned: Other contaminants found: Other contams found description: PAHs found: PAHs cleaned up: PCBs found: PCBs cleaned up: Petro products found: Petro products cleaned: Sediments found: Sediments cleaned: Soil affected: Soil cleaned up: Surface water cleaned: VOCs found: VOCs cleaned: Cleanup other description: Num. of cleanup and re-dev. jobs: Past use greenspace acreage: Past use residential acreage: Past use commercial acreage: Past use industrial acreage: Future use greenspace acreage: Future use residential acreage: Future use commercial acreage: Future use industrial acreage: Greenspace acreage and type: Superfund Fed. landowner flag: Arsenic cleaned up: Cadmium cleaned up: Chromium cleaned up: Copper cleaned up: Iron cleaned up: mercury cleaned up: nickel cleaned up: No clean up: Pesticides cleaned up: Selenium cleaned up: SVOCs cleaned up: Unknown clean up: Arsenic contaminant found: Cadmium contaminant found: Chromium contaminant found: Copper contaminant found: Iron contaminant found: Mercury contaminant found: Not reported Nickel contaminant found: Not reported

Not reported U Not reported Not reported

1016338341

Map ID Direction Distance Elevation Site MAP FINDINGS

Database(s)

EDR ID Number EPA ID Number

1016338341

No contaminant found:	Not reported
Pesticides contaminant found:	Not reported
Selenium contaminant found:	Not reported
SVOCs contaminant found:	Not reported
Unknown contaminant found:	Not reported
Future Use: Multistory	Not reported
Media affected Bluiding Material:	Not reported
Media affected indoor air:	Not reported
Building material media cleaned up:	Not reported
Indoor air media cleaned up:	Not reported
Unknown media cleaned up:	Not reported
Past Use: Multistory	Not reported

FINDS:

Registry ID:

110025301643

Environmental Interest/Information System

US EPA Assessment, Cleanup and Redevelopment Exchange System (ACRES) is an federal online database for Brownfields Grantees to electronically submit data directly to EPA.

LUST	S109591449
ELDS	N/A
NFI	CT VCP NFIELDS SPILLS

Database(s)

EDR ID Number **EPA ID Number**

HOCKANUM MILL (Continued)

UST Event Id: 0 Contact Info: Contact EMail: Site Contact City, St, Zip: 2nd Contact: 2nd Contact EMail: 2nd Contact Address: 2nd Contact City,St,Zip: MA 2nd Contact Address 2: 2nd Contact City 2: 2nd Contact Phone Number: 2nd Contact Fax Number: 2nd Contact Type: Facility City Num: 146 Site Contact: Site Contact Address: Site Contact Add 2: Site Contact City 2: Site Contact Phone: Site Contact Fax: Site Contact Type: Department Contact 1: Department Contact 2: **Referral Source:** Offsite Source: False Date Referred: Emergency: False Private Heating Fuel: False **Commercial Heating Fuel:** False Commercial HF < 2100 Gal.: False Commercial HF > 2100 Gal .: False Commercial HF - Size Unk: False No LUST Site: False Cost Recvry Prgm Candidate: False OCSRD Complete: False Follow Up Flag: False Alternate Water Supply: False Relocation: False **Responsible Party:** False Responsible EMail: Resp Party Name: Resp Party Address: Resp Party City, St, Zip: Resp Party Town Number: Resp Party Phone: Resp Party Fax: Resp Party Name 2: Resp Party Address 2: Resp Party Phone 2: Investigator Id: 0 Follow Update: Area Lextent: Annual Precipitation: Affected Population: **Population Setting:** Ground Water Direction: Ground Water Gradient: Not reported

Not reported Not reported UNKNOWN Not reported Not reported Metcalf & Eddy 30 Harvard Square Wakefield Not reported Chris Lakus Not reported Site Remediation Not reported Not reported Not reported Not reported Not reported UNKNOWN Not reported Not reported

EDR ID Number EPA ID Number

HOCKANUM MILL (Continued)

Hydro Basin: Not reported Drastic: Not reported Geo Setting: Not reported Ground Water Classification: GB Receptor: Not reported Ground Water Flow Direction: Not reported Not reported Ground Water Depth: Areas Of Concern: Not reported Free Product Inches: 0 Fund Date: Not reported Fund Planned: No Fund Obligated: No Fund Outlayed: No Fund Judgment: No Fund Recovered: No Cellar Borings: False False Install Micro Wells: Ground Water Sample: False Soil Sample: False Soil Gas: False Site Inspect: False Soil Excavate: False Geo Probe: False Survey: False Potable Well Sample: False Sample MWS: False Ground Water Gauging: False Soil Venting: False Active: False NOV Action: None Not reported NOV Issued: NOV Due: Not reported NOV Received: Not reported NOV Closed: Not reported NOV Disc Date: Not reported NOV Issued Date: Not reported NOV Compliance Sched: Not reported NOV Admin Order: Not reported NOV Referred To Ag: Not reported Stop All NOV Actions: False Release Invest Rpt: False DEP App Letter 1: False Correct Action Plan: False DEP App Letter 2: False Rem Sys Install: False Rem Sys Install Date: Not reported Not reported Closure Date: Rem Sys Monitoring Rpt: False Qrtly Gwater Mon Rpts: False Closure Req Rpt: False DEP Closure Letter: False Referred To: Not reported No Wells: Not reported Lph Wells: Not reported User Stamp: Not reported Not reported Date Stamp: Correspondence: Not reported

Database(s)

Database(s)

EDR ID Number EPA ID Number

S109591449

HOCKANUM MILL (Continued) Environmental Impact: Not reported Not reported FollowUp: Not reported GW Comments: Site is seven acres and includes 11 buildings. Hockanum River flows Location Desc: along the south side of West Main St, across from the site. The eastern portion of the site is wooded and slopes upward. The site is located in an area with a mix of residential neighborhoods and commercial/industrial properties. The site operated as Hockanum Company Woolen Mills from 1885-at least 1921. Many of the buildings currently on the site were constructed in the mid to late 1800's. By 1930 all 11 buildings on the site had been constructed. A 1946 map shows the site as being occupied by MT Stevens & Sons manufacturers of woolen yarn. Use of the property as a woolen mill ceased around 1950. The exact use of the site in the 1950's is not known, though a Sanborn map dated 1961 shows the site was owned by Shepard Realty Co. and used as a machinery & plumbing warehouse. This company relocated in the early 1980's with the intent of selling the mill buildings for other uses however the property was never sold. The Hockanum Mill property is now in receivership due to nonpayment of property taxes with the owners listed as Shepard realty Company/Pittsfield realty Company, Inc.According to the towns TBA application, the town intends to use the site for commercial/industrial development. Specifically, the town may chose to utilize a vacant portion of the site for a biotechnical-related business. The town has assembled a not-for-profit group to facilitate redevelopment.Currently some of the 11 buildings are occupied by tenants. However, the majority of the buildings are vacant. There are several storm drains located onsite, gas & sewer lines run from West Main Street to the southwestern portion of the site. Its presumed that gas is used for the current heating system, although historically the heating system used oil supplied by two 30,000 gal USTs and possibly one 1000 gal UST. The 30.000 gal. USTs were last used in 1978 and removed in 1988. They were removed without a permit or proper notification to the town of Vernon Fire Marshal or CTDEP. The 1000 gal USTs status is unclear. In Sept. 2002 it was revealed in a discussion with an occupant of a Hockanum Mill business, that the 1000 gal. UST is still on site and that it was used to store fuel oil. During installation process of boring SB7 concrete was encountered at 4.8 feet and petroleum contaminated soils were observed above the concrete. This observation may be related to the 1000 gal. UST (possible slab over tank). NOV Comments: Not reported **Release Desc:** During the initial TBA investigation in May 2001, the soil at a depth of 11-15 feet in boring ME3 was observed to be petroleum stained. Soil samples collected from the subsurface at ME3 revealed ETPH above the RES and I/C direct exposure criteria and the GB pollutant mobility criteria. The estimated volume of contaminated soil is based on an assumed ave. depth of 13 feet below ground surface and an areal extent of 50 feet by 95 feet for a total volume of approx. 2,500 cubic yards. Site Wide GW: Several VOCs, ETPH and metals were detected in the GW sample. Elevated levels of arsenic exceeded the SWPC. Other observations included sheens on the water samples themselves. One VOC, vinyl chloride exceeded the VC with a concentration of 4 ppb. New wells were installed and sampled. Neither vinyl chloride nor arsenic were detected in any of the new wells suggesting that the GW contamination originally detected in ME3 is limited to the immediate vicinity. The arsenic value is also questionable due to the high turbidity of the sample from ME3.

EDR ID Number Database(s) EPA ID Number

HOCKANUM MILL (Continued)

Running Comments:

Work Performed:

S109591449

Phenanthrene was detected in the sample from SB/MW9 at a concentration of 3.8 ppb which exceeds the SWPC of 0.3 ppb. PAH concentrations in excess of GB PMC., SB11 lead concentration in the SPLP extract exceeded the GB PMC with a concentration of 290 ppb. Low levels of other metals and PAHs were detected in the SPLP extract from SB11 but they were below GB PMC. SB12 chromium concentration was 243 mg/kg above the RES and I/C DEC. Reported concentration is for total chromium not hexavalent chromium. It is not known what percentage of the total chromium detected is in the hexavalent form. Targeted Brownfields AssessmentEPA Contract No. 68-W6-0042EPA Work Assignment No. 106-SIBZ-01ZZEPA Project Officer: Diana KingEPA Work Assignment manager: Jim Byrne Not reported

VCP:

Transferor (seller): Transfee (buyer): Certifying Party: Certifying Party Attn: Certifying Party Title: Certifying Party Address: Certifying Party City, St, Zip: Voluntary Remediation Site: Date Received: Acknowledge Date: Determination Date: LEP Verified/DEP: Rem Id: Remediation Location Id: Date Entered: Program: GAO Site: Staff Full Name: Super/Date: Stage Of Project: RP Level Of Activity: RP Needed Level Of Activity: Staff Level Of Activity: Staff Needed Level Of Activity: Public Intrest: PRP Cooperation: **Enforcement Status:** Level Of Complexity: Complex Eng Or Sci: Complex Due To Public Involvement: Politically Complex: Complex Enforcement: Coordination With Other Bureaus: EPA Involvement: Staff Prefrence: Readiness For Transfer: Project Transfer Time: Transfer Comments: Staff As Of July 2000: Initial Staff: Type Of Transfer: Salutation:

n/a n/a Town of Vernon Laurence Shaffer Town Administrator 14 Park Place Vernon, CT 06066 Yes 06/17/2005 Not reported 08/02/2005 Not reported 7200 6526 06/28/2005 Vol_Rem_X False Tom Oconnor 07/05/2005 Not reported False False False False False False Not reported Mr. Shaffer

Database(s)

EDR ID Number EPA ID Number

HOCKANUM MILL (Continued)

Relationship To Transfer: Audit Date: Verif Type: Audit Outcome: GW: Basin: 1st Payment: Pay Tag1: 2nd Payment: Pay Tag2: Rtn: Revised: ECAF Received: Old Determination Date: Redeterminationdate: Previous Determination: Monitoringoption: Postremedialmonitoring: Schedule Of I/R: Schedule Overdue: Aprvl Sched: Yr 1 Report: Yr 2 Report: Report Overdue: Ext Aprvl Sched: License #: Project Phase: PT Comments: EPA Id Number: GW Class: SW Class: AO/C0: Water Lead(Y Or N): Priority: Project Status(A, I Or D): Last Updated: SR Comments: Priority Or Work-Load: Status: Notes: Special Project Name: Special Project Comments: DOT Project: Pt Counter: Project Complete: Project Inactive: Intl Deposit #: Deposit #: Spill Case #: Diversion Id: Public Notice: Rap Received: Rap Approved: Compliance Category: Delete Record: ECAF Reviewed By: Notlocatable:

Not reported Not reported Not reported Not reported GB Not reported 3000 2258 Not reported 0 False False 05-349 Not reported Not reported 0 Not reported Not reported Not reported R False Not reported False

Other Media:

Class ID:

Not reported

Utility

MAP FINDINGS

Database(s)

EDR ID Number EPA ID Number

Primaryaddress:	True	
Aka_sitename:	False	
Primarysitename:	True	
Aka_siteaddress:	False	
Lead:	LEP	
BROWNFIELDS 2:		
Region:	2	
Acreage:	7	
Past Use:	Wool,textile manufacturing\\\\warehousing	
Contact Party:	EPA	
SPILLS:		
Year of Database:		
Case Number:	200405215	
Who Took Spill:	204	
Assigned To:	0	
Report Date:	07/31/2004	
Report Time:	13:36:38	
Date Release: Time Responded:	07/31/2004	
	Not reported TIM	
Reported By: Phone:	860 6656411	
Representing:	CL&P	
Terminated:	YES	
Recovd (Total):	0	
Total (Water):	0	
Facility Status:	Closed	
Continuous Spill:	False	
Released Substan	nce: TRANSFORMER OIL	
Qty:	1 (Gallons)	
Emergency Measu	ure: Not reported	
Water Body:	Not reported	
Discharger:	Not reported	
Telephone:	Not reported	
Responsible Party		
RP Address 1:	Not reported	
RP City,St,Zip: Historic:	CT False	
	False	
Waterbody: Time Stamp:	2004-07-31 13:40:08	
Sr Inspector:	therrien,adam	
At Inspector:	**NO RESPONSE	
User Stamp:	Not reported	
Comments:	Not reported	
	Cleaned	
	Not reported	
	DEP Dispatch	
	Not reported	
	Not reported	
	Not reported	
	Trans/Capac.	
	Not reported	
	Ground Surface	

Updated By:

Date Created:

Archive Date:

Federal Facility:

SDA Referral: Referral Id:

Part of an NPL site:

Source of referral:

Date dt_assigned:

Remediation Program:

Date Received:

Staff Assigned: Remediation Program:

Outcome: SDA Remedial: Remedial Id:

PTP Id:

RCRA Generator Status: RCRA Permit Status:

Updated:

Duplicate:

SDA Federal:

Update Program:

EPA CERCLIS Id:

Number EPA RCRIS Id:

Site on EPA's CERCLIS:

EPA's Removal at Site:

Site Archived from CERCLIS:

Deferred to another EPA Program:

Site on EPA's National Priority List:

Remediation Complete Approved DEP/Verified by LEP:

EPA Env Priority Initiative Site:

MAP FINDINGS

Not reported

Not reported Not reported

Not reported

Not reported

Not reported Not reported

Not reported

5356

PTP

PTP

3/21/1986 PEASE, R.

Not reported

Not reported

Not reported

Not reported

3/21/1986 PTP

False

Database(s)

EDR ID Number **EPA ID Number**

	HOCKANUM MILL (Continued)	
	Other Class: Not reported Release Type: dielect Other Release: Not reported	
M59 WSW 1/4-1/2 0.477 mi.	LAPOINTE IND 155 W MAIN ST VERNON, CT 06066	CT CT RCRA NonGe U
2517 ft.	Site 3 of 3 in cluster M	NY MA
Relative: Lower Actual: 287 ft.	Site Discovery and Assessment: Facility ID: Rem Master ID: PTP Id: WPC Number: Postal District: Latitude: Longitude: Lat/Long Determined By: Ground Water Quality Classification: Surface Water Quality Classification: Waste Type: Disposal:	5180 5418 1939 Not reported Not reported Not reported Not reported Not reported Not reported Not reported Not reported
	Sample Data Available:	False

S109591449

SDADB SPILLS en / NLR **US AIRS** ANIFEST

1000332914 CTD001139930

Database(s)

EDR ID Number EPA ID Number

1000332914

LAPOINTE IND (Continued)

Remediation Program En	tered:	Not reported
Staff Assigned:		Not reported
Remediation Program:		Not reported
Date dt_assign:		Not reported
Project Phase:		Not reported
Order issued:		Not reported
Order Number:		Not reported
Date order issued:		Not reported
Remedial Investigation S	tart:	Not reported
Remedial Investigation C	ompleted:	Not reported
Remedial Design Start:		Not reported
Remedial Design comple	t:	Not reported
Remedial Action Start:		Not reported
Remedial Action Complet	ted:	Not reported
Date Oper/ maintenance	Started:	Not reported
GW monitoring:		Not reported
Remediation complete Ap	proved DEP/Verified by LEP:	Not reported
SDA Orders:		
Order Id:		Not reported
Order Number:		Not reported
		Not reported
Date order issued: Staff Assigned:		Not reported
5		Not reported
Type of Order:		Not reported
Order Respondent:		Not reported
Admin Appeal Date:	ling	Not reported
Date of Admin Appeal Ru		Not reported
Date of Admin Appeal Ru	iiing.	Not reported
Date of Final Order:		Not reported
Date of Court Appeal:		Not reported
Date of Court Ruling:		Not reported
Date of Court Ruling: Date Order Modified:		Not reported
Date Referred to AG:		Not reported
		Not reported
Judgement:		Not reported
Date of AGR judgement:		Not reported
Penalty assessed:		Not reported
Order Complete: In compliance:		Not reported
Comments:		Not reported
Comments.		Not reported
SPILLS:		
	1998	
	2806660	

I ILLO.	
Year of Database:	1998
Case Number:	9806660
Who Took Spill:	203
Assigned To:	916
Report Date:	09/29/1998
Report Time:	17:34:00
Date Release:	09/29/1998
Time Responded:	17:34:00
Reported By:	LORI PARENT
Phone:	860 8721236
Representing:	Self
Terminated:	NO
Recovd (Total):	0
Total (Water):	0
Facility Status:	Closed

Database(s)

EDR ID Number EPA ID Number

1000332914

LAPOINTE IND (Continued)

Continuous Spill: False Released Substance: UNKNOWN WHITE SUBSTANCE 0 (Gallons) Qty: Emergency Measure: **REFERRED TO 921** Water Body: UNKNOWN NO NAME Discharger: Not reported Telephone: Not reported Responsible Party: Not reported RP Address 1: Not reported RP City,St,Zip: СТ Historic: False Waterbody: False 1998-11-04 15:33:09 Time Stamp: Sr Inspector: Stevenson, Ray At Inspctor: Stavola, Rosanne User Stamp: Not reported Comments: Not reported Action: Dissipated Other Action: Not reported Other Cause ID: Other Cause: UNKNOWN AT TIME OF CALL Media ID: Surface Water Other Media: Not reported Class ID: Other UNKNOWN Other Class: Release Type: other UNKNOWN WHITE SUBSTANCE Other Release: Waterbody: Stream/Brook Other Wtrbody: Not reported RCRA NonGen / NLR: Date form received by agency: 09/02/1980 Facility name: LAPOINTE IND Facility address: 155 W MAIN ST VERNON, CT 06066 EPA ID: CTD001139930 Mailing address: SCITICO RD PO BOX 989 SOMERS, CT 06071 Contact: PETER SHIELDS Contact address: 24 SCITICO RD PO BOX 989 SOMERS, CT 06071 Contact country: US Contact telephone: (203) 872-8581 Contact email: Not reported EPA Region: 01 Land type: Private Classification: Non-Generator Description: Handler: Non-Generators do not presently generate hazardous waste **Owner/Operator Summary:** LAPOINTE IND INC Owner/operator name: Owner/operator address: OPERSTREET OPERCITY, CT 99999 Owner/operator country: Not reported Owner/operator telephone: (203) 555-1212 Legal status: Private

Database(s)

EDR ID Number EPA ID Number

1000332914

LAPOINTE IND (Continued)

Owner/Operator Type:	Operator
Owner/Op start date:	Not reported
Owner/Op end date:	Not reported
Owner/operator name: Owner/operator address:	Not reported OWNERSTREET OWNERCITY, CT 99999
Owner/operator country:	Not reported
Owner/operator telephone:	(203) 555-1212
Legal status:	Private
Owner/Operator Type:	Owner
Owner/Op start date:	Not reported
Owner/Op end date:	Not reported
andler Activities Summany:	

Handler Activities Summary:

U.S. importer of hazardous waste:	No
Mixed waste (haz. and radioactive):	No
Recycler of hazardous waste:	No
Transporter of hazardous waste:	No
Treater, storer or disposer of HW:	No
Underground injection activity:	No
On-site burner exemption:	No
Furnace exemption:	No
Used oil fuel burner:	No
Used oil processor:	No
User oil refiner:	No
Used oil fuel marketer to burner:	No
Used oil Specification marketer:	No
Used oil transfer facility:	No
Used oil transporter:	No

. Waste code:

Waste name:

Waste name: CORROSIVE WASTE

D002

. Waste code:

F001 THE FOLLOWING SPENT HALOGENATED SOLVENTS USED IN DEGREASING: TETRACHLOROETHYLENE, TRICHLORETHYLENE, METHYLENE CHLORIDE, 1,1,1-TRICHLOROETHANE, CARBON TETRACHLORIDE AND CHLORINATED FLUOROCARBONS; ALL SPENT SOLVENT MIXTURES/BLENDS USED IN DEGREASING CONTAINING, BEFORE USE, A TOTAL OF TEN PERCENT OR MORE (BY VOLUME) OF ONE OR MORE OF THE ABOVE HALOGENATED SOLVENTS OR THOSE SOLVENTS LISTED IN F002, F004, AND F005; AND STILL BOTTOMS FROM THE RECOVERY OF THESE SPENT SOLVENTS AND SPENT SOLVENT MIXTURES.

. Waste code: F005 . Waste name: THE FOLLOWING SPENT NONHALOGENATED SOLVENTS: TOLUENE, METHYL ETHYL

KETONE, CARBON DISULFIDE, ISOBUTANOL, PYRIDINE, BENZENE, 2-ETHOXYETHANOL, AND 2-NITROPROPANE; ALL SPENT SOLVENT MIXTURES/BLENDS CONTAINING, BEFORE USE, A TOTAL OF TEN PERCENT OR MORE (BY VOLUME) OF ONE OR MORE OF THE ABOVE NONHALOGENATED SOLVENTS OR THOSE SOLVENTS LISTED IN F001, F002, OR F004; AND STILL BOTTOMS FROM THE RECOVERY OF THESE SPENT SOLVENTS AND SPENT SOLVENT MIXTURES.

 Waste code:
 F006

 Waste name:
 WASTEWATER TREATMENT SLUDGES FROM ELECTROPLATING OPERATIONS, EXCEPT

 FROM THE FOLLOWING PROCESSES: (1) SULFURIC ACID ANODIZING OF ALUMINUM;
 (2) TIN PLATING ON CARBON STEEL; (3) ZINC PLATING (SEGREGATED BASIS)

Map ID Direction		MAP FINDINGS		
Distance				EDR ID Number
Elevation	Site		Database(s)	EPA ID Number

LAPOINTE IND (Continued)	1000332914
	ON CARBON STEEL; (4) ALUMINUM OR ZINC-ALUMINUM PLATING ON CARBON STEEL; (5) CLEANING/STRIPPING ASSOCIATED WITH TIN, ZINC, AND ALUMINUM PLATING ON CARBON STEEL; AND (6) CHEMICAL ETCHING AND MILLING OF ALUMINUM.
. Waste code: . Waste name:	F007 SPENT CYANIDE PLATING BATH SOLUTIONS FROM ELECTROPLATING OPERATIONS.
. Waste code: . Waste name:	F008 PLATING BATH RESIDUES FROM THE BOTTOM OF PLATING BATHS FROM ELECTROPLATING OPERATIONS IN WHICH CYANIDES ARE USED IN THE PROCESS.
. Waste code: . Waste name:	F009 SPENT STRIPPING AND CLEANING BATH SOLUTIONS FROM ELECTROPLATING OPERATIONS IN WHICH CYANIDES ARE USED IN THE PROCESS.
. Waste code: . Waste name:	P030 CYANIDES (SOLUBLE CYANIDE SALTS), NOT OTHERWISE SPECIFIED
. Waste code: . Waste name:	P104 SILVER CYANIDE (OR) SILVER CYANIDE AG(CN)
. Waste code: . Waste name:	U134 HYDROFLUORIC ACID (C,T) (OR) HYDROGEN FLUORIDE (C,T)
. Waste code: . Waste name:	U159 2-BUTANONE (I,T) (OR) METHYL ETHYL KETONE (MEK) (I,T)
. Waste code: . Waste name:	U220 BENZENE, METHYL- (OR) TOLUENE
. Waste code: . Waste name:	U228 ETHENE, TRICHLORO- (OR) TRICHLOROETHYLENE
Historical Generators: Date form received by agenc	v [.] 09/02/1980
Site name:	LAPOINTE IND
Classification:	Not a generator, verified
. Waste code: . Waste name:	D002 CORROSIVE WASTE
. Waste code: . Waste name:	F001 THE FOLLOWING SPENT HALOGENATED SOLVENTS USED IN DEGREASING: TETRACHLOROETHYLENE, TRICHLORETHYLENE, METHYLENE CHLORIDE, 1,1,1-TRICHLOROETHANE, CARBON TETRACHLORIDE AND CHLORINATED FLUOROCARBONS; ALL SPENT SOLVENT MIXTURES/BLENDS USED IN DEGREASING CONTAINING, BEFORE USE, A TOTAL OF TEN PERCENT OR MORE (BY VOLUME) OF ONE OR MORE OF THE ABOVE HALOGENATED SOLVENTS OR THOSE SOLVENTS LISTED IN F002, F004, AND F005; AND STILL BOTTOMS FROM THE RECOVERY OF THESE SPENT SOLVENTS AND SPENT SOLVENT MIXTURES.
. Waste code: . Waste name:	F005 THE FOLLOWING SPENT NONHALOGENATED SOLVENTS: TOLUENE, METHYL ETHYL KETONE, CARBON DISULFIDE, ISOBUTANOL, PYRIDINE, BENZENE, 2-ETHOXYETHANOL, AND 2-NITROPROPANE; ALL SPENT SOLVENT MIXTURES/BLENDS CONTAINING, BEFORE USE, A TOTAL OF TEN PERCENT OR MORE (BY VOLUME) OF

Map ID Direction Distance Elevation	Site	MAP FINDINGS	Database(s)	EDR ID Number EPA ID Number	
	LAPOINTE IND (Continued)			1000332914	

Evaluation lead agency:

State

ONE OR MORE OF THE ABOVE NONHALOGENATED SOLVENTS OR THOSE SOLVENTS

	ONE OR MORE OF THE ABOVE NONHALOGENATED SOLVENTS OR THOSE SOLVENTS LISTED IN F001, F002, OR F004; AND STILL BOTTOMS FROM THE RECOVERY OF THESE SPENT SOLVENTS AND SPENT SOLVENT MIXTURES.
. Waste code: . Waste name:	F006 WASTEWATER TREATMENT SLUDGES FROM ELECTROPLATING OPERATIONS, EXCEPT FROM THE FOLLOWING PROCESSES: (1) SULFURIC ACID ANODIZING OF ALUMINUM; (2) TIN PLATING ON CARBON STEEL; (3) ZINC PLATING (SEGREGATED BASIS) ON CARBON STEEL; (4) ALUMINUM OR ZINC-ALUMINUM PLATING ON CARBON STEEL; (5) CLEANING/STRIPPING ASSOCIATED WITH TIN, ZINC, AND ALUMINUM PLATING ON CARBON STEEL; AND (6) CHEMICAL ETCHING AND MILLING OF ALUMINUM.
. Waste code:	F007
. Waste name:	SPENT CYANIDE PLATING BATH SOLUTIONS FROM ELECTROPLATING OPERATIONS.
. Waste code: . Waste name:	F008 PLATING BATH RESIDUES FROM THE BOTTOM OF PLATING BATHS FROM ELECTROPLATING OPERATIONS IN WHICH CYANIDES ARE USED IN THE PROCESS.
. Waste code: . Waste name:	F009 SPENT STRIPPING AND CLEANING BATH SOLUTIONS FROM ELECTROPLATING OPERATIONS IN WHICH CYANIDES ARE USED IN THE PROCESS.
. Waste code:	P030
. Waste name:	CYANIDES (SOLUBLE CYANIDE SALTS), NOT OTHERWISE SPECIFIED
. Waste code:	P104
. Waste name:	SILVER CYANIDE (OR) SILVER CYANIDE AG(CN)
. Waste code:	U134
. Waste name:	HYDROFLUORIC ACID (C,T) (OR) HYDROGEN FLUORIDE (C,T)
. Waste code:	U159
. Waste name:	2-BUTANONE (I,T) (OR) METHYL ETHYL KETONE (MEK) (I,T)
. Waste code:	U220
. Waste name:	BENZENE, METHYL- (OR) TOLUENE
. Waste code:	U228
. Waste name:	ETHENE, TRICHLORO- (OR) TRICHLOROETHYLENE
Violation Status:	No violations found
Evaluation Action Summary: Evaluation date: Evaluation: Area of violation: Date achieved compliance: Evaluation lead agency:	07/13/1998 FOCUSED COMPLIANCE INSPECTION Not reported Not reported State
Evaluation date:	04/30/1991
Evaluation:	COMPLIANCE EVALUATION INSPECTION ON-SITE
Area of violation:	Not reported
Date achieved compliance:	Not reported
Evaluation lead agency:	State

Database(s)

EDR ID Number EPA ID Number

LAPOINTE IND (Continued)

1000332914

NY MANIFEST: EPA ID: Country: Location Address 1: Location Address 2: Location City: Location State: Location Zip Code: Location Zip Code 4: Mailing Info: Name: Contact: Address: City/State/Zip: Country: Phone:	CTD001139930 USA 155 WEST MAIN STREET Not reported ROCKVILLE CT 06066 Not reported LAPOINTE INDUSTRIES LAPOINTE INDUSTRIES 155 WEST MAIN STREET ROCKVILLE, CT 06066 USA 203-872-8581
Manifest:	
Document ID: Manifest Status: Trans1 State ID: Trans2 State ID: Generator Ship Date: Trans1 Recv Date: Trans1 Recv Date: Trans2 Recv Date: Part A Recv Date: Part B Recv Date: Part B Recv Date: Generator EPA ID: Trans1 EPA ID: Trans2 EPA ID: TSDF ID: Waste Code: Quantity: Units: Number of Containers: Container Type: Handling Method: Specific Gravity: Waste Code: Quantity: Units: Number of Containers: Container Type:	NYA1025505 Completed after the designated time period for a TSDF to get a copy to the DEC 88852CT Not reported 02/27/1985 / / 02/28/1985 03/14/1985 04/04/1985 CTD001139930 CTD000636498 Not reported NYD043815703 D002 - NON-LISTED CORROSIVE WASTES 00400 P - Pounds 003 DM - Metal drums, barrels T Chemical, physical, or biological treatment. 100 D002 - NON-LISTED CORROSIVE WASTES 00400 P - Pounds 002 DM - Metal drums, barrels T Chemical, physical, or biological treatment. 100 D001 - NON-LISTED IGNITABLE WASTES 00375 P - Pounds 003 DM - Metal drums, barrels
Handling Method: Specific Gravity: Waste Code: Quantity:	B Incineration, heat recovery, burning. 100 D001 - NON-LISTED IGNITABLE WASTES 00750

Map ID Direction Distance Elevation Site

MAP FINDINGS

Database(s)

EDR ID Number EPA ID Number

LAPOINTE IND (Continued)	
Units:	P - Pounds
Number of Containers:	006
Container Type:	DM - Metal drums, barrels
Handling Method:	B Incineration, heat recovery, burning.
Specific Gravity:	100
Year:	1985
Document ID:	NYA3959774
Manifest Status:	Completed copy
Trans1 State ID:	CT92012
Trans2 State ID:	Not reported
Generator Ship Date:	07/09/1986
Trans1 Recv Date:	07/09/1986
Trans2 Recv Date:	
TSD Site Recv Date:	07/10/1986
Part A Recv Date: Part B Recv Date:	07/28/1986
Generator EPA ID:	07/21/1986 CTD001139930
Trans1 EPA ID:	CTD000636498
Trans2 EPA ID:	Not reported
TSDF ID:	NYD043815703
Waste Code:	F006 - WW TREAT SL FM ELECTROPLATING OPER
Quantity:	03536
Units:	G - Gallons (liquids only)* (8.3 pounds)
Number of Containers:	001
Container Type:	TT - Cargo tank, tank trucks
Handling Method:	T Chemical, physical, or biological treatment.
Specific Gravity:	100
Year:	1986
Document ID:	NYA1025568
Manifest Status:	Completed copy
Trans1 State ID:	CT88852
Trans2 State ID:	Not reported
Generator Ship Date:	02/28/1985
Trans1 Recv Date:	02/28/1985
Trans2 Recv Date:	11
TSD Site Recv Date:	02/28/1985
Part A Recv Date:	03/14/1985
Part B Recv Date:	03/14/1985
Generator EPA ID:	CTD001139930
Trans1 EPA ID:	CTD000636498
Trans2 EPA ID: TSDF ID:	Not reported NYD043815703
Waste Code:	D003 - NON-LISTED REACTIVE WASTES
Quantity:	00100
Units:	P - Pounds
Number of Containers:	001
Container Type:	DM - Metal drums, barrels
Handling Method:	L Landfill.
Specific Gravity:	100
Year:	1985

Document ID:

NYA3959741

1000332914

EDR ID Number Database(s) EPA ID Number

LAPOINTE IND (Continued)

1000332914

Manifest Status: Completed after the designated time period for a TSDF to get a copy to the DEC Trans1 State ID: 88852CT Not reported Trans2 State ID: Generator Ship Date: 06/24/1986 Trans1 Recv Date: 06/24/1986 Trans2 Recv Date: 11 06/25/1986 TSD Site Recv Date: Part A Recv Date: 07/25/1986 Part B Recv Date: 07/01/1986 Generator EPA ID: CTD001139930 CTD000636498 Trans1 EPA ID: Trans2 EPA ID: Not reported TSDF ID: NYD043815703 Waste Code: D002 - NON-LISTED CORROSIVE WASTES Quantity: 00400 Units: P - Pounds 004 Number of Containers: Container Type: DM - Metal drums, barrels Handling Method: T Chemical, physical, or biological treatment. Specific Gravity: 100 Waste Code: D002 - NON-LISTED CORROSIVE WASTES Quantity: 00200 Units: P - Pounds Number of Containers: 002 Container Type: DM - Metal drums, barrels Handling Method: T Chemical, physical, or biological treatment. Specific Gravity: 100 Waste Code: D001 - NON-LISTED IGNITABLE WASTES 00300 Quantity: P - Pounds Units: Number of Containers: 003 Container Type: DM - Metal drums, barrels Handling Method: B Incineration, heat recovery, burning. Specific Gravity: 100 Waste Code: D001 - NON-LISTED IGNITABLE WASTES 00300 Quantity: P - Pounds Units: Number of Containers: 003 Container Type: DM - Metal drums, barrels Handling Method: B Incineration, heat recovery, burning. Specific Gravity: 100 1986 Year: Document ID: NYA3959785 Manifest Status: Completed after the designated time period for a TSDF to get a copy to the DEC Trans1 State ID: CT92012 Trans2 State ID: Not reported Generator Ship Date: 07/24/1986 Trans1 Recv Date: 07/24/1986 Trans2 Recv Date: 11 TSD Site Recv Date: 07/26/1986 Part A Recv Date: 09/04/1986 Part B Recv Date: 08/01/1986 Generator EPA ID: CTD001139930 CTD000636498 Trans1 EPA ID: Trans2 EPA ID: Not reported

Map ID		MAP FINDINGS		
Direction Distance Elevation	Site		Database(s)	EDR ID Number EPA ID Number
	Waste Code: Quantity: Units: Number of Containers: Container Type: Handling Method: Specific Gravity:	NYD043815703 F006 - WW TREAT SL FM ELECTROPLATING OPER 01254 G - Gallons (liquids only)* (8.3 pounds) 001 TT - Cargo tank, tank trucks T Chemical, physical, or biological treatment. 100 1986		1000332914
N60 West 1/2-1 0.712 mi. 3757 ft.	ROCKVILLE GAS AND ELECTRIC MAPLE STREET ROCKVILLE, CT 06029 Site 1 of 2 in cluster N	со	EDR MGP	1008408855 N/A
Relative: Lower	Manufactured Gas Plants:	ate Name:CONNECTICUT LIGHT AND POWER. No addi	tional informatio	n available
Actual: 244 ft.				
N61 West 1/2-1 0.713 mi.	NORTHEAST UTILITIES WEST MAIN STREET AND MAPLE VERNON, CT 06066	STREET	CT SHWS CT SDADB CT CPCS	S104255276 N/A
West 1/2-1	WEST MAIN STREET AND MAPLE	STREET	CT SDADB	
West 1/2-1 0.713 mi.	WEST MAIN STREET AND MAPLE VERNON, CT 06066	STREET 475 Not reported	CT SDADB	

Database(s)

EDR ID Number **EPA ID Number**

NORTHEAST UTILITIES (Continued)

Site Discovery and Assessment: 475 Facility ID: Rem Master ID: 541 PTP Id: Not reported WPC Number: Not reported Not reported Postal District: 41.8662 Latitude: -72.4653 Longitude: Lat/Long Determined By: UNK Ground Water Quality Classification: GB Surface Water Quality Classification: BC Waste Type: Disposal: Sample Data Available: False Updated By: FRIGON, G. FPRE Update Program: Updated: 12/28/1994 Date Created: Not reported Duplicate: False SDA Federal: EPA CERCLIS Id: Not reported Number EPA RCRIS Id: Not reported Site on EPA's CERCLIS: True Site Archived from CERCLIS: False Archive Date: Not reported EPA's Removal at Site: False Deferred to another EPA Program: False EPA Env Priority Initiative Site: False Federal Facility: False Site on EPA's National Priority List: False Part of an NPL site: False **RCRA Generator Status:** Not reported **RCRA Permit Status:** Not reported SDA Referral: Referral Id: 466 Source of referral: SUPERFUND Date Received: 7/6/1987 Staff Assigned: DEP Remediation Program: SUPERFUND 7/6/1987 Date dt_assigned: Remediation Complete Approved DEP/Verified by LEP: 7/6/1987 Outcome: INVENTORY SDA Remedial: Remedial Id: 137 PTP Id: 0 **Remediation Program:** SRP **Remediation Program Entered:** Not reported Staff Assigned: Remediation Program: SRP Date dt_assign: Not reported Project Phase: А Order issued: False Order Number: Not reported Not reported Date order issued: **Remedial Investigation Start:** Not reported

SEMI VOC, COAL TAR LAGOON, BURIAL, PIT FITTING, D. J.

Database(s)

EDR ID Number EPA ID Number

NORTHEAST UTILITIES (Continued)

Site Type Definition:

Remedial Investigation Comp Remedial Design Start: Remedial Design complet: Remedial Action Start: Remedial Action Completed: Date Oper/ maintenance Star GW monitoring: Remediation complete Appro	rted:	Not reported Not reported Not reported Not reported Not reported False Not reported
SDA Orders: Order Id: Order Number: Date order issued: Staff Assigned: Type of Order: Order Respondent: Admin Appeal Date: Date of Admin Appeal Ruling Date of Admin Appeal Ruling Date of Admin Appeal Ruling Date of Final Order: Date of Court Appeal: Date of Court Ruling: Date Order Modified: Date Referred to AG: Judgement: Date of AGR judgement: Penalty assessed: Order Complete: In compliance: Comments:		Not reported Not reported
SDADB: SDA Waste: Waste Id: Waste Type: Description:		21 SEMI VOC Semi Volatile Organic Compounds
CPCS: Site Type: Lust Status code: Lust Status: PTP Form: Program: Comments:	Sites Not reported Not reported Not reported -1 Nu Prepared An Action Pla Coal Tar Waste At Plant S	an To Address Historic Practice Of Burial Of ites. This Site Is Included.

Inventory of Hazardous Waste Disposal Sites

Database(s)

EDR ID Number EPA ID Number

62 SSE 1/2-1 0.947 mi. 4999 ft.	N. E. WOODCRAFTING CO. 1135 HARTFORD TURNPIKE VERNON, CT 06066			CT SHWS CT SDADB CT PROPERTY CT CPCS	S104255275 N/A
4999 ft. Relative: Higher Actual: 563 ft.	SHWS: State ID: PTP Id Number: WPC Number: EPA ID: PO Office: Lat/Long: Location Method: Groundwater Class: Surface Water Qualification: Waste Category: Disposal Method: Sample: Other Dept of Env. Protection: Updated By: Update Program: Date Updated: Duplicate: Program: Inventory Date: On Inventory: Assessed: 87 Group: 87 Origin: 2000 - 200	BOBOWICZ, H. A. FPRE 5/11/1992 False SUPERFUND 7/6/1987 True True EN INVENTORY			
	On 87: Comments: Site Discovery and Assessment: Facility ID: Rem Master ID: PTP Id: WPC Number: Postal District: Latitude: Longitude: Lat/Long Determined By: Ground Water Quality Classific Surface Water Quality Classific Waste Type: Disposal: Sample Data Available: Updated By: Updated By: Updated By: Updated: Date Created: Duplicate:		1975. 474 540 Not reported Not reported 41.8553 -72.4419 UNK Not reported Not reported SOLVENTS DRY WELL False BOBOWICZ, H. A. FPRE 5/11/1992 Not reported False		
	SDA Federal: EPA CERCLIS Id: Number EPA RCRIS Id: Site on EPA's CERCLIS: Site Archived from CERCLIS: Archive Date:		Not reported Not reported True False Not reported		

Database(s)

EDR ID Number EPA ID Number

N. E. WOODCRAFTING CO. (Continued)

EPA's Removal at Site: Deferred to another EPA Program: EPA Env Priority Initiative Site: Federal Facility: Site on EPA's National Priority List: Part of an NPL site: RCRA Generator Status: RCRA Permit Status:	False False False False False Not reported Not reported
SDA Referral: Referral Id: Source of referral: Date Received: Staff Assigned: Remediation Program: Date dt_assigned: Remediation Complete Approved DEP/Verified by LEP: Outcome:	465 SUPERFUND 7/6/1987 DEP SUPERFUND 7/6/1987 7/6/1987 INVENTORY
SDA Remedial: Remedial ld: PTP Id: Remediation Program: Remediation Program Entered: Staff Assigned: Remediation Program: Date dt_assign: Project Phase: Order issued: Order issued: Order number: Date order issued: Remedial Investigation Start: Remedial Investigation Start: Remedial Investigation Completed: Remedial Design Start: Remedial Design complet: Remedial Action Start: Remedial Action Start: Remedial Action Start: Remedial Action Start: Remedial Action Start: Remedial Action Completed: Date Oper/ maintenance Started: GW monitoring: Remediation complete Approved DEP/Verified by LEP:	Not reported Not reported
SDA Orders: Order Id: Order Number: Date order issued: Staff Assigned: Type of Order: Order Respondent: Admin Appeal Date: Date of Admin Appeal Ruling: Date of Admin Appeal Ruling: Date of Admin Appeal Ruling: Date of Final Order: Date of Final Order: Date of Court Appeal: Date of Court Ruling: Date of Court Ruling: Date of Court Ruling: Date Order Modified: Date Referred to AG: Judgement: Date of AGR judgement:	Not reported Not reported

Staff Prefrence:

MAP FINDINGS

Database(s)

EDR ID Number **EPA ID Number**

S104255275

N. E. WOODCRAFTING CO. (Continued) Penalty assessed: Not reported Not reported Order Complete: In compliance: Not reported Comments: Not reported SDADB: SDA Waste: Waste Id: 22 SOLVENTS Waste Type: Description: Solvents CT Property: Seller Name: Arthur and Elizabeth Tinson Buyer Name: Nicholas and Elizabeth Tinson New England Woodcrafting Co. Certifying Party: Certifying Attention Person: Arthur G. Tinson Title Of Certifying Person: Sole Proprietor Certifying Person Address: 184 Merline Road Certifying Person City, St, Zip: Vernon, CT 06066 Form III (DEP-PERD-PTP-203) when a discharge, spillage, uncontrolled Property Transfer Forms: loss, seepage or filtration of hazardous waste has occurred at the parcel that has not been fully remediated or the environmental conditions at the parcel are unknown. The person signing the Form III certification agrees to investigate and remediate the site in accordance with the remediation standards. The statute does not require completion of remediation before the parcel is transferred. Any person submitting a Form III shall simultaneously submit a completed Environmental Condition Assessment Form (ECAF)(DEP-PERD-PTP-200). Date Recieved: 09/19/2003 Ackn Date: 10/03/2003 Determination Date: 04/30/2004 LEP Verified/DEP Approval Date: Not reported Rem Id. 5859 Remediation Location Id: 154 Date Entered: Not reported Program: Property Transfer Program GAO Site: True Staff Full Name: Not reported Super/Date: 10/07/2003 Stage Of Project: Not reported **RP** Level Of Activity: Not reported RP Needed Level Of Activity: Not reported Staff Level Of Activity: Not reported Staff Needed Level Of Activity: Not reported Public Intrest: Not reported PRP Cooperation: Not reported **Enforcement Status:** Not reported Level Of Complexity: Not reported Complex Eng Or Sci: False Complex Due To Public Involvement: False Politically Complex: False Complex Enforcement: False Coordination With Other Bureaus: False **EPA Involvement:** False

Not reported

TC4453324.2s Page 178

MAP FINDINGS

Database(s)

EDR ID Number EPA ID Number

N. E. WOODCRAFTING CO. (Continued)

Readiness For Transfer: Project Transfer Time: Transfer Comments: Staff As Of July 2000: Initial Staff: Type Of Transfer: Salutation: Relationship To Transfer: Audit Date: Verif Type: Audit Outcome: GW: Basin: 1st Payment: Pay Tag1: 2nd Payment: Pay Tag2: RTN: Revised: ECAF Received: Old Determination Date: Redeterminationdate: Previous Determination: Monitoringoption: Postremedialmonitoring: Schedule Of I/R: Schedule Overdue: Aprvl Sched: Yr 1 Report: Yr 2 Report: Report Overdue: Ext Aprvl Sched: License #: Project Phase: PT Comments: EPA Id Number: GW Class: SW Class: AO/C0: Water Lead(Y Or N): Priority: Project Status(A, I Or D): Last Updated: SR Comments: Priority Or Work-Load: Status: Notes: Special Project Name: Special Project Comments: DOT Project: Pt Counter: Project Complete: Project Inactive: Int Deposit #: Deposit #: Spill Case #: Diversion Id:

Not reported Not reported Not reported Not reported Not reported real estate Mr. Tinson transferor Not reported Not reported Not reported GAA Not reported 3000 4002 Not reported 05/25/2004 Not reported 0 False False 04-75 Not reported Not reported 0

S104255275

Database(s)

EDR ID Number **EPA ID Number**

N. E. WOODCRAFTING CO. (Continued)

Public Notice: RAP Received: RAP Approved: Compliance Category: Delete Record: ECAF Reviewed By: Not Locatable: Primary Address: AKA Site Name: Primary Site Name: AKA Site Address: Lead:

Not reported Not reported Not reported А False Michelle Bedson False False False True False LEP

CPCS: Site Type:

Lust Status:

PTP Form:

Comments:

Program:

Sites Lust Status code: Not reported Not reported Not reported -1 Discharge Ceased 1975. Site Type Definition: Inventory of Hazardous Waste Disposal Sites

S104255275

Count: 0 records.

ORPHAN SUMMARY

 City
 EDR ID
 Site Name
 Site Address

Zip Database(s)

NO SITES FOUND

To maintain currency of the following federal and state databases, EDR contacts the appropriate governmental agency on a monthly or quarterly basis, as required.

Number of Days to Update: Provides confirmation that EDR is reporting records that have been updated within 90 days from the date the government agency made the information available to the public.

STANDARD ENVIRONMENTAL RECORDS

Federal NPL site list

NPL: National Priority List

National Priorities List (Superfund). The NPL is a subset of CERCLIS and identifies over 1,200 sites for priority cleanup under the Superfund Program. NPL sites may encompass relatively large areas. As such, EDR provides polygon coverage for over 1,000 NPL site boundaries produced by EPA's Environmental Photographic Interpretation Center (EPIC) and regional EPA offices.

Date of Government Version: 03/26/2015 Date Data Arrived at EDR: 04/08/2015 Date Made Active in Reports: 06/22/2015 Number of Days to Update: 75 Source: EPA Telephone: N/A Last EDR Contact: 07/09/2015 Next Scheduled EDR Contact: 10/19/2015 Data Release Frequency: Quarterly

NPL Site Boundaries

Sources:

EPA's Environmental Photographic Interpretation Center (EPIC) Telephone: 202-564-7333

EPA Region 1 Telephone 617-918-1143

EPA Region 3 Telephone 215-814-5418

EPA Region 4 Telephone 404-562-8033

EPA Region 5 Telephone 312-886-6686

EPA Region 10 Telephone 206-553-8665

Proposed NPL: Proposed National Priority List Sites

A site that has been proposed for listing on the National Priorities List through the issuance of a proposed rule in the Federal Register. EPA then accepts public comments on the site, responds to the comments, and places on the NPL those sites that continue to meet the requirements for listing.

EPA Region 6

EPA Region 7

EPA Region 8

EPA Region 9

Telephone: 214-655-6659

Telephone: 913-551-7247

Telephone: 303-312-6774

Telephone: 415-947-4246

Date of Government Version: 03/26/2015 Date Data Arrived at EDR: 04/08/2015 Date Made Active in Reports: 06/22/2015 Number of Days to Update: 75

Source: EPA Telephone: N/A Last EDR Contact: 07/09/2015 Next Scheduled EDR Contact: 10/19/2015 Data Release Frequency: Quarterly

NPL LIENS: Federal Superfund Liens

Federal Superfund Liens. Under the authority granted the USEPA by CERCLA of 1980, the USEPA has the authority to file liens against real property in order to recover remedial action expenditures or when the property owner received notification of potential liability. USEPA compiles a listing of filed notices of Superfund Liens.

Date of Government Version: 10/15/1991 Date Data Arrived at EDR: 02/02/1994 Date Made Active in Reports: 03/30/1994 Number of Days to Update: 56 Source: EPA Telephone: 202-564-4267 Last EDR Contact: 08/15/2011 Next Scheduled EDR Contact: 11/28/2011 Data Release Frequency: No Update Planned

Federal Delisted NPL site list

Delisted NPL: National Priority List Deletions

The National Oil and Hazardous Substances Pollution Contingency Plan (NCP) establishes the criteria that the EPA uses to delete sites from the NPL. In accordance with 40 CFR 300.425.(e), sites may be deleted from the NPL where no further response is appropriate.

Date of Government Version: 03/26/2015 Date Data Arrived at EDR: 04/08/2015 Date Made Active in Reports: 06/22/2015 Number of Days to Update: 75 Source: EPA Telephone: N/A Last EDR Contact: 07/09/2015 Next Scheduled EDR Contact: 10/19/2015 Data Release Frequency: Quarterly

Federal CERCLIS list

FEDERAL FACILITY: Federal Facility Site Information listing

A listing of National Priority List (NPL) and Base Realignment and Closure (BRAC) sites found in the Comprehensive Environmental Response, Compensation and Liability Information System (CERCLIS) Database where EPA Federal Facilities Restoration and Reuse Office is involved in cleanup activities.

Date of Government Version: 03/26/2015	Source: Environmental Protection Agency
Date Data Arrived at EDR: 04/08/2015	Telephone: 703-603-8704
Date Made Active in Reports: 06/11/2015	Last EDR Contact: 07/10/2015
Number of Days to Update: 64	Next Scheduled EDR Contact: 10/19/2015
	Data Release Frequency: Varies

CERCLIS: Comprehensive Environmental Response, Compensation, and Liability Information System

CERCLIS contains data on potentially hazardous waste sites that have been reported to the USEPA by states, municipalities, private companies and private persons, pursuant to Section 103 of the Comprehensive Environmental Response, Compensation, and Liability Act (CERCLA). CERCLIS contains sites which are either proposed to or on the National Priorities List (NPL) and sites which are in the screening and assessment phase for possible inclusion on the NPL.

Date of Government Version: 10/25/2013 Date Data Arrived at EDR: 11/11/2013 Date Made Active in Reports: 02/13/2014 Number of Days to Update: 94 Source: EPA Telephone: 703-412-9810 Last EDR Contact: 05/29/2015 Next Scheduled EDR Contact: 09/07/2015 Data Release Frequency: Quarterly

Federal CERCLIS NFRAP site List

CERCLIS-NFRAP: CERCLIS No Further Remedial Action Planned

Archived sites are sites that have been removed and archived from the inventory of CERCLIS sites. Archived status indicates that, to the best of EPA's knowledge, assessment at a site has been completed and that EPA has determined no further steps will be taken to list this site on the National Priorities List (NPL), unless information indicates this decision was not appropriate or other considerations require a recommendation for listing at a later time. This decision does not necessarily mean that there is no hazard associated with a given site; it only means that, based upon available information, the location is not judged to be a potential NPL site.

Date of Government Version: 10/25/2013 Date Data Arrived at EDR: 11/11/2013 Date Made Active in Reports: 02/13/2014 Number of Days to Update: 94 Source: EPA Telephone: 703-412-9810 Last EDR Contact: 05/29/2015 Next Scheduled EDR Contact: 09/07/2015 Data Release Frequency: Quarterly

Federal RCRA CORRACTS facilities list

CORRACTS: Corrective Action Report

CORRACTS identifies hazardous waste handlers with RCRA corrective action activity.

Date of Government Version: 06/09/2015 Date Data Arrived at EDR: 06/26/2015 Date Made Active in Reports: 09/16/2015 Number of Days to Update: 82 Source: EPA Telephone: 800-424-9346 Last EDR Contact: 06/26/2015 Next Scheduled EDR Contact: 10/12/2015 Data Release Frequency: Quarterly

Federal RCRA non-CORRACTS TSD facilities list

RCRA-TSDF: RCRA - Treatment, Storage and Disposal

RCRAInfo is EPA's comprehensive information system, providing access to data supporting the Resource Conservation and Recovery Act (RCRA) of 1976 and the Hazardous and Solid Waste Amendments (HSWA) of 1984. The database includes selective information on sites which generate, transport, store, treat and/or dispose of hazardous waste as defined by the Resource Conservation and Recovery Act (RCRA). Transporters are individuals or entities that move hazardous waste from the generator offsite to a facility that can recycle, treat, store, or dispose of the waste. TSDFs treat, store, or dispose of the waste.

Date of Government Version: 06/09/2015 Date Data Arrived at EDR: 06/26/2015 Date Made Active in Reports: 09/16/2015 Number of Days to Update: 82 Source: Environmental Protection Agency Telephone: (888) 372-7341 Last EDR Contact: 06/26/2015 Next Scheduled EDR Contact: 10/12/2015 Data Release Frequency: Quarterly

Federal RCRA generators list

RCRA-LQG: RCRA - Large Quantity Generators

RCRAInfo is EPA's comprehensive information system, providing access to data supporting the Resource Conservation and Recovery Act (RCRA) of 1976 and the Hazardous and Solid Waste Amendments (HSWA) of 1984. The database includes selective information on sites which generate, transport, store, treat and/or dispose of hazardous waste as defined by the Resource Conservation and Recovery Act (RCRA). Large quantity generators (LQGs) generate over 1,000 kilograms (kg) of hazardous waste, or over 1 kg of acutely hazardous waste per month.

Date of Government Version: 06/09/2015 Date Data Arrived at EDR: 06/26/2015 Date Made Active in Reports: 09/16/2015 Number of Days to Update: 82 Source: Environmental Protection Agency Telephone: (888) 372-7341 Last EDR Contact: 06/26/2015 Next Scheduled EDR Contact: 10/12/2015 Data Release Frequency: Quarterly

RCRA-SQG: RCRA - Small Quantity Generators

RCRAInfo is EPA's comprehensive information system, providing access to data supporting the Resource Conservation and Recovery Act (RCRA) of 1976 and the Hazardous and Solid Waste Amendments (HSWA) of 1984. The database includes selective information on sites which generate, transport, store, treat and/or dispose of hazardous waste as defined by the Resource Conservation and Recovery Act (RCRA). Small quantity generators (SQGs) generate between 100 kg and 1,000 kg of hazardous waste per month.

Date of Government Version: 06/09/2015 Date Data Arrived at EDR: 06/26/2015 Date Made Active in Reports: 09/16/2015 Number of Days to Update: 82 Source: Environmental Protection Agency Telephone: (888) 372-7341 Last EDR Contact: 06/26/2015 Next Scheduled EDR Contact: 10/12/2015 Data Release Frequency: Quarterly

RCRA-CESQG: RCRA - Conditionally Exempt Small Quantity Generators

RCRAInfo is EPA's comprehensive information system, providing access to data supporting the Resource Conservation and Recovery Act (RCRA) of 1976 and the Hazardous and Solid Waste Amendments (HSWA) of 1984. The database includes selective information on sites which generate, transport, store, treat and/or dispose of hazardous waste as defined by the Resource Conservation and Recovery Act (RCRA). Conditionally exempt small quantity generators (CESQGs) generate less than 100 kg of hazardous waste, or less than 1 kg of acutely hazardous waste per month.

Date of Government Version: 06/09/2015 Date Data Arrived at EDR: 06/26/2015 Date Made Active in Reports: 09/16/2015 Number of Days to Update: 82 Source: Environmental Protection Agency Telephone: (888) 372-7341 Last EDR Contact: 06/26/2015 Next Scheduled EDR Contact: 10/12/2015 Data Release Frequency: Varies

Federal institutional controls / engineering controls registries

LUCIS: Land Use Control Information System

LUCIS contains records of land use control information pertaining to the former Navy Base Realignment and Closure properties.

Date of Government Version: 05/28/2015	Source: Department of the Navy
Date Data Arrived at EDR: 05/29/2015	Telephone: 843-820-7326
Date Made Active in Reports: 06/11/2015	Last EDR Contact: 08/12/2015
Number of Days to Update: 13	Next Scheduled EDR Contact: 11/30/2015
	Data Release Frequency: Varies

US ENG CONTROLS: Engineering Controls Sites List

A listing of sites with engineering controls in place. Engineering controls include various forms of caps, building foundations, liners, and treatment methods to create pathway elimination for regulated substances to enter environmental media or effect human health.

Date of Government Version: 06/09/2015 Date Data Arrived at EDR: 06/26/2015 Date Made Active in Reports: 09/02/2015 Number of Days to Update: 68 Source: Environmental Protection Agency Telephone: 703-603-0695 Last EDR Contact: 08/31/2015 Next Scheduled EDR Contact: 12/14/2015 Data Release Frequency: Varies

US INST CONTROL: Sites with Institutional Controls

A listing of sites with institutional controls in place. Institutional controls include administrative measures, such as groundwater use restrictions, construction restrictions, property use restrictions, and post remediation care requirements intended to prevent exposure to contaminants remaining on site. Deed restrictions are generally required as part of the institutional controls.

Date of Government Version: 06/09/2015 Date Data Arrived at EDR: 06/26/2015 Date Made Active in Reports: 09/02/2015 Number of Days to Update: 68 Source: Environmental Protection Agency Telephone: 703-603-0695 Last EDR Contact: 08/31/2015 Next Scheduled EDR Contact: 12/14/2015 Data Release Frequency: Varies

Federal ERNS list

ERNS: Emergency Response Notification System

Emergency Response Notification System. ERNS records and stores information on reported releases of oil and hazardous substances.

Date of Government Version: 06/22/2015	Source: National Response Center, United States Coast Guard
Date Data Arrived at EDR: 06/26/2015	Telephone: 202-267-2180
Date Made Active in Reports: 09/16/2015	Last EDR Contact: 06/26/2015
Number of Days to Update: 82	Next Scheduled EDR Contact: 10/12/2015
	Data Release Frequency: Annually

State- and tribal - equivalent CERCLIS

SHWS: Inventory of Hazardous Disposal Sites

State Hazardous Waste Sites. State hazardous waste site records are the states' equivalent to CERCLIS. These sites may or may not already be listed on the federal CERCLIS list. Priority sites planned for cleanup using state funds (state equivalent of Superfund) are identified along with sites where cleanup will be paid for by potentially responsible parties. Available information varies by state.

Date of Government Version: 04/23/2010	Source: Department of Energy & Environmental Protection
Date Data Arrived at EDR: 04/23/2010	Telephone: 860-424-3705
Date Made Active in Reports: 05/25/2010	Last EDR Contact: 07/06/2015
Number of Days to Update: 32	Next Scheduled EDR Contact: 10/19/2015
	Data Release Frequency: No Update Planned

SDADB: Site Discovery and Assessment Database

All sites reported to Permitting, Enforcement, and Remediation Division where it is suspected that hazardous waste may have been disposed or sites that are eligible for listing on the State Inventory of Hazardous Waste Disposal Sites.

Date of Government Version: 04/23/2010Source: Department of Energy & Environmental ProtectionDate Data Arrived at EDR: 04/23/2010Telephone: 860-424-3705Date Made Active in Reports: 05/25/2010Last EDR Contact: 07/06/2015Number of Days to Update: 32Next Scheduled EDR Contact: 10/19/2015Data Release Frequency: No Update Planned

State and tribal landfill and/or solid waste disposal site lists

SWF/LF: List of Landfills/Transfer Stations

Solid Waste Facilities/Landfill Sites. SWF/LF type records typically contain an inventory of solid waste disposal facilities or landfills in a particular state. Depending on the state, these may be active or inactive facilities or open dumps that failed to meet RCRA Subtitle D Section 4004 criteria for solid waste landfills or disposal sites.

Date of Government Version: 07/02/2015 Date Data Arrived at EDR: 07/28/2015 Date Made Active in Reports: 08/05/2015 Number of Days to Update: 8 Source: Department of Energy & Environmental Protection Telephone: 860-424-3366 Last EDR Contact: 07/28/2015 Next Scheduled EDR Contact: 11/09/2015 Data Release Frequency: Annually

State and tribal leaking storage tank lists

LUST: Leaking Underground Storage Tank List

Leaking Underground Storage Tank Incident Reports. LUST records contain an inventory of reported leaking underground storage tank incidents. Not all states maintain these records, and the information stored varies by state.

Date of Government Version: 07/24/2015 Date Data Arrived at EDR: 07/29/2015 Date Made Active in Reports: 08/05/2015 Number of Days to Update: 7 Source: Department of Energy & Environmental Protection Telephone: 860-424-3376 Last EDR Contact: 07/06/2015 Next Scheduled EDR Contact: 10/19/2015 Data Release Frequency: Semi-Annually

INDIAN LUST R7: Leaking Underground Storage Tanks on Indian Land LUSTs on Indian land in Iowa, Kansas, and Nebraska

Date of Government Version: 03/30/2015 Date Data Arrived at EDR: 04/28/2015 Date Made Active in Reports: 06/22/2015 Number of Days to Update: 55 Source: EPA Region 7 Telephone: 913-551-7003 Last EDR Contact: 07/22/2015 Next Scheduled EDR Contact: 11/09/2015 Data Release Frequency: Varies

INDIAN LUST R8: Leaking Underground Storage Tanks on Indian Land LUSTs on Indian land in Colorado, Montana, North Dakota, South Dakota, Utah and Wyoming.

Date of Government Version: 04/30/2015	Source: EPA Region 8
Date Data Arrived at EDR: 05/05/2015	Telephone: 303-312-6271
Date Made Active in Reports: 06/22/2015	Last EDR Contact: 07/22/2015
Number of Days to Update: 48	Next Scheduled EDR Contact: 11/09/2015
	Data Release Frequency: Quarterly

INDIAN LUST R9: Leaking Underground Storage Tanks on Indian Land LUSTs on Indian land in Arizona, California, New Mexico and Nevada

Date of Government Version: 01/08/2015Source: EnvironmentaDate Data Arrived at EDR: 01/08/2015Telephone: 415-972-3Date Made Active in Reports: 02/09/2015Last EDR Contact: 07/2Number of Days to Update: 32Next Scheduled EDR Contact: 07/2

Source: Environmental Protection Agency Telephone: 415-972-3372 Last EDR Contact: 07/31/2015 Next Scheduled EDR Contact: 11/09/2015 Data Release Frequency: Quarterly

INDIAN LUST R1: Leaking Underground Storage Ta A listing of leaking underground storage tank lo	
Date of Government Version: 02/03/2015 Date Data Arrived at EDR: 04/30/2015 Date Made Active in Reports: 06/22/2015 Number of Days to Update: 53	Source: EPA Region 1 Telephone: 617-918-1313 Last EDR Contact: 07/31/2015 Next Scheduled EDR Contact: 11/09/2015 Data Release Frequency: Varies
INDIAN LUST R10: Leaking Underground Storage - LUSTs on Indian land in Alaska, Idaho, Oregor	
Date of Government Version: 07/21/2015 Date Data Arrived at EDR: 07/29/2015 Date Made Active in Reports: 10/13/2015 Number of Days to Update: 76	Source: EPA Region 10 Telephone: 206-553-2857 Last EDR Contact: 07/22/2015 Next Scheduled EDR Contact: 11/09/2015 Data Release Frequency: Quarterly
INDIAN LUST R5: Leaking Underground Storage Ta Leaking underground storage tanks located on	anks on Indian Land Indian Land in Michigan, Minnesota and Wisconsin.
Date of Government Version: 07/28/2015 Date Data Arrived at EDR: 08/07/2015 Date Made Active in Reports: 10/13/2015 Number of Days to Update: 67	Source: EPA, Region 5 Telephone: 312-886-7439 Last EDR Contact: 07/22/2015 Next Scheduled EDR Contact: 11/09/2015 Data Release Frequency: Varies
INDIAN LUST R4: Leaking Underground Storage Ta LUSTs on Indian land in Florida, Mississippi ar	
Date of Government Version: 07/30/2015 Date Data Arrived at EDR: 08/07/2015 Date Made Active in Reports: 10/13/2015 Number of Days to Update: 67	Source: EPA Region 4 Telephone: 404-562-8677 Last EDR Contact: 07/22/2015 Next Scheduled EDR Contact: 11/09/2015 Data Release Frequency: Semi-Annually
INDIAN LUST R6: Leaking Underground Storage Ta LUSTs on Indian land in New Mexico and Okla	
Date of Government Version: 05/13/2015 Date Data Arrived at EDR: 08/03/2015 Date Made Active in Reports: 10/13/2015 Number of Days to Update: 71	Source: EPA Region 6 Telephone: 214-665-6597 Last EDR Contact: 07/22/2015 Next Scheduled EDR Contact: 11/09/2015 Data Release Frequency: Varies
State and tribal registered storage tank lists	
FEMA UST: Underground Storage Tank Listing A listing of all FEMA owned underground stora	ge tanks.
Date of Government Version: 01/01/2010 Date Data Arrived at EDR: 02/16/2010 Date Made Active in Reports: 04/12/2010 Number of Days to Update: 55	Source: FEMA Telephone: 202-646-5797 Last EDR Contact: 07/10/2015 Next Scheduled EDR Contact: 10/28/2015 Data Release Frequency: Varies
UST: Underground Storage Tank Data Registered Underground Storage Tanks, UST'	s are regulated under Subtitle I of the Resource Conser

Registered Underground Storage Tanks. UST's are regulated under Subtitle I of the Resource Conservation and Recovery Act (RCRA) and must be registered with the state department responsible for administering the UST program. Available information varies by state program.

Date of Government Version: 08/25/2015	Sourc
Date Data Arrived at EDR: 09/01/2015	Telep
Date Made Active in Reports: 09/22/2015	Last E
Number of Days to Update: 21	Next \$
	Data

Source: Department of Energy & Environmental Protection Telephone: 860-424-3376 Last EDR Contact: 08/31/2015 Next Scheduled EDR Contact: 12/14/2015 Data Release Frequency: Semi-Annually

AST: Marine Terminals and Tank Information

A listing of bulk petroleum facilities that receive petroleum by a vessel.

Date of Government Version: 07/01/2015	Source: Department of Energy & Environmental Protection
Date Data Arrived at EDR: 08/04/2015	Telephone: 860-424-3233
Date Made Active in Reports: 09/01/2015	Last EDR Contact: 08/03/2015
Number of Days to Update: 28	Next Scheduled EDR Contact: 10/19/2015
	Data Release Frequency: Varies

INDIAN UST R5: Underground Storage Tanks on Indian Land

The Indian Underground Storage Tank (UST) database provides information about underground storage tanks on Indian land in EPA Region 5 (Michigan, Minnesota and Wisconsin and Tribal Nations).

Date of Government Version: 07/28/2015 Date Data Arrived at EDR: 08/07/2015 Date Made Active in Reports: 10/13/2015 Number of Days to Update: 67 Source: EPA Region 5 Telephone: 312-886-6136 Last EDR Contact: 07/22/2015 Next Scheduled EDR Contact: 11/09/2015 Data Release Frequency: Varies

INDIAN UST R10: Underground Storage Tanks on Indian Land

The Indian Underground Storage Tank (UST) database provides information about underground storage tanks on Indian land in EPA Region 10 (Alaska, Idaho, Oregon, Washington, and Tribal Nations).

Date of Government Version: 07/21/2015	
Date Data Arrived at EDR: 07/29/2015	
Date Made Active in Reports: 10/13/2015	
Number of Days to Update: 76	

Source: EPA Region 10 Telephone: 206-553-2857 Last EDR Contact: 07/22/2015 Next Scheduled EDR Contact: 11/09/2015 Data Release Frequency: Quarterly

INDIAN UST R1: Underground Storage Tanks on Indian Land

The Indian Underground Storage Tank (UST) database provides information about underground storage tanks on Indian land in EPA Region 1 (Connecticut, Maine, Massachusetts, New Hampshire, Rhode Island, Vermont and ten Tribal Nations).

Date of Government Version: 02/03/2015 Date Data Arrived at EDR: 04/30/2015 Date Made Active in Reports: 06/22/2015 Number of Days to Update: 53 Source: EPA, Region 1 Telephone: 617-918-1313 Last EDR Contact: 07/31/2015 Next Scheduled EDR Contact: 11/09/2015 Data Release Frequency: Varies

INDIAN UST R7: Underground Storage Tanks on Indian Land

The Indian Underground Storage Tank (UST) database provides information about underground storage tanks on Indian land in EPA Region 7 (Iowa, Kansas, Missouri, Nebraska, and 9 Tribal Nations).

Date of Government Version: 09/23/2014	Source: EPA Region 7
Date Data Arrived at EDR: 11/25/2014	Telephone: 913-551-7003
Date Made Active in Reports: 01/29/2015	Last EDR Contact: 07/22/2015
Number of Days to Update: 65	Next Scheduled EDR Contact: 11/09/2015
	Data Release Frequency: Varies

INDIAN UST R9: Underground Storage Tanks on Indian Land

The Indian Underground Storage Tank (UST) database provides information about underground storage tanks on Indian land in EPA Region 9 (Arizona, California, Hawaii, Nevada, the Pacific Islands, and Tribal Nations).

Date of Government Version: 12/14/2014 Date Data Arrived at EDR: 02/13/2015 Date Made Active in Reports: 03/13/2015 Number of Days to Update: 28 Source: EPA Region 9 Telephone: 415-972-3368 Last EDR Contact: 07/31/2015 Next Scheduled EDR Contact: 11/09/2015 Data Release Frequency: Quarterly

INDIAN UST R6: Underground Storage Tanks on Indian Land

The Indian Underground Storage Tank (UST) database provides information about underground storage tanks on Indian land in EPA Region 6 (Louisiana, Arkansas, Oklahoma, New Mexico, Texas and 65 Tribes).

Date of Government Version: 05/13/2015 Date Data Arrived at EDR: 08/03/2015 Date Made Active in Reports: 10/13/2015 Number of Days to Update: 71 Source: EPA Region 6 Telephone: 214-665-7591 Last EDR Contact: 07/22/2015 Next Scheduled EDR Contact: 11/09/2015 Data Release Frequency: Semi-Annually

INDIAN UST R4: Underground Storage Tanks on Indian Land

The Indian Underground Storage Tank (UST) database provides information about underground storage tanks on Indian land in EPA Region 4 (Alabama, Florida, Georgia, Kentucky, Mississippi, North Carolina, South Carolina, Tennessee and Tribal Nations)

Date of Government Version: 07/30/2015 Date Data Arrived at EDR: 08/07/2015 Date Made Active in Reports: 10/13/2015 Number of Days to Update: 67 Source: EPA Region 4 Telephone: 404-562-9424 Last EDR Contact: 07/22/2015 Next Scheduled EDR Contact: 11/09/2015 Data Release Frequency: Semi-Annually

INDIAN UST R8: Underground Storage Tanks on Indian Land

The Indian Underground Storage Tank (UST) database provides information about underground storage tanks on Indian land in EPA Region 8 (Colorado, Montana, North Dakota, South Dakota, Utah, Wyoming and 27 Tribal Nations).

Date of Government Version: 07/28/2015 Date Data Arrived at EDR: 08/14/2015 Date Made Active in Reports: 10/13/2015 Number of Days to Update: 60 Source: EPA Region 8 Telephone: 303-312-6137 Last EDR Contact: 07/22/2015 Next Scheduled EDR Contact: 11/09/2015 Data Release Frequency: Quarterly

State and tribal institutional control / engineering control registries

ENG CONTROLS: Engineering Controls Listing

An Engineered Control is a permanent physical structure designed to safely isolate pollutants which would otherwise not comply with the self-implementing remedial options allowed in the Connecticut Remediation Standard Regulations (RSRs). The ECGD includes a description of what is eligible to be considered as an Engineered Control under section 22a-133k-2(f)(2) of the RSRs, a description of the information necessary for the preparation of complete and approvable applications, a step-by-step outline of the review and approval process, and supplemental resources provided in the appendices.

Date of Government Version: 03/05/2013 Date Data Arrived at EDR: 05/07/2013 Date Made Active in Reports: 06/19/2013 Number of Days to Update: 43 Source: Department of Energy & Environmental Protection Telephone: 860-424-3000 Last EDR Contact: 08/07/2015 Next Scheduled EDR Contact: 11/16/2015 Data Release Frequency: Varies

AUL: ELUR Sites

Environmental Land Use Restriction sites.

Date of Government Version: 08/18/2015 Date Data Arrived at EDR: 08/21/2015 Date Made Active in Reports: 09/22/2015 Number of Days to Update: 32 Source: Department of Energy & Environmental Protection Telephone: 860-424-3912 Last EDR Contact: 08/07/2015 Next Scheduled EDR Contact: 11/23/2015 Data Release Frequency: Varies

State and tribal voluntary cleanup sites

	INDIAN VCP R1: Voluntary Cleanup Priority Listing A listing of voluntary cleanup priority sites located on Indian Land located in Region 1.		
	Date of Government Version: 09/29/2014 Date Data Arrived at EDR: 10/01/2014 Date Made Active in Reports: 11/06/2014 Number of Days to Update: 36	Source: EPA, Region 1 Telephone: 617-918-1102 Last EDR Contact: 06/26/2015 Next Scheduled EDR Contact: 10/12/2015 Data Release Frequency: Varies	
VCP: Voluntary Remediation Sites Sites involved in the Voluntary Remediation Program.			
	Date of Government Version: 08/18/2015 Date Data Arrived at EDR: 08/21/2015 Date Made Active in Reports: 09/22/2015 Number of Days to Update: 32	Source: Department of Energy & Environmental Protection Telephone: 860-424-3705 Last EDR Contact: 08/07/2015 Next Scheduled EDR Contact: 11/23/2015 Data Release Frequency: Varies	
	INDIAN VCP R7: Voluntary Cleanup Priority Lisitng A listing of voluntary cleanup priority sites located on Indian Land located in Region 7.		
	Date of Government Version: 03/20/2008 Date Data Arrived at EDR: 04/22/2008 Date Made Active in Reports: 05/19/2008 Number of Days to Update: 27	Source: EPA, Region 7 Telephone: 913-551-7365 Last EDR Contact: 04/20/2009 Next Scheduled EDR Contact: 07/20/2009 Data Release Frequency: Varies	
	State and tribal Brownfields sites		
BROWNFIELDS: Brownfields Inventory CBRA has identified over 200 brownfield sites eligible for redevelopment. In most cases these are prime properties for commercial or industrial use. CBRA's grants, assistance and financing lower the financial risks and eliminate the legal, regulatory and environmental risks of redevelopment.			
	Date of Government Version: 06/20/2015 Date Data Arrived at EDR: 06/24/2015 Date Made Active in Reports: 07/21/2015 Number of Days to Update: 27	Source: Connecticut Brownfields Redevelopment Authority Telephone: 860-258-7833 Last EDR Contact: 06/17/2015 Next Scheduled EDR Contact: 10/05/2015 Data Release Frequency: Varies	
BROWNFIELDS 2: Brownfields Inventory A brownfield site is generally defined as "real property, the expansion, redevelopment, or reuse of which may be complicated by the presence or potential presence of a hazardous substance, pollutant or contaminanta?]"			
	Date of Government Version: 11/30/2004	Source: Department of Energy & Environmental Protection	

Date of Government Version: 11/30/2004 Date Data Arrived at EDR: 06/26/2009 Date Made Active in Reports: 07/09/2009 Number of Days to Update: 13 Source: Department of Energy & Environmental Protection Telephone: 860-424-3705 Last EDR Contact: 06/25/2015 Next Scheduled EDR Contact: 10/05/2015 Data Release Frequency: Varies

ADDITIONAL ENVIRONMENTAL RECORDS

Local Brownfield lists

US BROWNFIELDS: A Listing of Brownfields Sites

Brownfields are real property, the expansion, redevelopment, or reuse of which may be complicated by the presence or potential presence of a hazardous substance, pollutant, or contaminant. Cleaning up and reinvesting in these properties takes development pressures off of undeveloped, open land, and both improves and protects the environment. Assessment, Cleanup and Redevelopment Exchange System (ACRES) stores information reported by EPA Brownfields grant recipients on brownfields properties assessed or cleaned up with grant funding as well as information on Targeted Brownfields Assessments performed by EPA Regions. A listing of ACRES Brownfield sites is obtained from Cleanups in My Community. Cleanups in My Community provides information on Brownfields properties for which information is reported back to EPA, as well as areas served by Brownfields grant programs.

Date of Government Version: 06/22/2015 Date Data Arrived at EDR: 06/24/2015 Date Made Active in Reports: 09/02/2015 Number of Days to Update: 70 Source: Environmental Protection Agency Telephone: 202-566-2777 Last EDR Contact: 06/24/2015 Next Scheduled EDR Contact: 10/05/2015 Data Release Frequency: Semi-Annually

Local Lists of Landfill / Solid Waste Disposal Sites

SWRCY: Recycling Facilities

A listing of recycling facilities.

Date of Government Version: 08/25/2015Source: DDate Data Arrived at EDR: 10/05/2015TelephoneDate Made Active in Reports: 10/22/2015Last EDR 0Number of Days to Update: 17Next Schem

Source: Department of Energy & Environmental Protection Telephone: 860-424-3223 Last EDR Contact: 09/14/2015 Next Scheduled EDR Contact: 12/28/2015 Data Release Frequency: Varies

INDIAN ODI: Report on the Status of Open Dumps on Indian Lands Location of open dumps on Indian land.

Date of Government Version: 12/31/1998	Source: Environmental Protection Agency
Date Data Arrived at EDR: 12/03/2007	Telephone: 703-308-8245
Date Made Active in Reports: 01/24/2008	Last EDR Contact: 05/01/2015
Number of Days to Update: 52	Next Scheduled EDR Contact: 08/17/2015
	Data Release Frequency: Varies

DEBRIS REGION 9: Torres Martinez Reservation Illegal Dump Site Locations

A listing of illegal dump sites location on the Torres Martinez Indian Reservation located in eastern Riverside County and northern Imperial County, California.

Date of Government Version: 01/12/2009 Date Data Arrived at EDR: 05/07/2009 Date Made Active in Reports: 09/21/2009 Number of Days to Update: 137 Source: EPA, Region 9 Telephone: 415-947-4219 Last EDR Contact: 07/22/2015 Next Scheduled EDR Contact: 11/09/2015 Data Release Frequency: No Update Planned

ODI: Open Dump Inventory

An open dump is defined as a disposal facility that does not comply with one or more of the Part 257 or Part 258 Subtitle D Criteria.

Date of Government Version: 06/30/1985 Date Data Arrived at EDR: 08/09/2004 Date Made Active in Reports: 09/17/2004 Number of Days to Update: 39 Source: Environmental Protection Agency Telephone: 800-424-9346 Last EDR Contact: 06/09/2004 Next Scheduled EDR Contact: N/A Data Release Frequency: No Update Planned

Local Lists of Hazardous waste / Contaminated Sites

US HIST CDL: National Clandestine Laboratory Register

A listing of clandestine drug lab locations. The U.S. Department of Justice ("the Department") provides this web site as a public service. It contains addresses of some locations where law enforcement agencies reported they found chemicals or other items that indicated the presence of either clandestine drug laboratories or dumpsites. In most cases, the source of the entries is not the Department, and the Department has not verified the entry and does not guarantee its accuracy. Members of the public must verify the accuracy of all entries by, for example, contacting local law enforcement and local health departments.

Date of Government Version: 06/01/2015 Date Data Arrived at EDR: 06/02/2015 Date Made Active in Reports: 09/16/2015 Number of Days to Update: 106 Source: Drug Enforcement Administration Telephone: 202-307-1000 Last EDR Contact: 08/31/2015 Next Scheduled EDR Contact: 12/14/2015 Data Release Frequency: No Update Planned

CDL: Clandestine Drug Lab Listing

A listing of clandestine drug lab locations included in the Spills database.

Date of Government Version: 07/28/2015 Date Data Arrived at EDR: 07/31/2015 Date Made Active in Reports: 09/01/2015 Number of Days to Update: 32 Source: Department of Energy & Environmental Protection Telephone: 860-424-3361 Last EDR Contact: 07/06/2015 Next Scheduled EDR Contact: 10/19/2015 Data Release Frequency: Quarterly

US CDL: Clandestine Drug Labs

A listing of clandestine drug lab locations. The U.S. Department of Justice ("the Department") provides this web site as a public service. It contains addresses of some locations where law enforcement agencies reported they found chemicals or other items that indicated the presence of either clandestine drug laboratories or dumpsites. In most cases, the source of the entries is not the Department, and the Department has not verified the entry and does not guarantee its accuracy. Members of the public must verify the accuracy of all entries by, for example, contacting local law enforcement and local health departments.

Date of Government Version: 05/15/2015 Date Data Arrived at EDR: 06/02/2015 Date Made Active in Reports: 09/16/2015 Number of Days to Update: 106 Source: Drug Enforcement Administration Telephone: 202-307-1000 Last EDR Contact: 08/31/2015 Next Scheduled EDR Contact: 12/14/2015 Data Release Frequency: Quarterly

Local Land Records

CT PROPERTY: Property Transfer Filings

A listing of sites that meet the definition of a hazardous waste establishment. They can be generators, dry cleaners, furniture strippers, etc. These sites have been sold to another owner.

Date of Government Version: 08/18/2015	Source: Department of Energy & Environmental Protection
Date Data Arrived at EDR: 08/21/2015	Telephone: 860-424-3705
Date Made Active in Reports: 09/22/2015	Last EDR Contact: 08/07/2015
Number of Days to Update: 32	Next Scheduled EDR Contact: 11/23/2015
	Data Release Frequency: Semi-Annually

LIENS: Environmental Liens Listing

A listing of environmental liens placed by the Cost Recovery Program.

Date of Government Version: 05/20/2014	Source: Department of Energy & Environmental Protection
Date Data Arrived at EDR: 05/23/2014	Telephone: 860-424-3120
Date Made Active in Reports: 06/03/2014	Last EDR Contact: 05/18/2015
Number of Days to Update: 11	Next Scheduled EDR Contact: 08/31/2015
	Data Release Frequency: Varies

LIENS 2: CERCLA Lien Information

A Federal CERCLA ('Superfund') lien can exist by operation of law at any site or property at which EPA has spent Superfund monies. These monies are spent to investigate and address releases and threatened releases of contamination. CERCLIS provides information as to the identity of these sites and properties.

Date of Government Version: 02/18/2014 Date Data Arrived at EDR: 03/18/2014 Date Made Active in Reports: 04/24/2014 Number of Days to Update: 37 Source: Environmental Protection Agency Telephone: 202-564-6023 Last EDR Contact: 07/22/2015 Next Scheduled EDR Contact: 11/09/2015 Data Release Frequency: Varies

Records of Emergency Release Reports

HMIRS: Hazardous Materials Information Reporting System

Hazardous Materials Incident Report System. HMIRS contains hazardous material spill incidents reported to DOT.

Date of Government Version: 06/24/2015 Date Data Arrived at EDR: 06/26/2015 Date Made Active in Reports: 09/02/2015 Number of Days to Update: 68 Source: U.S. Department of Transportation Telephone: 202-366-4555 Last EDR Contact: 06/26/2015 Next Scheduled EDR Contact: 10/12/2015 Data Release Frequency: Annually

SPILLS: Oil & Chemical Spill Database Oil and Chemical Spill Data.

> Date of Government Version: 07/28/2015 Date Data Arrived at EDR: 07/31/2015 Date Made Active in Reports: 09/01/2015 Number of Days to Update: 32

Source: Department of Energy & Environmental Protection Telephone: 860-424-3024 Last EDR Contact: 07/06/2015 Next Scheduled EDR Contact: 10/19/2015 Data Release Frequency: Semi-Annually

SPILLS 90: SPILLS90 data from FirstSearch

Spills 90 includes those spill and release records available exclusively from FirstSearch databases. Typically, they may include chemical, oil and/or hazardous substance spills recorded after 1990. Duplicate records that are already included in EDR incident and release records are not included in Spills 90.

Date of Government Version: 10/15/2012	Source: FirstSearch
Date Data Arrived at EDR: 01/03/2013	Telephone: N/A
Date Made Active in Reports: 02/11/2013	Last EDR Contact: 01/03/2013
Number of Days to Update: 39	Next Scheduled EDR Contact: N/A
	Data Release Frequency: No Update Planned

Other Ascertainable Records

RCRA NonGen / NLR: RCRA - Non Generators / No Longer Regulated

RCRAInfo is EPA's comprehensive information system, providing access to data supporting the Resource Conservation and Recovery Act (RCRA) of 1976 and the Hazardous and Solid Waste Amendments (HSWA) of 1984. The database includes selective information on sites which generate, transport, store, treat and/or dispose of hazardous waste as defined by the Resource Conservation and Recovery Act (RCRA). Non-Generators do not presently generate hazardous waste.

Date of Government Version: 06/09/2015 Date Data Arrived at EDR: 06/26/2015 Date Made Active in Reports: 09/16/2015 Number of Days to Update: 82 Source: Environmental Protection Agency Telephone: (888) 372-7341 Last EDR Contact: 06/26/2015 Next Scheduled EDR Contact: 10/12/2015 Data Release Frequency: Varies

FUDS: Formerly Used Defense Sites

The listing includes locations of Formerly Used Defense Sites properties where the US Army Corps of Engineers is actively working or will take necessary cleanup actions.

Date of Government Version: 01/31/2015 Date Data Arrived at EDR: 07/08/2015 Date Made Active in Reports: 10/13/2015 Number of Days to Update: 97 Source: U.S. Army Corps of Engineers Telephone: 202-528-4285 Last EDR Contact: 09/11/2015 Next Scheduled EDR Contact: 12/21/2015 Data Release Frequency: Varies

DOD: Department of Defense Sites

This data set consists of federally owned or administered lands, administered by the Department of Defense, that have any area equal to or greater than 640 acres of the United States, Puerto Rico, and the U.S. Virgin Islands.

Date of Government Version: 12/31/2005	Source: USGS
Date Data Arrived at EDR: 11/10/2006	Telephone: 888-27
Date Made Active in Reports: 01/11/2007	Last EDR Contact:
Number of Days to Update: 62	Next Scheduled ED

Source: USGS Telephone: 888-275-8747 Last EDR Contact: 07/14/2015 Next Scheduled EDR Contact: 10/28/2015 Data Release Frequency: Semi-Annually

FEDLAND: Federal and Indian Lands

SC

Federally and Indian administrated lands of the United States. Lands included are administrated by: Army Corps of Engineers, Bureau of Reclamation, National Wild and Scenic River, National Wildlife Refuge, Public Domain Land, Wilderness, Wilderness Study Area, Wildlife Management Area, Bureau of Indian Affairs, Bureau of Land Management, Department of Justice, Forest Service, Fish and Wildlife Service, National Park Service.

Date of Government Version: 12/31/2005 Date Data Arrived at EDR: 02/06/2006 Date Made Active in Reports: 01/11/2007 Number of Days to Update: 339	Source: U.S. Geological Survey Telephone: 888-275-8747 Last EDR Contact: 07/14/2015 Next Scheduled EDR Contact: 10/28/2015 Data Release Frequency: N/A
CRD DRYCLEANERS: State Coalition for Reme	diation of Drycleaners Listing
The State Coalition for Remediation of Drvcle	eaners was established in 1998. with support fro

The State Coalition for Remediation of Drycleaners was established in 1998, with support from the U.S. EPA Office of Superfund Remediation and Technology Innovation. It is comprised of representatives of states with established drycleaner remediation programs. Currently the member states are Alabama, Connecticut, Florida, Illinois, Kansas, Minnesota, Missouri, North Carolina, Oregon, South Carolina, Tennessee, Texas, and Wisconsin.

Date of Government Version: 03/07/2011 Date Data Arrived at EDR: 03/09/2011 Date Made Active in Reports: 05/02/2011 Number of Days to Update: 54 Source: Environmental Protection Agency Telephone: 615-532-8599 Last EDR Contact: 05/21/2015 Next Scheduled EDR Contact: 08/31/2015 Data Release Frequency: Varies

US FIN ASSUR: Financial Assurance Information

All owners and operators of facilities that treat, store, or dispose of hazardous waste are required to provide proof that they will have sufficient funds to pay for the clean up, closure, and post-closure care of their facilities.

Date of Government Version: 06/01/2015 Date Data Arrived at EDR: 06/02/2015 Date Made Active in Reports: 09/16/2015 Number of Days to Update: 106 Source: Environmental Protection Agency Telephone: 202-566-1917 Last EDR Contact: 08/12/2015 Next Scheduled EDR Contact: 11/30/2015 Data Release Frequency: Quarterly

EPA WATCH LIST: EPA WATCH LIST

EPA maintains a "Watch List" to facilitate dialogue between EPA, state and local environmental agencies on enforcement matters relating to facilities with alleged violations identified as either significant or high priority. Being on the Watch List does not mean that the facility has actually violated the law only that an investigation by EPA or a state or local environmental agency has led those organizations to allege that an unproven violation has in fact occurred. Being on the Watch List does not represent a higher level of concern regarding the alleged violations that were detected, but instead indicates cases requiring additional dialogue between EPA, state and local agencies - primarily because of the length of time the alleged violation has gone unaddressed or unresolved.

Date of Government Version: 08/30/2013 Date Data Arrived at EDR: 03/21/2014 Date Made Active in Reports: 06/17/2014 Number of Days to Update: 88 Source: Environmental Protection Agency Telephone: 617-520-3000 Last EDR Contact: 08/04/2015 Next Scheduled EDR Contact: 11/23/2015 Data Release Frequency: Quarterly

2020 COR ACTION: 2020 Corrective Action Program List

The EPA has set ambitious goals for the RCRA Corrective Action program by creating the 2020 Corrective Action Universe. This RCRA cleanup baseline includes facilities expected to need corrective action. The 2020 universe contains a wide variety of sites. Some properties are heavily contaminated while others were contaminated but have since been cleaned up. Still others have not been fully investigated yet, and may require little or no remediation. Inclusion in the 2020 Universe does not necessarily imply failure on the part of a facility to meet its RCRA obligations.

Date of Government Version: 04/22/2013 Date Data Arrived at EDR: 03/03/2015 Date Made Active in Reports: 03/09/2015 Number of Days to Update: 6 Source: Environmental Protection Agency Telephone: 703-308-4044 Last EDR Contact: 05/14/2015 Next Scheduled EDR Contact: 08/24/2015 Data Release Frequency: Varies

TSCA: Toxic Substances Control Act

Toxic Substances Control Act. TSCA identifies manufacturers and importers of chemical substances included on the TSCA Chemical Substance Inventory list. It includes data on the production volume of these substances by plant site.

Date of Government Version: 12/31/2012 Date Data Arrived at EDR: 01/15/2015 Date Made Active in Reports: 01/29/2015 Number of Days to Update: 14 Source: EPA Telephone: 202-260-5521 Last EDR Contact: 06/25/2015 Next Scheduled EDR Contact: 10/05/2015 Data Release Frequency: Every 4 Years

TRIS: Toxic Chemical Release Inventory System

Toxic Release Inventory System. TRIS identifies facilities which release toxic chemicals to the air, water and land in reportable quantities under SARA Title III Section 313.

Date of Government Version: 12/31/2013 Date Data Arrived at EDR: 02/12/2015 Date Made Active in Reports: 06/02/2015 Number of Days to Update: 110 Source: EPA Telephone: 202-566-0250 Last EDR Contact: 01/29/2015 Next Scheduled EDR Contact: 06/08/2015 Data Release Frequency: Annually

SSTS: Section 7 Tracking Systems

Section 7 of the Federal Insecticide, Fungicide and Rodenticide Act, as amended (92 Stat. 829) requires all registered pesticide-producing establishments to submit a report to the Environmental Protection Agency by March 1st each year. Each establishment must report the types and amounts of pesticides, active ingredients and devices being produced, and those having been produced and sold or distributed in the past year.

Date of Government Version: 12/31/2009 Date Data Arrived at EDR: 12/10/2010 Date Made Active in Reports: 02/25/2011 Number of Days to Update: 77 Source: EPA Telephone: 202-564-4203 Last EDR Contact: 07/22/2015 Next Scheduled EDR Contact: 11/09/2015 Data Release Frequency: Annually

ROD: Records Of Decision

Record of Decision. ROD documents mandate a permanent remedy at an NPL (Superfund) site containing technical and health information to aid in the cleanup.

Date of Government Version: 11/25/2013 Date Data Arrived at EDR: 12/12/2013 Date Made Active in Reports: 02/24/2014 Number of Days to Update: 74 Source: EPA Telephone: 703-416-0223 Last EDR Contact: 06/12/2015 Next Scheduled EDR Contact: 09/21/2015 Data Release Frequency: Annually

RMP: Risk Management Plans

When Congress passed the Clean Air Act Amendments of 1990, it required EPA to publish regulations and guidance for chemical accident prevention at facilities using extremely hazardous substances. The Risk Management Program Rule (RMP Rule) was written to implement Section 112(r) of these amendments. The rule, which built upon existing industry codes and standards, requires companies of all sizes that use certain flammable and toxic substances to develop a Risk Management Program, which includes a(n): Hazard assessment that details the potential effects of an accidental release, an accident history of the last five years, and an evaluation of worst-case and alternative accidental releases; Prevention program that includes safety precautions and maintenance, monitoring, and employee training measures; and Emergency response program that spells out emergency health care, employee training measures and procedures for informing the public and response agencies (e.g the fire department) should an accident occur.

Date of Government Version: 02/01/2015 Date Data Arrived at EDR: 02/13/2015 Date Made Active in Reports: 03/25/2015 Number of Days to Update: 40 Source: Environmental Protection Agency Telephone: 202-564-8600 Last EDR Contact: 07/22/2015 Next Scheduled EDR Contact: 11/09/2015 Data Release Frequency: Varies

RAATS: RCRA Administrative Action Tracking System

RCRA Administration Action Tracking System. RAATS contains records based on enforcement actions issued under RCRA pertaining to major violators and includes administrative and civil actions brought by the EPA. For administration actions after September 30, 1995, data entry in the RAATS database was discontinued. EPA will retain a copy of the database for historical records. It was necessary to terminate RAATS because a decrease in agency resources made it impossible to continue to update the information contained in the database.

Date of Government Version: 04/17/1995 Date Data Arrived at EDR: 07/03/1995 Date Made Active in Reports: 08/07/1995 Number of Days to Update: 35 Source: EPA Telephone: 202-564-4104 Last EDR Contact: 06/02/2008 Next Scheduled EDR Contact: 09/01/2008 Data Release Frequency: No Update Planned

PRP: Potentially Responsible Parties

A listing of verified Potentially Responsible Parties

Date of Government Version: 10/25/2013	Source: EPA
Date Data Arrived at EDR: 10/17/2014	Telephone: 202-564-6023
Date Made Active in Reports: 10/20/2014	Last EDR Contact: 05/14/2015
Number of Days to Update: 3	Next Scheduled EDR Contact: 08/24/2015
	Data Release Frequency: Quarterly

PADS: PCB Activity Database System

PCB Activity Database. PADS Identifies generators, transporters, commercial storers and/or brokers and disposers of PCB's who are required to notify the EPA of such activities.

Date of Government Version: 07/01/2014	Source: EPA
Date Data Arrived at EDR: 10/15/2014	Telephone: 202-566-0500
Date Made Active in Reports: 11/17/2014	Last EDR Contact: 07/17/2015
Number of Days to Update: 33	Next Scheduled EDR Contact: 10/28/2015
	Data Release Frequency: Annually

ICIS: Integrated Compliance Information System

The Integrated Compliance Information System (ICIS) supports the information needs of the national enforcement and compliance program as well as the unique needs of the National Pollutant Discharge Elimination System (NPDES) program.

Date of Government Version: 01/23/2015 Date Data Arrived at EDR: 02/06/2015 Date Made Active in Reports: 03/09/2015 Number of Days to Update: 31 Source: Environmental Protection Agency Telephone: 202-564-5088 Last EDR Contact: 07/09/2015 Next Scheduled EDR Contact: 10/28/2015 Data Release Frequency: Quarterly

FTTS: FIFRA/ TSCA Tracking System - FIFRA (Federal Insecticide, Fungicide, & Rodenticide Act)/TSCA (Toxic Substances Control Act) FTTS tracks administrative cases and pesticide enforcement actions and compliance activities related to FIFRA, TSCA and EPCRA (Emergency Planning and Community Right-to-Know Act). To maintain currency, EDR contacts the Agency on a quarterly basis.

Date of Government Version: 04/09/2009	Source: EPA/Office of Prevention, Pesticides and Toxic Substances
Date Data Arrived at EDR: 04/16/2009	Telephone: 202-566-1667
Date Made Active in Reports: 05/11/2009	Last EDR Contact: 05/20/2015
Number of Days to Update: 25	Next Scheduled EDR Contact: 09/07/2015
	Data Release Frequency: Quarterly

FTTS INSP: FIFRA/ TSCA Tracking System - FIFRA (Federal Insecticide, Fungicide, & Rodenticide Act)/TSCA (Toxic Substances Control Act) A listing of FIFRA/TSCA Tracking System (FTTS) inspections and enforcements.

Date of Government Version: 04/09/2009	Source: EPA
Date Data Arrived at EDR: 04/16/2009	Telephone: 202-566-1667
Date Made Active in Reports: 05/11/2009	Last EDR Contact: 05/20/2015
Number of Days to Update: 25	Next Scheduled EDR Contact: 09/07/2015
	Data Release Frequency: Quarterly

MLTS: Material Licensing Tracking System

MLTS is maintained by the Nuclear Regulatory Commission and contains a list of approximately 8,100 sites which possess or use radioactive materials and which are subject to NRC licensing requirements. To maintain currency, EDR contacts the Agency on a quarterly basis.

Date of Government Version: 06/26/2015	Source: Nuclear Regulatory Commission
Date Data Arrived at EDR: 07/10/2015	Telephone: 301-415-7169
Date Made Active in Reports: 10/13/2015	Last EDR Contact: 09/03/2015
Number of Days to Update: 95	Next Scheduled EDR Contact: 12/21/2015
	Data Release Frequency: Quarterly

COAL ASH DOE: Steam-Electric Plant Operation Data

A listing of power plants that store ash in surface ponds.

Date of Government Version: 12/31/2005	Source: Department of Energy
Date Data Arrived at EDR: 08/07/2009	Telephone: 202-586-8719
Date Made Active in Reports: 10/22/2009	Last EDR Contact: 07/13/2015
Number of Days to Update: 76	Next Scheduled EDR Contact: 10/28/2015
	Data Release Frequency: Varies

COAL ASH EPA: Coal Combustion Residues Surface Impoundments List

A listing of coal combustion residues surface impoundments with high hazard potential ratings.

Date of Government Version: 07/01/2014	
Date Data Arrived at EDR: 09/10/2014	
Date Made Active in Reports: 10/20/2014	
Number of Days to Update: 40	

Source: Environmental Protection Agency Telephone: N/A Last EDR Contact: 06/12/2015 Next Scheduled EDR Contact: 09/21/2015 Data Release Frequency: Varies

PCB TRANSFORMER: PCB Transformer Registration Database

The database of PCB transformer registrations that includes all PCB registration submittals.

Date of Government Version: 02/01/2011	Source: Environmental Protection Agency
Date Data Arrived at EDR: 10/19/2011	Telephone: 202-566-0517
Date Made Active in Reports: 01/10/2012	Last EDR Contact: 07/31/2015
Number of Days to Update: 83	Next Scheduled EDR Contact: 11/09/2015
	Data Release Frequency: Varies

RADINFO: Radiation Information Database

The Radiation Information Database (RADINFO) contains information about facilities that are regulated by U.S. Environmental Protection Agency (EPA) regulations for radiation and radioactivity.

Date of Government Version: 07/07/2015 Date Data Arrived at EDR: 07/09/2015 Date Made Active in Reports: 09/16/2015 Number of Days to Update: 69 Source: Environmental Protection Agency Telephone: 202-343-9775 Last EDR Contact: 07/09/2015 Next Scheduled EDR Contact: 10/19/2015 Data Release Frequency: Quarterly

HIST FTTS: FIFRA/TSCA Tracking System Administrative Case Listing

A complete administrative case listing from the FIFRA/TSCA Tracking System (FTTS) for all ten EPA regions. The information was obtained from the National Compliance Database (NCDB). NCDB supports the implementation of FIFRA (Federal Insecticide, Fungicide, and Rodenticide Act) and TSCA (Toxic Substances Control Act). Some EPA regions are now closing out records. Because of that, and the fact that some EPA regions are not providing EPA Headquarters with updated records, it was decided to create a HIST FTTS database. It included records that may not be included in the newer FTTS database updates. This database is no longer updated.

Date of Government Version: 10/19/2006 Date Data Arrived at EDR: 03/01/2007 Date Made Active in Reports: 04/10/2007 Number of Days to Update: 40

Source: Environmental Protection Agency Telephone: 202-564-2501 Last EDR Contact: 12/17/2007 Next Scheduled EDR Contact: 03/17/2008 Data Release Frequency: No Update Planned

HIST FTTS INSP: FIFRA/TSCA Tracking System Inspection & Enforcement Case Listing

A complete inspection and enforcement case listing from the FIFRA/TSCA Tracking System (FTTS) for all ten EPA regions. The information was obtained from the National Compliance Database (NCDB). NCDB supports the implementation of FIFRA (Federal Insecticide, Fungicide, and Rodenticide Act) and TSCA (Toxic Substances Control Act). Some EPA regions are now closing out records. Because of that, and the fact that some EPA regions are not providing EPA Headquarters with updated records, it was decided to create a HIST FTTS database. It included records that may not be included in the newer FTTS database updates. This database is no longer updated.

Date of Government Version: 10/19/2006 Date Data Arrived at EDR: 03/01/2007 Date Made Active in Reports: 04/10/2007 Number of Days to Update: 40 Source: Environmental Protection Agency Telephone: 202-564-2501 Last EDR Contact: 12/17/2008 Next Scheduled EDR Contact: 03/17/2008 Data Release Frequency: No Update Planned

DOT OPS: Incident and Accident Data

Department of Transporation, Office of Pipeline Safety Incident and Accident data.

Date of Government Version: 07/31/2012	Source: Department of Transporation, Office of Pipeline Safety
Date Data Arrived at EDR: 08/07/2012	Telephone: 202-366-4595
Date Made Active in Reports: 09/18/2012	Last EDR Contact: 08/04/2015
Number of Days to Update: 42	Next Scheduled EDR Contact: 11/16/2015
	Data Release Frequency: Varies

CONSENT: Superfund (CERCLA) Consent Decrees

Major legal settlements that establish responsibility and standards for cleanup at NPL (Superfund) sites. Released periodically by United States District Courts after settlement by parties to litigation matters.

Date of Government Version: 12/31/2014
Date Data Arrived at EDR: 04/17/2015
Date Made Active in Reports: 06/02/2015
Number of Days to Update: 46

Source: Department of Justice, Consent Decree Library Telephone: Varies Last EDR Contact: 06/22/2015 Next Scheduled EDR Contact: 10/12/2015 Data Release Frequency: Varies

BRS: Biennial Reporting System

The Biennial Reporting System is a national system administered by the EPA that collects data on the generation and management of hazardous waste. BRS captures detailed data from two groups: Large Quantity Generators (LQG) and Treatment, Storage, and Disposal Facilities.

Date of Government Version: 12/31/2013 Date Data Arrived at EDR: 02/24/2015 Date Made Active in Reports: 09/30/2015 Number of Days to Update: 218 Source: EPA/NTIS Telephone: 800-424-9346 Last EDR Contact: 08/28/2015 Next Scheduled EDR Contact: 12/07/2015 Data Release Frequency: Biennially

INDIAN RESERV: Indian Reservations

This map layer portrays Indian administered lands of the United States that have any area equal to or greater than 640 acres.

Date of Government Version: 12/31/2005 Date Data Arrived at EDR: 12/08/2006 Date Made Active in Reports: 01/11/2007 Number of Days to Update: 34

Source: USGS Telephone: 202-208-3710 Last EDR Contact: 07/14/2015 Next Scheduled EDR Contact: 10/28/2015 Data Release Frequency: Semi-Annually

UMTRA: Uranium Mill Tailings Sites

Uranium ore was mined by private companies for federal government use in national defense programs. When the mills shut down, large piles of the sand-like material (mill tailings) remain after uranium has been extracted from the ore. Levels of human exposure to radioactive materials from the piles are low; however, in some cases tailings were used as construction materials before the potential health hazards of the tailings were recognized.

Date of Government Version: 09/14/2010 Date Data Arrived at EDR: 10/07/2011 Date Made Active in Reports: 03/01/2012 Number of Days to Update: 146

Source: Department of Energy Telephone: 505-845-0011 Last EDR Contact: 05/26/2015 Next Scheduled EDR Contact: 09/07/2015 Data Release Frequency: Varies

LEAD SMELTER 1: Lead Smelter Sites

A listing of former lead smelter site locations.

Date of Government Version: 11/25/2014	Source: Environmental Protection Agency
Date Data Arrived at EDR: 11/26/2014	Telephone: 703-603-8787
Date Made Active in Reports: 01/29/2015	Last EDR Contact: 07/07/2015
Number of Days to Update: 64	Next Scheduled EDR Contact: 10/19/2015
	Data Release Frequency: Varies

LEAD SMELTER 2: Lead Smelter Sites

A list of several hundred sites in the U.S. where secondary lead smelting was done from 1931and 1964. These sites may pose a threat to public health through ingestion or inhalation of contaminated soil or dust

Date of Government Version: 04/05/2001 Date Data Arrived at EDR: 10/27/2010 Date Made Active in Reports: 12/02/2010 Number of Days to Update: 36

Source: American Journal of Public Health Telephone: 703-305-6451 Last EDR Contact: 12/02/2009 Next Scheduled EDR Contact: N/A Data Release Frequency: No Update Planned

US AIRS (AFS): Aerometric Information Retrieval System Facility Subsystem (AFS)

The database is a sub-system of Aerometric Information Retrieval System (AIRS). AFS contains compliance data on air pollution point sources regulated by the U.S. EPA and/or state and local air regulatory agencies. This information comes from source reports by various stationary sources of air pollution, such as electric power plants, steel mills, factories, and universities, and provides information about the air pollutants they produce. Action, air program, air program pollutant, and general level plant data. It is used to track emissions and compliance data from industrial plants.

Date of Government Version: 07/22/2015 Date Data Arrived at EDR: 07/24/2015 Date Made Active in Reports: 09/02/2015 Number of Days to Update: 40

US AIRS MINOR: Air Facility System Data A listing of minor source facilities.

> Date of Government Version: 07/22/2015 Date Data Arrived at EDR: 07/24/2015 Date Made Active in Reports: 09/02/2015 Number of Days to Update: 40

Source: EPA Telephone: 202-564-2496 Last EDR Contact: 06/22/2015 Next Scheduled EDR Contact: 10/05/2015 Data Release Frequency: Annually

Source: EPA Telephone: 202-564-2496 Last EDR Contact: 06/22/2015 Next Scheduled EDR Contact: 10/22/2015 Data Release Frequency: Annually

US MINES: Mines Master Index File

Contains all mine identification numbers issued for mines active or opened since 1971. The data also includes violation information.

Date of Government Version: 05/14/2015	Source: Department of Labor, Mine Safety and Health Administration
Date Data Arrived at EDR: 06/03/2015	Telephone: 303-231-5959
Date Made Active in Reports: 09/02/2015	Last EDR Contact: 09/01/2015
Number of Days to Update: 91	Next Scheduled EDR Contact: 12/14/2015
	Data Release Frequency: Semi-Annually

US MINES 2: Ferrous and Nonferrous Metal Mines Database Listing

This map layer includes ferrous (ferrous metal mines are facilities that extract ferrous metals, such as iron ore or molybdenum) and nonferrous (Nonferrous metal mines are facilities that extract nonferrous metals, such as gold, silver, copper, zinc, and lead) metal mines in the United States.

Date of Government Version: 12/05/2005	Source: USGS
Date Data Arrived at EDR: 02/29/2008	Telephone: 703-648-7709
Date Made Active in Reports: 04/18/2008	Last EDR Contact: 06/05/2015
Number of Days to Update: 49	Next Scheduled EDR Contact: 09/14/2015
	Data Release Frequency: Varies

US MINES 3: Active Mines & Mineral Plants Database Listing

Active Mines and Mineral Processing Plant operations for commodities monitored by the Minerals Information Team of the USGS.

Date of Government Version: 04/14/2011	Sc
Date Data Arrived at EDR: 06/08/2011	Te
Date Made Active in Reports: 09/13/2011	La
Number of Days to Update: 97	Ne
	-

Source: USGS Telephone: 703-648-7709 Last EDR Contact: 06/05/2015 Next Scheduled EDR Contact: 09/14/2015 Data Release Frequency: Varies

FINDS: Facility Index System/Facility Registry System

Facility Index System. FINDS contains both facility information and 'pointers' to other sources that contain more detail. EDR includes the following FINDS databases in this report: PCS (Permit Compliance System), AIRS (Aerometric Information Retrieval System), DOCKET (Enforcement Docket used to manage and track information on civil judicial enforcement cases for all environmental statutes), FURS (Federal Underground Injection Control), C-DOCKET (Criminal Docket System used to track criminal enforcement actions for all environmental statutes), FFIS (Federal Facilities Information System), STATE (State Environmental Laws and Statutes), and PADS (PCB Activity Data System).

Source: EPA
Telephone: (617) 918-1111
Last EDR Contact: 06/10/2015
Next Scheduled EDR Contact: 09/21/2015
Data Release Frequency: Quarterly

AIRS: Permitted Air Sources Listing

A listing of permitted air sources in Connecticut.

Date of Government Version: 01/30/2015	Source: Department of Energy & Environmental Protection
Date Data Arrived at EDR: 01/30/2015	Telephone: 860-424-3026
Date Made Active in Reports: 02/03/2015	Last EDR Contact: 07/24/2015
Number of Days to Update: 4	Next Scheduled EDR Contact: 11/09/2015
	Data Release Frequency: Varies

CPCS: Contaminated or Potentially Contaminated Sites

A list of Contaminated or Potentially Contaminated Sites within Connecticut. This list represents the "Hazardous Waste Facilities," as defined in Section 22a-134f of the Connecticut General Statutes (CGS). The list contains the following types of sites: Sites listed on the Inventory of Hazardous Waste Disposal Sites; Sites subject to the Property Transfer Act; Sites at which underground storage tanks are known to have leaked; Sites at which hazardous waste subject to the RCRA; Sites that are included in EPA's (CERCLIS); Sites that are the subject of an order issued by the Commissioner of DEP that requires investigation and remediation of a potential or known source of pollution; and Sites that have entered into one of the Department's Voluntary Remediation Programs.

Date of Government Version: 06/15/2015 Date Data Arrived at EDR: 08/17/2015 Date Made Active in Reports: 09/01/2015 Number of Days to Update: 15	Source: Department of Energy & Environmental Protection Telephone: 860-424-3766 Last EDR Contact: 08/07/2015 Next Scheduled EDR Contact: 11/23/2015 Data Release Frequency: Quarterly
DRYCLEANERS: Drycleaner Facilities A listing of drycleaner facility locations.	
Date of Government Version: 07/18/2008 Date Data Arrived at EDR: 08/08/2008 Date Made Active in Reports: 08/27/2008 Number of Days to Update: 19	Source: Department of Energy & Environmental Protection Telephone: 860-424-3026 Last EDR Contact: 06/10/2015 Next Scheduled EDR Contact: 09/28/2015 Data Release Frequency: Varies
ENFORCEMENT: Enforcement Case Listing The types of enforcement actions included a dispositions of civil cases through the Attorne	re administrative consent orders, final unilateral orders and final ey General's Office.
Date of Government Version: 07/24/2015 Date Data Arrived at EDR: 07/27/2015 Date Made Active in Reports: 08/05/2015 Number of Days to Update: 9	Source: Department of Energy & Environmental Protection Telephone: 860-424-3265 Last EDR Contact: 07/20/2015 Next Scheduled EDR Contact: 11/02/2015 Data Release Frequency: Varies
Financial Assurance 1: Financial Assurance Inform A listing containing RCRA financial assurance Group of the Waste Engineering and Enforce	e information submitted on behalf of the CT DEP's Program Analysis
Date of Government Version: 07/23/2014 Date Data Arrived at EDR: 07/01/2014 Date Made Active in Reports: 07/09/2014 Number of Days to Update: 8	Source: Department of Energy & Environmental Protection Telephone: 860-418-5930 Last EDR Contact: 06/17/2015 Next Scheduled EDR Contact: 10/05/2015 Data Release Frequency: Varies
5	or solid waste facilities. Financial assurance is intended to ensure ost of closure, post-closure care, and corrective measures if the
Date of Government Version: 06/17/2015 Date Data Arrived at EDR: 08/07/2015 Date Made Active in Reports: 09/01/2015 Number of Days to Update: 25	Source: Department of Energy & Environmental Protection Telephone: 860-418-5930 Last EDR Contact: 06/17/2015 Next Scheduled EDR Contact: 10/05/2015 Data Release Frequency: Varies
LEAD: Lead Inspection Database The Lead Poisoning Prevention and Control	Program lead inspection database.
Date of Government Version: 03/26/2014 Date Data Arrived at EDR: 03/27/2014 Date Made Active in Reports: 05/08/2014 Number of Days to Update: 42	Source: Department of Public Health Telephone: 860-509-7299 Last EDR Contact: 06/05/2015 Next Scheduled EDR Contact: 09/21/2015 Data Release Frequency: Varies
	scharge Sites nventory Data Layer (LWDS) includes point locations digitized from Lead mpiled by the Connecticut DEP. These maps locate surface and ground

The Leachate and Waste Water Discharge Inventory Data Layer (LWDS) includes point locations digitized from Leachate and Wastewater Discharge Source maps compiled by the Connecticut DEP. These maps locate surface and groundwater discharges that (1) have received a waste water discharge permit from the state or (2) are historic and now defunct waste sites or (3) are locations of accidental spills, leaks, or discharges of a variety of liquid or solid wastes.

Date of Government Ve Date Data Arrived at ED Date Made Active in Re Number of Days to Upda	PR: 10/21/2009 ports: 10/30/2009	Source: Department of Energy & Environmental Protection Telephone: N/A Last EDR Contact: 10/15/2014 Next Scheduled EDR Contact: 01/26/2015 Data Release Frequency: Varies
CT MANIFEST: Hazardous V Facility and manifest dat transporters to a tsd faci	ta. Manifest is a docum	ent that lists and tracks hazardous waste from the generator through
Date of Government Ver Date Data Arrived at ED Date Made Active in Re Number of Days to Upda	PR: 08/19/2013 ports: 10/03/2013	Source: Department of Energy & Environmental Protection Telephone: 860-424-3375 Last EDR Contact: 05/18/2015 Next Scheduled EDR Contact: 08/31/2015 Data Release Frequency: No Update Planned
NPDES: Wastewater Permit A listing of permits issue	•	
Date of Government Ver Date Data Arrived at ED Date Made Active in Re Number of Days to Upda	PR: 08/07/2015 ports: 09/01/2015	Source: Department of Energy & Environmental Protection Telephone: 860-424-3832 Last EDR Contact: 08/07/2015 Next Scheduled EDR Contact: 10/12/2015 Data Release Frequency: Varies

SEH: List of Significant Environmental Hazards Report to DEEP

The Significant Environmental Hazard Statute is intended to identify and abate short-term risks associated with specific environmental conditions identified in the statute. After abatement of short-term risks (meaning abatement of the significant environmental hazard condition), there may still be potential long-term risks associated with the release. However, a significant environmental hazard can be considered abated under the statute even though potential long-term risks may not have been addressed.

Date of Government Version: 06/30/2015 Date Data Arrived at EDR: 07/24/2015 Date Made Active in Reports: 08/05/2015 Number of Days to Update: 12 Source: Department of Energy & Environmental Protection Telephone: 860-424-3766 Last EDR Contact: 07/20/2015 Next Scheduled EDR Contact: 11/02/2015 Data Release Frequency: Varies

EDR HIGH RISK HISTORICAL RECORDS

EDR Exclusive Records

EDR MGP: EDR Proprietary Manufactured Gas Plants

The EDR Proprietary Manufactured Gas Plant Database includes records of coal gas plants (manufactured gas plants) compiled by EDR's researchers. Manufactured gas sites were used in the United States from the 1800's to 1950's to produce a gas that could be distributed and used as fuel. These plants used whale oil, rosin, coal, or a mixture of coal, oil, and water that also produced a significant amount of waste. Many of the byproducts of the gas production, such as coal tar (oily waste containing volatile and non-volatile chemicals), sludges, oils and other compounds are potentially hazardous to human health and the environment. The byproduct from this process was frequently disposed of directly at the plant site and can remain or spread slowly, serving as a continuous source of soil and groundwater contamination.

Date of Government Version: N/A
Date Data Arrived at EDR: N/A
Date Made Active in Reports: N/A
Number of Days to Update: N/A

Source: EDR, Inc. Telephone: N/A Last EDR Contact: N/A Next Scheduled EDR Contact: N/A Data Release Frequency: No Update Planned

EDR US Hist Auto Stat: EDR Exclusive Historic Gas Stations

EDR has searched selected national collections of business directories and has collected listings of potential gas station/filling station/service station sites that were available to EDR researchers. EDR's review was limited to those categories of sources that might, in EDR's opinion, include gas station/filling station/service station establishments. The categories reviewed included, but were not limited to gas, gas station, gasoline station, filling station, auto, automobile repair, auto service station, service station, etc. This database falls within a category of information EDR classifies as "High Risk Historical Records", or HRHR. EDR's HRHR effort presents unique and sometimes proprietary data about past sites and operations that typically create environmental concerns, but may not show up in current government records searches.

Date of Government Version: N/A Date Data Arrived at EDR: N/A Date Made Active in Reports: N/A Number of Days to Update: N/A Source: EDR, Inc. Telephone: N/A Last EDR Contact: N/A Next Scheduled EDR Contact: N/A Data Release Frequency: Varies

EDR US Hist Cleaners: EDR Exclusive Historic Dry Cleaners

EDR has searched selected national collections of business directories and has collected listings of potential dry cleaner sites that were available to EDR researchers. EDR's review was limited to those categories of sources that might, in EDR's opinion, include dry cleaning establishments. The categories reviewed included, but were not limited to dry cleaners, cleaners, laundry, laundromat, cleaning/laundry, wash & dry etc. This database falls within a category of information EDR classifies as "High Risk Historical Records", or HRHR. EDR's HRHR effort presents unique and sometimes proprietary data about past sites and operations that typically create environmental concerns, but may not show up in current government records searches.

Date of Government Version: N/A Date Data Arrived at EDR: N/A Date Made Active in Reports: N/A Number of Days to Update: N/A Source: EDR, Inc. Telephone: N/A Last EDR Contact: N/A Next Scheduled EDR Contact: N/A Data Release Frequency: Varies

EDR RECOVERED GOVERNMENT ARCHIVES

Exclusive Recovered Govt. Archives

RGA HWS: Recovered Government Archive State Hazardous Waste Facilities List The EDR Recovered Government Archive State Hazardous Waste database provides a list of SHWS incidents derived from historical databases and includes many records that no longer appear in current government lists. Compiled from Records formerly available from the Department of Energy & Environmental Protection formerly know as the DEP which changes in July 2011 in Connecticut.

Date of Government Version: N/A Date Data Arrived at EDR: 07/01/2013 Date Made Active in Reports: 01/02/2014 Number of Days to Update: 185 Source: Department of Energy & Environmental Protection Telephone: N/A Last EDR Contact: 06/01/2012 Next Scheduled EDR Contact: N/A Data Release Frequency: Varies

RGA LUST: Recovered Government Archive Leaking Underground Storage Tank

The EDR Recovered Government Archive Leaking Underground Storage Tank database provides a list of LUST incidents derived from historical databases and includes many records that no longer appear in current government lists. Compiled from Records formerly available from the Department of Energy & Environmental Protection formerly know as the DEP which changes in July 2011 in Connecticut.

Date of Government Version: N/ASource: Department of Energy & Environmental ProtectionDate Data Arrived at EDR: 07/01/2013Telephone: N/ADate Made Active in Reports: 01/02/2014Last EDR Contact: 06/01/2012Number of Days to Update: 185Next Scheduled EDR Contact: N/AData Release Frequency: Varies

OTHER DATABASE(S)

Depending on the geographic area covered by this report, the data provided in these specialty databases may or may not be complete. For example, the existence of wetlands information data in a specific report does not mean that all wetlands in the area covered by the report are included. Moreover, the absence of any reported wetlands information does not necessarily mean that wetlands do not exist in the area covered by the report.

NJ MANIFEST: Manifest Information

Hazardous waste manifest information.

Date of Government Version: 12/31/2013 Date Data Arrived at EDR: 07/17/2015 Date Made Active in Reports: 08/12/2015 Number of Days to Update: 26	Source: Department of Environmental Protection Telephone: N/A Last EDR Contact: 07/13/2015 Next Scheduled EDR Contact: 10/28/2015 Data Release Frequency: Annually
NY MANIFEST: Facility and Manifest Data Manifest is a document that lists and tracks ha facility.	azardous waste from the generator through transporters to a TSD
Date of Government Version: 08/01/2015 Date Data Arrived at EDR: 08/06/2015 Date Made Active in Reports: 08/24/2015 Number of Days to Update: 18	Source: Department of Environmental Conservation Telephone: 518-402-8651 Last EDR Contact: 08/06/2015 Next Scheduled EDR Contact: 11/16/2015 Data Release Frequency: Annually
PA MANIFEST: Manifest Information Hazardous waste manifest information.	
Date of Government Version: 12/31/2014 Date Data Arrived at EDR: 07/24/2015 Date Made Active in Reports: 08/18/2015 Number of Days to Update: 25	Source: Department of Environmental Protection Telephone: 717-783-8990 Last EDR Contact: 07/20/2015 Next Scheduled EDR Contact: 11/02/2015 Data Release Frequency: Annually
RI MANIFEST: Manifest information Hazardous waste manifest information	
Date of Government Version: 12/31/2013 Date Data Arrived at EDR: 06/19/2015 Date Made Active in Reports: 07/15/2015 Number of Days to Update: 26	Source: Department of Environmental Management Telephone: 401-222-2797 Last EDR Contact: 05/26/2015 Next Scheduled EDR Contact: 09/07/2015 Data Release Frequency: Annually
VT MANIFEST: Hazardous Waste Manifest Data Hazardous waste manifest information.	
Date of Government Version: 03/26/2015 Date Data Arrived at EDR: 06/03/2015 Date Made Active in Reports: 07/20/2015 Number of Days to Update: 47	Source: Department of Environmental Conservation Telephone: 802-241-3443 Last EDR Contact: 07/20/2015 Next Scheduled EDR Contact: 11/02/2015 Data Release Frequency: Annually
WI MANIFEST: Manifest Information Hazardous waste manifest information.	
Date of Government Version: 12/31/2014 Date Data Arrived at EDR: 03/19/2015 Date Made Active in Reports: 04/07/2015 Number of Days to Update: 19	Source: Department of Natural Resources Telephone: N/A Last EDR Contact: 06/11/2015 Next Scheduled EDR Contact: 09/28/2015 Data Release Frequency: Annually
Gases (Miscellaneous)) $N = Natural Gas Bundle(Miscellaneous)). This map includes informationis provided on a best effort basis and PennWellits fitness for any particular purpose. Such inform$	Petrochemicals, Gas Liquids (LPG/NGL), and Specialty (Natural Gas, Gas Liquids (LPG/NGL), and Specialty Gases copyrighted by PennWell Corporation. This information Corporation does not guarantee its accuracy nor warrant nation has been reprinted with the permission of PennWell.
Electric Power Transmission Line Data	

Source: PennWell Corporation

Telephone: 800-823-6277

This map includes information copyrighted by PennWell Corporation. This information is provided on a best effort basis and PennWell Corporation does not guarantee its accuracy nor warrant its fitness for any particular purpose. Such information has been reprinted with the permission of PennWell.

Sensitive Receptors: There are individuals deemed sensitive receptors due to their fragile immune systems and special sensitivity to environmental discharges. These sensitive receptors typically include the elderly, the sick, and children. While the location of all sensitive receptors cannot be determined, EDR indicates those buildings and facilities - schools, daycares, hospitals, medical centers, and nursing homes - where individuals who are sensitive receptors are likely to be located.

AHA Hospitals:

Source: American Hospital Association, Inc.

Telephone: 312-280-5991

The database includes a listing of hospitals based on the American Hospital Association's annual survey of hospitals.

Medical Centers: Provider of Services Listing

Source: Centers for Medicare & Medicaid Services

Telephone: 410-786-3000

A listing of hospitals with Medicare provider number, produced by Centers of Medicare & Medicaid Services,

a federal agency within the U.S. Department of Health and Human Services.

Nursing Homes

Source: National Institutes of Health

Telephone: 301-594-6248

Information on Medicare and Medicaid certified nursing homes in the United States.

Public Schools

Source: National Center for Education Statistics

Telephone: 202-502-7300

The National Center for Education Statistics' primary database on elementary

and secondary public education in the United States. It is a comprehensive, annual, national statistical database of all public elementary and secondary schools and school districts, which contains data that are

comparable across all states.

Private Schools

Source: National Center for Education Statistics Telephone: 202-502-7300

The National Center for Education Statistics' primary database on private school locations in the United States.

Daycare Centers: Licensed Child Care Facilities

Source: Department of Public Health Telephone: 860-509-8045

Flood Zone Data: This data, available in select counties across the country, was obtained by EDR in 2003 & 2011 from the Federal Emergency Management Agency (FEMA). Data depicts 100-year and 500-year flood zones as defined by FEMA.

NWI: National Wetlands Inventory. This data, available in select counties across the country, was obtained by EDR in 2002, 2005 and 2010 from the U.S. Fish and Wildlife Service.

State Wetlands Data: Tidal Wetlands

Source: Department of Energy & Environmental Protection Telephone: 860-424-4054

Current USGS 7.5 Minute Topographic Map Source: U.S. Geological Survey

STREET AND ADDRESS INFORMATION

© 2010 Tele Atlas North America, Inc. All rights reserved. This material is proprietary and the subject of copyright protection and other intellectual property rights owned by or licensed to Tele Atlas North America, Inc. The use of this material is subject to the terms of a license agreement. You will be held liable for any unauthorized copying or disclosure of this material.

GEOCHECK ®- PHYSICAL SETTING SOURCE ADDENDUM

TARGET PROPERTY ADDRESS

CITIZENS BLOCK 28-36 PARK PL VERNON ROCKVILLE, CT 06066

TARGET PROPERTY COORDINATES

Latitude (North):	41.8675 - 41° 52' 3.00''
Longitude (West):	72.4493 - 72° 26' 57.48"
Universal Tranverse Mercator:	Zone 18
UTM X (Meters):	711694.1
UTM Y (Meters):	4637997.5
Elevation:	424 ft. above sea level

USGS TOPOGRAPHIC MAP

Target Property Map:	5642449 ROCKVILLE, CT
Version Date:	2012
North Map:	5642417 ELLINGTON, CT
Version Date:	2012

EDR's GeoCheck Physical Setting Source Addendum is provided to assist the environmental professional in forming an opinion about the impact of potential contaminant migration.

Assessment of the impact of contaminant migration generally has two principal investigative components:

- Groundwater flow direction, and
 Groundwater flow velocity.

Groundwater flow direction may be impacted by surface topography, hydrology, hydrogeology, characteristics of the soil, and nearby wells. Groundwater flow velocity is generally impacted by the nature of the geologic strata.

GROUNDWATER FLOW DIRECTION INFORMATION

Groundwater flow direction for a particular site is best determined by a qualified environmental professional using site-specific well data. If such data is not reasonably ascertainable, it may be necessary to rely on other sources of information, such as surface topographic information, hydrologic information, hydrogeologic data collected on nearby properties, and regional groundwater flow information (from deep aquifers).

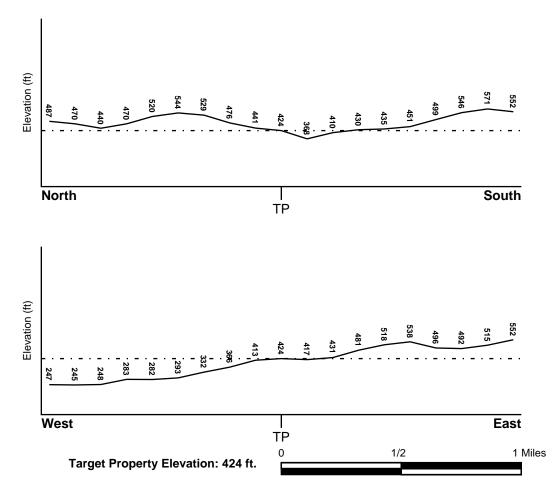
TOPOGRAPHIC INFORMATION

Surface topography may be indicative of the direction of surficial groundwater flow. This information can be used to assist the environmental professional in forming an opinion about the impact of nearby contaminated properties or, should contamination exist on the target property, what downgradient sites might be impacted.

TARGET PROPERTY TOPOGRAPHY

General Topographic Gradient: General SW

SURROUNDING TOPOGRAPHY: ELEVATION PROFILES



Source: Topography has been determined from the USGS 7.5' Digital Elevation Model and should be evaluated on a relative (not an absolute) basis. Relative elevation information between sites of close proximity should be field verified.

HYDROLOGIC INFORMATION

Surface water can act as a hydrologic barrier to groundwater flow. Such hydrologic information can be used to assist the environmental professional in forming an opinion about the impact of nearby contaminated properties or, should contamination exist on the target property, what downgradient sites might be impacted.

Refer to the Physical Setting Source Map following this summary for hydrologic information (major waterways and bodies of water).

FEMA FLOOD ZONE

Target Property County TOLLAND, CT	FEMA Flood <u>Electronic Data</u> YES - refer to the Overview Map and Detail Map
Flood Plain Panel at Target Property:	0901310005B - FEMA Q3 Flood data
Additional Panels in search area:	0901580015C - FEMA Q3 Flood data
NATIONAL WETLAND INVENTORY	
NWI Quad at Target Property ROCKVILLE	NWI Electronic <u>Data Coverage</u> YES - refer to the Overview Map and Detail Map

HYDROGEOLOGIC INFORMATION

Hydrogeologic information obtained by installation of wells on a specific site can often be an indicator of groundwater flow direction in the immediate area. Such hydrogeologic information can be used to assist the environmental professional in forming an opinion about the impact of nearby contaminated properties or, should contamination exist on the target property, what downgradient sites might be impacted.

Site-Specific Hydrogeological Data*:

Search Radius:	•	1.25 miles
Status:		Not found

AQUIFLOW®

Search Radius: 1.000 Mile.

EDR has developed the AQUIFLOW Information System to provide data on the general direction of groundwater flow at specific points. EDR has reviewed reports submitted by environmental professionals to regulatory authorities at select sites and has extracted the date of the report, groundwater flow direction as determined hydrogeologically, and the depth to water table.

	LOCATION	GENERAL DIRECTION
MAP ID	FROM TP	GROUNDWATER FLOW
A1	0 - 1/8 Mile SSW	E

For additional site information, refer to Physical Setting Source Map Findings.

GROUNDWATER FLOW VELOCITY INFORMATION

Groundwater flow velocity information for a particular site is best determined by a qualified environmental professional using site specific geologic and soil strata data. If such data are not reasonably ascertainable, it may be necessary to rely on other sources of information, including geologic age identification, rock stratigraphic unit and soil characteristics data collected on nearby properties and regional soil information. In general, contaminant plumes move more quickly through sandy-gravelly types of soils than silty-clayey types of soils.

GEOLOGIC INFORMATION IN GENERAL AREA OF TARGET PROPERTY

Geologic information can be used by the environmental professional in forming an opinion about the relative speed at which contaminant migration may be occurring.

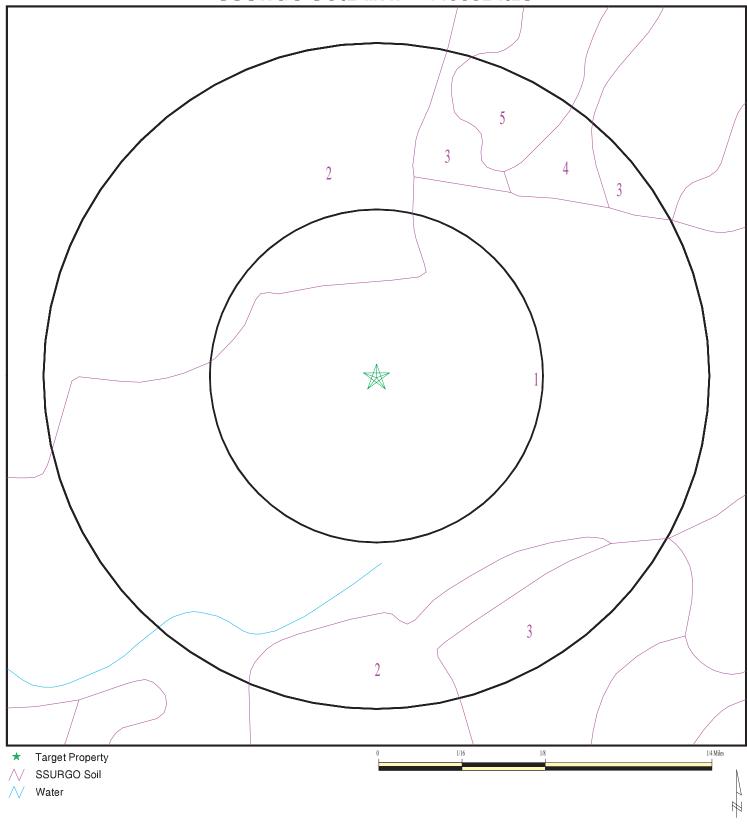
ROCK STRATIGRAPHIC UNIT

GEOLOGIC AGE IDENTIFICATION

Era:	Paleozoic	Category:	Plutonic and Intrusive Rocks
System:	Ordovian	0 1	
Series:	Lower Paleozoic granitic rocks		
Code:	Pzg1 (decoded above as Era, System & Ser	ries)	

Geologic Age and Rock Stratigraphic Unit Source: P.G. Schruben, R.E. Arndt and W.J. Bawiec, Geology of the Conterminous U.S. at 1:2,500,000 Scale - a digital representation of the 1974 P.B. King and H.M. Beikman Map, USGS Digital Data Series DDS - 11 (1994).





SITE NAME:	Citizens Block
ADDRESS:	28-36 PARK PL
LAT/LONG:	Vernon Rockville CT 06066 41.8675 / 72.4493

CONTACT: INQUIRY #:	Tighe & Bond Samantha Avis 4453324.2s October 30, 2015 1:55 pm		
Copyright © 2015 EDR, Inc. © 2010 Tele Atlas Rel. 07/2009.			

DOMINANT SOIL COMPOSITION IN GENERAL AREA OF TARGET PROPERTY

The U.S. Department of Agriculture's (USDA) Soil Conservation Service (SCS) leads the National Cooperative Soil Survey (NCSS) and is responsible for collecting, storing, maintaining and distributing soil survey information for privately owned lands in the United States. A soil map in a soil survey is a representation of soil patterns in a landscape. The following information is based on Soil Conservation Service SSURGO data.

Soil Map ID: 1	
Soil Component Name:	Urban land
Soil Surface Texture:	material
Hydrologic Group:	Not reported
Soil Drainage Class: Hydric Status: Unknown	
Corrosion Potential - Uncoated Steel:	Not Reported
Depth to Bedrock Min:	> 0 inches
Depth to Watertable Min:	> 0 inches

	Soil Layer Information						
Boundary Classification Saturated hydraulic							
Layer	Upper	Lower	Soil Texture Class	AASHTO Group	Unified Soil		Soil Reaction (pH)
1	0 inches	5 inches	material	Not reported	Not reported	Max: 141 Min: 0.07	Max: Min:

Soil Map ID: 2	
Soil Component Name:	Udorthents
Soil Surface Texture:	loam
Hydrologic Group:	Class C - Slow infiltration rates. Soils with layers impeding downward movement of water, or soils with moderately fine or fine textures.
Soil Drainage Class:	Well drained
Hydric Status: Unknown	
Corrosion Potential - Uncoated Steel:	Moderate
Depth to Bedrock Min:	> 0 inches
Depth to Watertable Min:	> 0 inches

Soil Layer Information							
Layer	Boundary			Classification		Saturated hydraulic	
	Upper	Lower	Soil Texture Class	AASHTO Group	Unified Soil	conductivity micro m/sec	Soil Reaction (pH)
1	0 inches	5 inches	loam	Silt-Clay Materials (more than 35 pct. passing No. 200), Silty Soils.	FINE-GRAINED SOILS, Silts and Clays (liquid limit less than 50%), silt.	Max: 14 Min: 4	Max: 7.8 Min: 4.5
2	5 inches	21 inches	gravelly loam	Silt-Clay Materials (more than 35 pct. passing No. 200), Silty Soils.	COARSE-GRAINED SOILS, Sands, Sands with fines, Silty Sand.	Max: 703 Min: 0.01	Max: 7.8 Min: 4.5
3	21 inches	79 inches	very gravelly sandy loam	Silt-Clay Materials (more than 35 pct. passing No. 200), Silty Soils.	COARSE-GRAINED SOILS, Sands, Sands with fines, Silty Sand.	Max: 703 Min: 0.01	Max: 7.8 Min: 4.5

Soil Map ID: 3				
Soil Component Name:	Charlton			
Soil Surface Texture:	fine sandy loam			
Hydrologic Group:	Class B - Moderate infiltration rates. Deep and moderately deep, moderately well and well drained soils with moderately coarse textures.			
Soil Drainage Class:	Well drained			
Hydric Status: Partially hydric				
Corrosion Potential - Uncoated Steel:	Moderate			
Depth to Bedrock Min:	> 74 inches			
Depth to Watertable Min:	> 0 inches			

Soil Layer Information							
	Boundary			Classification		Saturated hydraulic	
Layer	Upper	Lower	Soil Texture Class	AASHTO Group	Unified Soil	conductivity micro m/sec	Soil Reaction (pH)
1	0 inches	3 inches	fine sandy loam	Silt-Clay Materials (more than 35 pct. passing No. 200), Silty Soils.	COARSE-GRAINED SOILS, Sands, Sands with fines, Silty Sand.	Max: 42 Min: 4	Max: 6 Min: 4.5
2	3 inches	7 inches	fine sandy loam	Silt-Clay Materials (more than 35 pct. passing No. 200), Silty Soils.	COARSE-GRAINED SOILS, Sands, Sands with fines, Silty Sand.	Max: 42 Min: 4	Max: 6 Min: 4.5
3	7 inches	18 inches	fine sandy loam	Silt-Clay Materials (more than 35 pct. passing No. 200), Silty Soils.	COARSE-GRAINED SOILS, Sands, Sands with fines, Silty Sand.	Max: 42 Min: 4	Max: 6 Min: 4.5
4	18 inches	27 inches	gravelly fine sandy loam	Silt-Clay Materials (more than 35 pct. passing No. 200), Silty Soils.	COARSE-GRAINED SOILS, Sands, Sands with fines, Silty Sand.	Max: 42 Min: 4	Max: 6 Min: 4.5
5	27 inches	64 inches	gravelly fine sandy loam	Granular materials (35 pct. or less passing No. 200), Silty, or Clayey Gravel and Sand.	COARSE-GRAINED SOILS, Sands, Sands with fines, Silty Sand.	Max: 42 Min: 4	Max: 6 Min: 4.5

Soil Map ID: 4	
Soil Component Name:	Charlton
Soil Surface Texture:	fine sandy loam
Hydrologic Group:	Class B - Moderate infiltration rates. Deep and moderately deep, moderately well and well drained soils with moderately coarse textures.
Soil Drainage Class:	Well drained

Hydric Status: Partially hydric

Corrosion Potential - Uncoated Steel: Moderate

Depth to Bedrock Min: >74 inches

Depth to Watertable Min: > 0 inches

	Soil Layer Information						
	Boundary		Classification		fication	Saturated hydraulic	
Layer	Upper	Lower	Soil Texture Class	AASHTO Group	Unified Soil	conductivity micro m/sec	Soil Reaction (pH)
1	0 inches	3 inches	fine sandy loam	Silt-Clay Materials (more than 35 pct. passing No. 200), Silty Soils.	COARSE-GRAINED SOILS, Sands, Sands with fines, Silty Sand.	Max: 42 Min: 4	Max: 6 Min: 4.5
2	3 inches	7 inches	fine sandy loam	Silt-Clay Materials (more than 35 pct. passing No. 200), Silty Soils.	COARSE-GRAINED SOILS, Sands, Sands with fines, Silty Sand.	Max: 42 Min: 4	Max: 6 Min: 4.5
3	7 inches	18 inches	fine sandy loam	Silt-Clay Materials (more than 35 pct. passing No. 200), Silty Soils.	COARSE-GRAINED SOILS, Sands, Sands with fines, Silty Sand.	Max: 42 Min: 4	Max: 6 Min: 4.5
4	18 inches	27 inches	gravelly fine sandy loam	Silt-Clay Materials (more than 35 pct. passing No. 200), Silty Soils.	COARSE-GRAINED SOILS, Sands, Sands with fines, Silty Sand.	Max: 42 Min: 4	Max: 6 Min: 4.5
5	27 inches	64 inches	gravelly fine sandy loam	Granular materials (35 pct. or less passing No. 200), Silty, or Clayey Gravel and Sand.	COARSE-GRAINED SOILS, Sands, Sands with fines, Silty Sand.	Max: 42 Min: 4	Max: 6 Min: 4.5

Soil Map ID: 5

Soil Component Name:	Hollis
Soil Surface Texture:	highly decomposed plant material
Hydrologic Group:	Class D - Very slow infiltration rates. Soils are clayey, have a high water table, or are shallow to an impervious layer.
Soil Drainage Class:	Well drained

GEOCHECK[®] - PHYSICAL SETTING SOURCE SUMMARY

Hydric Status: Partially hydric

Corrosion Potential - Uncoated Steel: Low

Depth to Bedrock Min: > 2 inches

Depth to Watertable Min: > 0 inches

Soil Layer Information							
	Boundary Classification _ayer Upper Lower Soil Texture Class AASHTO Group Unified Soil		Classi	Classification			
Layer			Unified Soil	hydraulic conductivity micro m/sec	Soil Reaction (pH)		
1	0 inches	1 inches	highly decomposed plant material	A-8	FINE-GRAINED SOILS, Silts and Clays (liquid limit less than 50%), Organic Clay or Organic Silt.	Max: 42 Min: 14	Max: 5.5 Min: 3.5
2	1 inches	5 inches	gravelly fine sandy loam	Granular materials (35 pct. or less passing No. 200), Silty, or Clayey Gravel and Sand.	COARSE-GRAINED SOILS, Sands, Sands with fines, Silty Sand.	Max: 42 Min: 4	Max: 6 Min: 4.5
3	5 inches	9 inches	channery fine sandy loam	Silt-Clay Materials (more than 35 pct. passing No. 200), Silty Soils.	COARSE-GRAINED SOILS, Sands, Sands with fines, Silty Sand.	Max: 42 Min: 4	Max: 6 Min: 4.5
4	9 inches	14 inches	gravelly fine sandy loam	Silt-Clay Materials (more than 35 pct. passing No. 200), Silty Soils.	COARSE-GRAINED SOILS, Sands, Sands with fines, Silty Sand.	Max: 42 Min: 4	Max: 6 Min: 4.5
5	14 inches	18 inches		Not reported	Not reported	Max: 141 Min: 0.07	Max: Min:

LOCAL / REGIONAL WATER AGENCY RECORDS

EDR Local/Regional Water Agency records provide water well information to assist the environmental professional in assessing sources that may impact ground water flow direction, and in forming an opinion about the impact of contaminant migration on nearby drinking water wells.

GEOCHECK[®] - PHYSICAL SETTING SOURCE SUMMARY

WELL SEARCH DISTANCE INFORMATION

DATABASE	SEARCH DISTANCE (miles)
Federal USGS	1.000
Federal FRDS PWS	Nearest PWS within 1 mile
State Database	1.000

FEDERAL USGS WELL INFORMATION

		LOCATION
MAP ID	WELL ID	FROM TP
3	USGS40000229235	1/2 - 1 Mile SSE

FEDERAL FRDS PUBLIC WATER SUPPLY SYSTEM INFORMATION

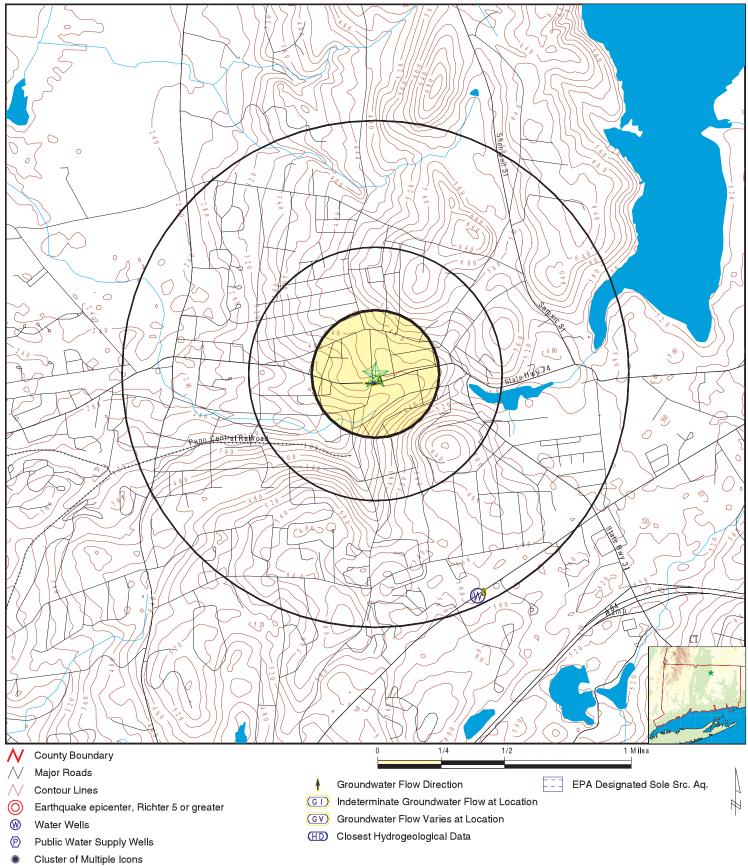
MAP ID	WELL ID	LOCATION FROM TP
A2	CT0480092	0 - 1/8 Mile SSW

Note: PWS System location is not always the same as well location.

STATE DATABASE WELL INFORMATION

		LOCATION
MAP ID	WELL ID	FROM TP
No Wells Found		

PHYSICAL SETTING SOURCE MAP - 4453324.2s



SITE NAME: Cit ADDRESS: 28- Ve LAT/LONG: 41.	-36 PARK PL ernon Rockville CT 06066	 Tighe & Bond Samantha Avis 4453324.2s October 30, 2015 1:54 pm

GEOCHECK®- PHYSICAL SETTING SOURCE MAP FINDINGS

Map ID Direction Distance							
Elevation						Database	EDR ID Number
A1 SSW 0 - 1/8 Mile Lower	Deepest Wa	er Flow: Water Table Depth: ater Table Depth: ater Table Depth:	820952 E Not Reported Not Reported Not Reported 01/22/1992			AQUIFLOW	34937
A2 SSW 0 - 1/8 Mile Lower						FRDS PWS	CT0480092
Epa region:		01 CT0480002		State:		СТ	
Pwsid: Pwsname:		CT0480092 ROBERT GALET	т				
City served:		Not Reported	1	State se	arved.	СТ	
Zip served:		Not Reported		Fips co		09013	
Status:		Closed		Pop srv		25	
Pwssvcconn	:	1		Source		Groundwater	
Pws type:		TNCWS		Owner:		Private	
Contact:		ROBERT GALET	т				
Contactor gn	ame:	Not Reported					
Contact phor	ne:	203-872-7327		Contact	address1:	Not Reported	
Contact addr	ress2:	27 LAWRENCE S	STREET	Contact	city:	ROCKVILLE	
Contact state		СТ		Contact	t zip:	06066	
Activity code	:	I					
Location Info	rmation:						
Name:	innation.	ROBERT GALET	т				
Pwstypcd:		TNCWS	•	Primsrc	cd:	GW	
Popserved:		25				•	
Add1:		Not Reported					
Add2:		27 LAWRENCE S	STREET				
City:		ROCKVILLE		State:		СТ	
Zip:		06066		Phone:		203-872-7327	
Cityserv:		Not Reported		Cntyser		Not Reported	
Stateserv:		СТ		Zipserv	:	Not Reported	
PWS ID:		CT0480092					
Date Initiated	4-	7706	Date Dear	ctivated.	Not Reported		
PWS Name:	J.	ROBERT GALET		silvaleu.	Not Reported		
i wo name.		27 LAWRENCE S					
		ROCKVILLE, CT					
Addressee /	Facility:	System Owner/R COUNTRY SQUI ROUTE 83 ELLINGTON, CT	RE RESTAURA				
Facility Latitu	ude:	41 52 00			Facility Longitude:	072 27 00	
City Served:		Not Reported					
Treatment C	lass:	Untreated			Population:	0000050	

Violations information not reported.

GEOCHECK®- PHYSICAL SETTING SOURCE MAP FINDINGS

Distance Elevation			Database	EDR ID Number
3 SSE 1/2 - 1 Mile			FED USGS	USGS40000229235
Higher	11000 07			
Org. Identifier:	USGS-CT	- Osatan		
Formal name:	USGS Connecticut Water Scienc	eCenter		
Monloc Identifier:	USGS-415117072263101			
Monloc name:	CT-V 51			
Monloc type:	Well			
Monloc desc:	Not Reported	Dreinensensenselver	Net Demented	
Huc code:	01080205	Drainagearea value:	Not Reported	
Drainagearea Units:	Not Reported	Contrib drainagearea:	Not Reported	
Contrib drainagearea units:		Latitude:	41.8548202	
Longitude:	-72.441473	Sourcemap scale:	Not Reported	
Horiz Acc measure:	1	Horiz Acc measure units:	seconds	
Horiz Collection method:	Interpolated from map			
Horiz coord refsys:	NAD83	Vert measure val:	550.00	
Vert measure units:	feet	Vertacc measure val:	5.	
Vert accmeasure units:	feet			
Vertcollection method:	Interpolated from topographic ma	•		
Vert coord refsys:	NGVD29	Countrycode:	US	
Aquifername:	New England crystalline-rock aqu	uifers		
Formation type:	Not Reported			
Aquifer type:	Not Reported			
Construction date:	1956	Welldepth:	100	
Welldepth units:	ft	Wellholedepth:	Not Reported	
Wellholedepth units:	Not Reported			

Ground-water levels, Number of Measurements: 1

Feet below Feet to Date Surface Sealevel

1956-02-01 12.00

AREA RADON INFORMATION

State Database: CT Radon

Radon Test Results

City	# Sites	< 4 Pci/L	4 < 10 Pci/L	10 < 20 Pci/L	20 < 50 Pci/L	50 < 100 Pci/L	> 100 Pci/L
Stafford Springs	2	2 (100)	0 (0)	0 (0)	0 (0)	0 (0)	0 (0)
Storrs	4	3 (75)	0 (0)	1 (25)	0 (0)	0 (0)	0 (0)
Tolland	15	10 (66.7)	4 (26.7)	1 (6.6)	0 (0)	0 (0)	0 (0)
Vernon	29	24 (82.7)	4 (13.8)	1 (3.5)	0 (0)	0 (0)	0 (0)
West Willington	1	1 (100)	0 (0)	0 (0)	0 (0)	0 (0)	0 (0)
Willington	1	2 (100)	0 (0)	0 (0)	0 (0)	0 (0)	0 (0)
Manchester	34	24 (70.6)	10 (29.4)	0 (0)	0 (0)	0 (0)	0 (0)
Amston	10	5 (50)	4 (40)	1 (10)	0 (0)	0 (0)	0 (0)
Andover	97	74 (76.3)	15 (15.5)	6 (6.2)	1 (1)	0 (0)	0 (0)
Bolton	10	7(70)	2 (20)	1 (10)	0 (0)	0 (0)	0 (0)
Columbia	11	8 (72.7)	3 (27.3)	0 (0)	0 (0)	0 (0)	0 (0)
Coventry	16	13 (81.25)	1 (6.25)	2 (12.5)	0 (0)	0 (0)	0 (0)
Ellington	19	15 (78.9)	2 (10.5)	2 (10.5)	0 (0)	0 (0)	0 (0)
Mansfield	100	87 (87)	13 (13)	0 (0)	0 (0)	0 (0)	0 (0)
Somers	2	2 (100)	0 (0)	0 (0)	0 (0)	0 (0)	0 (0)

Federal EPA Radon Zone for TOLLAND County: 2

Note: Zone 1 indoor average level > 4 pCi/L.

: Zone 2 indoor average level >= 2 pCi/L and <= 4 pCi/L.

: Zone 3 indoor average level < 2 pCi/L.

Federal Area Radon Information for Zip Code: 06066

Number of sites tested: 13

Area	Average Activity	% <4 pCi/L	% 4-20 pCi/L	% >20 pCi/L
Living Area - 1st Floor	0.150 pCi/L	100%	0%	0%
Living Area - 2nd Floor	Not Reported	Not Reported	Not Reported	Not Reported
Basement	2.123 pCi/L	85%	15%	0%

PHYSICAL SETTING SOURCE RECORDS SEARCHED

TOPOGRAPHIC INFORMATION

USGS 7.5' Digital Elevation Model (DEM)

Source: United States Geologic Survey

EDR acquired the USGS 7.5' Digital Elevation Model in 2002 and updated it in 2006. The 7.5 minute DEM corresponds to the USGS 1:24,000- and 1:25,000-scale topographic quadrangle maps. The DEM provides elevation data with consistent elevation units and projection.

Current USGS 7.5 Minute Topographic Map Source: U.S. Geological Survey

HYDROLOGIC INFORMATION

Flood Zone Data: This data, available in select counties across the country, was obtained by EDR in 2003 & 2011 from the Federal Emergency Management Agency (FEMA). Data depicts 100-year and 500-year flood zones as defined by FEMA.

NWI: National Wetlands Inventory. This data, available in select counties across the country, was obtained by EDR in 2002, 2005 and 2010 from the U.S. Fish and Wildlife Service.

State Wetlands Data: Tidal Wetlands

Source: Department of Energy & Environmental Protection Telephone: 860-424-4054

HYDROGEOLOGIC INFORMATION

AQUIFLOW^R Information System

Source: EDR proprietary database of groundwater flow information

EDR has developed the AQUIFLOW Information System (AIS) to provide data on the general direction of groundwater flow at specific points. EDR has reviewed reports submitted to regulatory authorities at select sites and has extracted the date of the report, hydrogeologically determined groundwater flow direction and depth to water table information.

GEOLOGIC INFORMATION

Geologic Age and Rock Stratigraphic Unit

Source: P.G. Schruben, R.E. Arndt and W.J. Bawiec, Geology of the Conterminous U.S. at 1:2,500,000 Scale - A digital representation of the 1974 P.B. King and H.M. Beikman Map, USGS Digital Data Series DDS - 11 (1994).

STATSGO: State Soil Geographic Database

Source: Department of Agriculture, Natural Resources Conservation Services

The U.S. Department of Agriculture's (USDA) Natural Resources Conservation Service (NRCS) leads the national Conservation Soil Survey (NCSS) and is responsible for collecting, storing, maintaining and distributing soil survey information for privately owned lands in the United States. A soil map in a soil survey is a representation of soil patterns in a landscape. Soil maps for STATSGO are compiled by generalizing more detailed (SSURGO) soil survey maps.

SSURGO: Soil Survey Geographic Database

Source: Department of Agriculture, Natural Resources Conservation Services (NRCS) Telephone: 800-672-5559

SSURGO is the most detailed level of mapping done by the Natural Resources Conservation Services, mapping scales generally range from 1:12,000 to 1:63,360. Field mapping methods using national standards are used to construct the soil maps in the Soil Survey Geographic (SSURGO) database. SSURGO digitizing duplicates the original soil survey maps. This level of mapping is designed for use by landowners, townships and county natural resource planning and management.

PHYSICAL SETTING SOURCE RECORDS SEARCHED

LOCAL / REGIONAL WATER AGENCY RECORDS

FEDERAL WATER WELLS

PWS: Public Water Systems

Source: EPA/Office of Drinking Water

Telephone: 202-564-3750

Public Water System data from the Federal Reporting Data System. A PWS is any water system which provides water to at least 25 people for at least 60 days annually. PWSs provide water from wells, rivers and other sources.

PWS ENF: Public Water Systems Violation and Enforcement Data

Source: EPA/Office of Drinking Water

Telephone: 202-564-3750

Violation and Enforcement data for Public Water Systems from the Safe Drinking Water Information System (SDWIS) after August 1995. Prior to August 1995, the data came from the Federal Reporting Data System (FRDS).

USGS Water Wells: USGS National Water Inventory System (NWIS)

This database contains descriptive information on sites where the USGS collects or has collected data on surface water and/or groundwater. The groundwater data includes information on wells, springs, and other sources of groundwater.

STATE RECORDS

Connecticut Leachate and Wastewater Discharge Sites

Source: Department of Environmental Protection

The Leachate and Waste Water Discharge Inventory Data Layer (LWDS) includes point locations digitized from Leachate and Wastewater Discharge Source maps compiled by the Connecticut DEP. These maps locate surface and groundwater discharges that (1) have received a waste water discharge permit from the state or (2) are historic and now defunct waste sites or (3) are locations of accidental spills, leaks, or discharges of a variety of liquid or solid wastes.

EPA-Approved Sole Source Aquifers in Connecticut

Source: EPA

Sole source aquifers are defined as an aquifer designated as the sole or principal source of drinking water for a given aquifer service area; that is, an aquifer which is needed to supply 50% or more of the drinking water for the area and for which there are no reasonable alternative sources should the aquifer become contaminated.

Community and Non-Community Water System Wells

Source: Department of Public Health, Water Supplies Section

Telephone: 860-509-7333

Active, emergency and inactive wells used for potable purposes that are owned and operated by active community and non-community water systems in Connecticut.

OTHER STATE DATABASE INFORMATION

RADON

State Database: CT Radon Source: Department of Public Health Telephone: 860-509-7367 Radon Statistical Summary

Area Radon Information

Source: USGS Telephone: 703-356-4020

The National Radon Database has been developed by the U.S. Environmental Protection Agency

(USEPA) and is a compilation of the EPA/State Residential Radon Survey and the National Residential Radon Survey. The study covers the years 1986 - 1992. Where necessary data has been supplemented by information collected at private sources such as universities and research institutions.

PHYSICAL SETTING SOURCE RECORDS SEARCHED

EPA Radon Zones Source: EPA Telephone: 703-356-4020 Sections 307 & 309 of IRAA directed EPA to list and identify areas of U.S. with the potential for elevated indoor radon levels.

OTHER

Airport Landing Facilities: Private and public use landing facilities Source: Federal Aviation Administration, 800-457-6656

Epicenters: World earthquake epicenters, Richter 5 or greater Source: Department of Commerce, National Oceanic and Atmospheric Administration

Earthquake Fault Lines: The fault lines displayed on EDR's Topographic map are digitized quaternary faultlines, prepared in 1975 by the United State Geological Survey

STREET AND ADDRESS INFORMATION

© 2010 Tele Atlas North America, Inc. All rights reserved. This material is proprietary and the subject of copyright protection and other intellectual property rights owned by or licensed to Tele Atlas North America, Inc. The use of this material is subject to the terms of a license agreement. You will be held liable for any unauthorized copying or disclosure of this material.

Citizens Block 28-36 PARK PL Vernon Rockville, CT 06066

Inquiry Number: 4453324.5 November 02, 2015

The EDR-City Directory Image Report



6 Armstrong Road Shelton, CT 06484 800.352.0050 www.edrnet.com

TABLE OF CONTENTS

SECTION

Executive Summary

Findings

City Directory Images

Thank you for your business. Please contact EDR at 1-800-352-0050 with any questions or comments.

Disclaimer - Copyright and Trademark Notice

This Report contains certain information obtained from a variety of public and other sources reasonably available to Environmental Data Resources, Inc. It cannot be concluded from this Report that coverage information for the target and surrounding properties does not exist from other sources. NO WARRANTY EXPRESSED OR IMPLIED, IS MADE WHATSOEVER IN CONNECTION WITH THIS REPORT. ENVIRONMENTAL DATA RESOURCES, INC. SPECIFICALLY DISCLAIMS THE MAKING OF ANY SUCH WARRANTIES, INCLUDING WITHOUT LIMITATION, MERCHANTABILITY OR FITNESS FOR A PARTICULAR USE OR PURPOSE. ALL RISK IS ASSUMED BY THE USER. IN NO EVENT SHALL ENVIRONMENTAL DATA RESOURCES, INC. BE LIABLE TO ANYONE, WHETHER ARISING OUT OF ERRORS OR OMISSIONS, NEGLIGENCE, ACCIDENT OR ANY OTHER CAUSE, FOR ANY LOSS OR DAMAGE, INCLUDING. WITHOUT LIMITATION, SPECIAL, INCIDENTAL, CONSEQUENTIAL, OR EXEMPLARY DAMAGES. ANY LIABILITY ON THE PART OF ENVIRONMENTAL DATA RESOURCES, INC. IS STRICTLY LIMITED TO A REFUND OF THE AMOUNT PAID FOR THIS REPORT. Purchaser accepts this Report "AS IS". Any analyses, estimates, ratings, environmental risk levels or risk codes provided in this Report are provided for illustrative purposes only, and are not intended to provide, nor should they be interpreted as providing any facts regarding, or prediction orforecast of, any environmental risk for any property. Only a Phase I Environmental Site Assessment performed by an environmental professional can provide information regarding the environmental risk for any property. Additionally, the information provided in this Report is not to be construed as legal advice.

Copyright 2015 by Environmental Data Resources, Inc. All rights reserved. Reproduction in any media or format, in whole or in part, of any report or map of Environmental Data Resources, Inc. or its affiliates is prohibited without prior written permission.

EDR and its logos (including Sanborn and Sanborn Map) are trademarks of Environmental Data Resources, Inc. or its affiliates. All other trademarks used herein are the property of their respective owners.

EXECUTIVE SUMMARY

DESCRIPTION

Environmental Data Resources, Inc.'s (EDR) City Directory Report is a screening tool designed to assist environmental professionals in evaluating potential liability on a target property resulting from past activities. EDR's City Directory Report includes a search of available city directory data at 5 year intervals.

RESEARCH SUMMARY

The following research sources were consulted in the preparation of this report. A check mark indicates where information was identified in the source and provided in this report.

<u>Year</u>	<u>Target Street</u>	<u>Cross Street</u>	<u>Source</u>
2013	\checkmark		Cole Information Services
2008	\checkmark		Cole Information Services
2003	\checkmark		Cole Information Services
1999	\checkmark		Cole Information Services
1995	\checkmark		Cole Information Services
1992	\checkmark		Cole Information Services
1973	\checkmark		Price & Lee's City Directory
1967	\checkmark		Price & Lee's City Directory
1961			Price & Lee's City Directory

RECORD SOURCES

EDR is licensed to reproduce certain City Directory works by the copyright holders of those works. The purchaser of this EDR City Directory Report may include it in report(s) delivered to a customer. Reproduction of City Directories without permission of the publisher or licensed vendor may be a violation of copyright.

FINDINGS

TARGET PROPERTY STREET

28-36 PARK PL Vernon Rockville, CT 06066

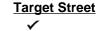
<u>Year</u>	<u>CD Image</u>	<u>Source</u>
PARK PL		
2013	pg A1	Cole Information Services
2008	pg A2	Cole Information Services
2003	pg A3	Cole Information Services
1999	pg A4	Cole Information Services
1995	pg A5	Cole Information Services
1992	pg A6	Cole Information Services
1973	pg A7	Price & Lee's City Directory
1973	pg A8	Price & Lee's City Directory
1967	pg A10	Price & Lee's City Directory
1967	pg A9	Price & Lee's City Directory
1961	pg A11	Price & Lee's City Directory

FINDINGS

CROSS STREETS

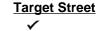
No Cross Streets Identified

City Directory Images



-

- 8 TOWN OF VERNON
- 14 TOWN OF ELLINGTON
- TOWN OF VERNON
- 26 TOWN OF VERNON
- 30 ROCKVILLE DOWNTOWN ASSOCIATION INC TOWN OF VERNON



-

Source Cole Information Services

- 14 TOWN OF VERNON
- 36 GARYS APPLIANCE



-

- 8 VERNON TOWN OF ADMINISTRATIVE
- 9 BISSELL L & SON INC
- 11 WIC WOMEN INFANTS CHILDREN
- 19 KABRICKS MUSIC STORE
- 20 CNCTCT STATE OF JDCL BRNCH
- 26 OCCUPANT UNKNOWN
- SENIOR CITIZEN CTR
- 28 OCCUPANT UNKNOWN
- 38 BOYAN SUSAN ATTY DUBEAU ROBERT C ATTY RYAN ATHERTON B ATTY RYAN DUBEAU
- 50 RAYMOND BALLARD



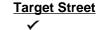
-

- 14 ROBERT HUNTER
- TOWN OF VERNON ADMINISTRATIVE DEPARTMENTS
- 26 SENIOR CITIZEN CENTER
- 30 BILLS USED FURNITURE AND MORE
- 36 GARYS APPLIANCE
- 48 OCCUPANT UNKNOWN



-

- 14 ELLINGTON PROBATE COURT PROBATE COURTS VERNON CIVIL DEFENSE VERNON DOG WARDEN VERNON PROBATE COURT
- 26 TOWN OF VERNON SENIOR CTR
- 28 LAROSA MARKET
- 32 GONZALEZ, MARIA HULL, BARRY KENISTON, WAYNE S RODRIGUEZ, M
- 36 GARYS APPLIANCE
- 80 HOUMAN, MARY



-

- 0 FIRST FEDERAL SV
- 14 RADY T F 3RD ATTY STATE PROBATE COURT VERNON PROBATE CT
- 26 SENIOR CITIZEN CNTR
- 28 PARK PL PIZZA DELVY
- 32 FRARY, BRIAN A HULL, BARRY MENDES, LUIS ZAYAS, MARILDA
- 324 KENISTON, WAYNE S

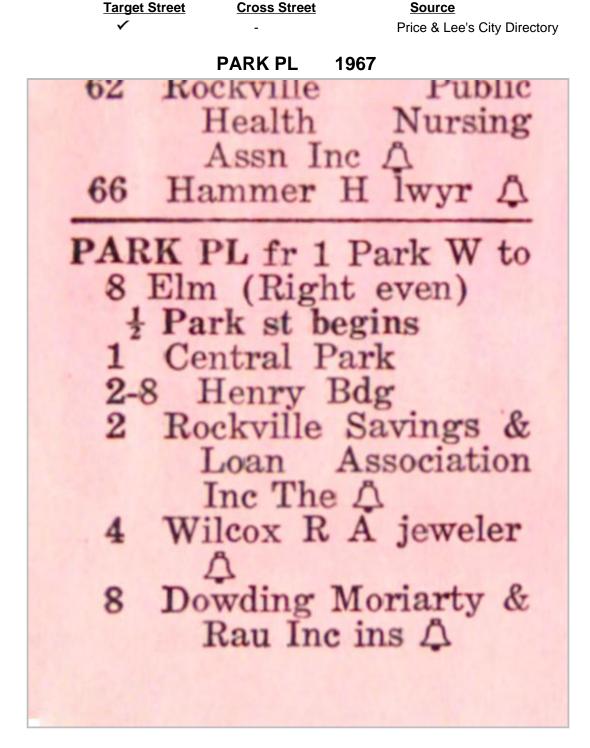
	<u>arget Street</u> ✓	Cross Street		ource
	*			ce & Lee's City Directory
		PARK PL	1973	
	ASSN	INC		
	EP 1	PARK W	TOP	ELM
		N/ ZIP		
-	1/2 P	ARK ST	BEGINS	
1		AL PARK		
2		FEDERA	-	
		NGS &	TTON	
	LUAN	ASSOCI	ATION	875-6233
14-				015-0255
20	MEMOR	IAL BDG		
14				
	TOWN	CLERKS (DFFICE	
				875-0759
	SUPER	IOR COU	RT ROO	M
				875-4467
14	and the second second			872-0519
		RICT OF		GIUN
		Sector Sector Sector Sector		875-4095
		TRAR OF		
		ARMY H		
14R		PLACE F	Contract of the second second	875-4670
	STAT			
14	R VAC	ANT		STATISTICS STATISTICS
	FITCH	HOSE CI	O NO 3	
				Shall Blink

Target	Street
\checkmark	

-

Source Price & Lee's City Directory

	PEOPLES SAVINGS BANK
	875-0338
	SAVINGS BANK 875-0338
1.11	LIFE INSURANCE
28	VACANT
30-	
38	CITIZENS BLK
32	RUSH HENRY
	STRICKLAND ARTHUR W
1.995	MC LAUGHLIN
	MYRTLE MRS
34	
Constants.	SEARS JOSEPH
	CRANE RICHARD
1.	STRICKLAND ARTHUR JR
1.1.15	CORDERRO MARTIN
	LATOUREAU BARBARA MRS
36	RANDALL F A 872-0547
	STATIONERY CO INC
0404 1	
	EST DR FR 96 WEST E TO DEAD ZIP CODE 06066
	30- 38 32 34 34



Target St	treet	Cross Street	Source	<u>1</u>
\checkmark		-	Price & Le	ee's City Directory
			4007	
		PARK PL		
E S	(VI	LLE DIRE	CTORY-	
	12	Nevens Al	hert G A	
2		Vacant	Nert a 25	
1	14-	20 Memori	al Rdo	
T		Vernon To		
2	11	Grand Arr		
			Court Dis-	
			Ellington	
1		A	Lington	
6		Judge of]	Probate A	
		Registrar		
t		Superior		
		Room L		
1		Tax Collec	tor A	
		Town Cler		
		Δ	and office	
-	141	· Fitch Hose	Co No 3	
		Park Place		
5		tion A		
	24	People's	Savings	
		Bank 🕰	~~~~~~~~~~~~~~~~~~~~~~~~~~~~~~~~~~~~~~~	
1		Savings I	Bank Life	
		Insuranc		
)	26	Vacant	-	
		Sherwin -	Williams	
i		Co The		
	30-	38 Citizens		
r	30	SNE Tel	CoA	
		DeZess Ge		
		Flannigan		
		Vacant		
	34	Wicykowsk		
-		Ionog Wol	For F A	
		Dalton Ro Gennette	bert E A	
		Gennette	Robert R	
		A		

4

Vacant Vacant

36

Cratty Sandra S Mrs

Randall F A Stationery Co Inc A


Target Street ✓

Cross Street

-

Source Price & Lee's City Directory

	PA	ARK PL 1961
		DUALU INO 21 4
	PAR	K PL fr 1 Park W to
	81	Elm (Right even)
	+	Park st begins
	1	Central Park Henry Bdg
	2-0	Elsie's Corset & Lin-
		gerie Shop A
	4	Wilcox R A jeweler
	6	A Randall F A Station-
		ery Co Inc A
	8	Dowding Moriarty &
	12	Rau Inc ins A Wright Luther A
		McCarthy Noel
	110	Samuels Nathaniel
	14-2	20 Memorial Bdg Vernon Town Hall
		Lee R C trucking A
		Assessors and Board of Tax Review
		Grand Army Hall
		Probate Court Dis-
		trict of Ellington
		Judge of Probate A
		Registrar of Voters
		Selectmen's Office
		Superior Court Room
		Tax Collector A
•		Town Clerk's Office
	14r	Fitch Hose Co No 3
	111	Park Place Fire Sta-
	~	tion A
	24	People's Savings Bank
		Savings Bank Life
		Insurance A
	26 28	Vacant Sherwin-Williams Co
	20	The paint A
	30-3	88 Citizens Blk
	30	SNE Tel Co A
	32	Alley William A A Doubleday Arthur R
		Doubleday Arthur R
		Vacant
	34	Filteau Gary R A
		Dowgiewicz E S A
		Sylvester Olin E Holmes John E O
		Holmes John E A Wicykowski W W A
		Jones Walter E
	0.0	Vacant
	36	Schaefer's Market Inc grocers
		ine grocers 4



Citizens Block 28-36 PARK PL Vernon Rockville, CT 06066

Inquiry Number: 4453324.9 October 30, 2015

The EDR Aerial Photo Decade Package



6 Armstrong Road, 4th Floor Shelton, Connecticut 06484 Toll Free: 800.352.0050 www.edrnet.com

EDR Aerial Photo Decade Package

Environmental Data Resources, Inc. (EDR) Aerial Photo Decade Package is a screening tool designed to assist environmental professionals in evaluating potential liability on a target property resulting from past activities. EDR's professional researchers provide digitally reproduced historical aerial photographs, and when available, provide one photo per decade.

When delivered electronically by EDR, the aerial photo images included with this report are for ONE TIME USE ONLY. Further reproduction of these aerial photo images is prohibited without permission from EDR. For more information contact your EDR Account Executive.

Thank you for your business. Please contact EDR at 1-800-352-0050 with any questions or comments.

Disclaimer - Copyright and Trademark Notice

This Report contains certain information obtained from a variety of public and other sources reasonably available to Environmental Data Resources, Inc. It cannot be concluded from this Report that coverage information for the target and surrounding properties does not exist from other sources. **NO WARRANTY EXPRESSED OR IMPLIED, IS MADE WHATSOEVER IN CONNECTION WITH THIS REPORT. ENVIRONMENTAL DATA RESOURCES, INC. SPECIFICALLY DISCLAIMS THE MAKING OF ANY SUCH WARRANTIES, INCLUDING WITHOUT LIMITATION, MERCHANTABILITY OR FITNESS FOR A PARTICULAR USE OR PURPOSE. ALL RISK IS ASSUMED BY THE USER. IN NO EVENT SHALL ENVIRONMENTAL DATA RESOURCES, INC. BE LIABLE TO ANYONE, WHETHER ARISING OUT OF ERRORS OR OMISSIONS, NEGLIGENCE, ACCIDENT OR ANY OTHER CAUSE, FOR ANY LOSS OF DAMAGE, INCLUDING, WITHOUT LIMITATION, SPECIAL, INCIDENTAL, CONSEQUENTIAL, OR EXEMPLARY DAMAGES. ANY LIABILITY ON THE PART OF ENVIRONMENTAL DATA RESOURCES, INC. IS STRICTLY LIMITED TO A REFUND OF THE AMOUNT PAID FOR THIS REPORT.** Purchaser accepts this Report AS IS. Any analyses, estimates, ratings, environmental risk levels or risk codes provided in this Report are provided for illustrative purposes only, and are not intended to provide, nor should they be interpreted as providing any facts regarding, or prediction or forecast of, any environmental risk for any property. Only a Phase I Environmental Site Assessment performed by an environmental professional can provide information regarding the environmental risk for any property. Additionally, the information provided in this Report is not to be construed as legal advice.

Copyright 2015 by Environmental Data Resources, Inc. All rights reserved. Reproduction in any media or format, in whole or in part, of any report or map of Environmental Data Resources, Inc., or its affiliates, is prohibited without prior written permission.

EDR and its logos (including Sanborn and Sanborn Map) are trademarks of Environmental Data Resources, Inc. or its affiliates. All other trademarks used herein are the property of their respective owners.

Date EDR Searched Historical Sources:

Aerial Photography October 30, 2015

Target Property:

28-36 PARK PL

Vernon Rockville, CT 06066

<u>Year</u>	Scale	<u>Details</u>	<u>Source</u>
1934	Aerial Photograph. Scale: 1"=500'	Flight Date: April 11, 1934	USGS
1941	Aerial Photograph. Scale: 1"=750'	Flight Date: October 17, 1941	EDR
1952	Aerial Photograph. Scale: 1"=250'	Flight Date: June 02, 1952	EDR
1959	Aerial Photograph. Scale: 1"=500'	Flight Date: October 29, 1959	USGS
1962	Aerial Photograph. Scale: 1"=500'	Flight Date: March 23, 1962	EDR
1965	Aerial Photograph. Scale: 1"=500'	Flight Date: April 03, 1965	EDR
1977	Aerial Photograph. Scale: 1"=500'	Flight Date: March 01, 1977	USDA
1986	Aerial Photograph. Scale: 1"=500'	Flight Date: March 18, 1986	USGS
1990	Aerial Photograph. Scale: 1"=500'	Flight Date: April 19, 1990	EDR
1990	Aerial Photograph. Scale: 1"=500'	DOQQ - acquisition dates: April 23, 1990	USGS/DOQQ
1995	Aerial Photograph. Scale: 1"=500'	Flight Date: April 25, 1995	EDR
2005	Aerial Photograph. Scale: 1"=500'	Flight Year: 2005	USDA/NAIP
2006	Aerial Photograph. Scale: 1"=500'	Flight Year: 2006	USDA/NAIP
2008	Aerial Photograph. Scale: 1"=500'	Flight Year: 2008	USDA/NAIP
2010	Aerial Photograph. Scale: 1"=500'	Flight Year: 2010	USDA/NAIP
2012	Aerial Photograph. Scale: 1"=500'	Flight Year: 2012	USDA/NAIP

			FROM
			EN
INQUIRY #: <u>4453324.9</u> YEAR: <u>1934</u>	N		
│	R	REAL PRIM	










I and the second second second second		Biti
The state of the state of the state	THE PARTY NAMES	
		and a
	Test strand the state of the state of the	18
		10
And And A THINK		10
an appropriate and the second	and a second	1
- Jama - La - Anta - Anta - Anta		1
and the second states		C.
		-
and and a fair and a said		
The state of the s		5
STATION AND AND AND AND AND AND AND AND AND AN		-
A PARTY AND A PART		P.L
The man and the set		3
	Apon Du De TUD	3
a Martin Salar Martin		2
The set of the set of the set		51
1 - (C		Sec.
and the second second second second		4
9 7 1 1 1 1 1 1 1 1 1 1 1 1 1 1 1 1 1 1		
The sease the sease in the sease of the	The state of the s	1
AL AND ALL ALL DE ALL	and the second s	-
And a start and a second of the		4.
2001120 - 200 - 100 - 100 - 100 - 100 - 100 - 100 - 100 - 100 - 100 - 100 - 100 - 100 - 100 - 100 - 100 - 100 -		A and
איידייני ביורי הרא שר הרא		
		-
1 1 1 1 1	11 Alton of the states	a d
		1
	A A A A A A A A A A A A A A A A A A A	-
La Hard ?		-
	The Market Aller and Aller	14.
ET STATE	Share and the second state of the second sec	10
	「「「「「「「「「「」」」	2.4
A REAL PROPERTY OF THE REAL		
		14
1. 1. 1.	Matter and the second second	
- 4-1 11 1 T 1 1		7
	main and a second second	5
INQUIRY #: _4453324.9		1
52 N	a state of the sta	5
YEAR: 1965		
⊨ = 500'		1

			ARE CARACTER
AND A DESCRIPTION OF CARDING AND		The second second	107 F 40400
and the section of the section of the			
A 10 YO 10 Y			
and show his start			10 m 1 m 7 m 6
	0 1 1 1 1 1 1 1 1 1 1 1 1 1 1 1 1 1 1 1	CONTRACTOR AND AND	Sec. Beach
Contraction of the second second	10 Y 20 10 10 10		CLAPSER !!
the state of the s	1 - 7 - 1 - 1 - 1 - 1 - 1 - 1 - 1 - 1 -		
AND REAL AND REAL PROPERTY OF	1. A	a second second	OL MARK THE WAY
THE ALL DRIVE AND A DEAL PROPERTY OF		100 100 100 100 100 100 100 100 100 100	
A DATE OF A DESCRIPTION		and the second second	CONTRACTOR OF MUSIC
		100 100 100 100 100 100 100 100 100 100	10 10 10 10 10 10 10 10 10 10 10 10 10 1
CARDEN FOR THE REAL PROPERTY OF			Contraction of the
Jane Land Science Con-			
COTTEN IN TATAS IN LOS		S WAR ATTA SMEDUC	1000 1000
	A STREET AND A	MALESCE MUCH	1. A. S. S.
	Contractive and the second second	A PARTICIPACIÓN DE SAN	1 - 1 - 2 - A
and the second second second	A Dist 2010	1	
15 - TO 10 - 59 - 5 - 5 - 5 - 5 - 5 - 5 - 5 - 5 -	1 1 1 1 1 1 1 1 1 1 1 1 1 1 1 1 1 1 1	And Address And	34
	and then a series and	IL C MALE TAD	A 10 10 10 10 10 10 10 10 10 10 10 10 10
	A STATE OF THE OWNER OF THE	State Beach Pres	1999 - 1997 -
	10P251006-7	46.9 44	
			The State of State
2		and the second second second	
1. 1. 1. 1. 1. 1. 1. 1. 1. 1. 1. 1. 1. 1	And the second second		A
PORTAL MALE LAST		A-0	19 A. A. A. A.
ALL PROVIDE THE CASE OF	A 10 - 10	18. 16 PA.	- 1 Tes
AND A STORE TO ALL AS	A CONTRACT OF A CONTRACT OF		3
	1. ST		1
THE REAL PROPERTY AND			1 1 1 1 1
Lange Lange	and the second build	and the second second	
A TABLE I A TABLE A			
Plant Provide American State		and the second second	-27 DE -V
15.7 Seller		· · · ·	
		AN P	A. Bar
100 - 10 Junited 2.3	N	A BARAN	
it want and a stand the stand of	and the state	in the second second	18 S
ALL	and the second second		and the second
CONTRACTOR 1- 201 PARA			The second se
TURNED AND THE	1. 1. 1. 1. 1.		a start should be
the second last			
STATISTICS AND THE	A CASE AND A		5
States I and the state	S Product day of the		12 - Carl 10 - C
		A A A A A	Carles and
ALCONOMIC AND A REAL PROPERTY.	State of the second	The second states and	
The second se		And the second second	the second second
		12 20 20 20 20 20 20 20 20 20 20 20 20 20	A CONTRACTOR OF
		T BUILDING WATER	
A THE REPORT OF A DECK OF			Same and a
	States	and the second in	A 2 1 1 2 2 2
	State Barrist F. H. H.	C. C. C. C. C. C. C. C.	1997 - 1976 P 34
	Service and	all the Taylor	
A CONTRACTOR OF THE OWNER		CD _ BEAMER	the set
In Pallacia Street in State	A CONTRACTOR		and the damage
			2.4
			A PART SUPEL
YEAR: 1977	Statistics Statistics	THE PARTY OF	
= 500'	DI SHAT HERE W	and the second se	1 - C.M.
		100 A 10 A 10 A	Column Walter







	- 1
	- 9 -
	6 -
	1
	1
A CALLER AND A CAL	ч
and the second sec	
Souther starting the start of t	N
	-
	N
	200
	1
	•
	•
L'Americant - Sector	
	•
	0
A DETENDED A DETENDED	
	1-
	1
	1
	1
INQUIRY #: 4453324.9	
YEAR: 1995	•
= 500'	5











Citizens Block 28-36 PARK PL Vernon Rockville, CT 06066

Inquiry Number: 4453324.4 October 30, 2015

EDR Historical Topographic Map Report



6 Armstrong Road, 4th Floor Shelton, Connecticut 06484 Toll Free: 800.352.0050 www.edrnet.com

EDR Historical Topographic Map Report

Environmental Data Resources, Inc.s (EDR) Historical Topographic Map Report is designed to assist professionals in evaluating potential liability on a target property resulting from past activities. EDRs Historical Topographic Map Report includes a search of a collection of public and private color historical topographic maps, dating back to the early 1900s.

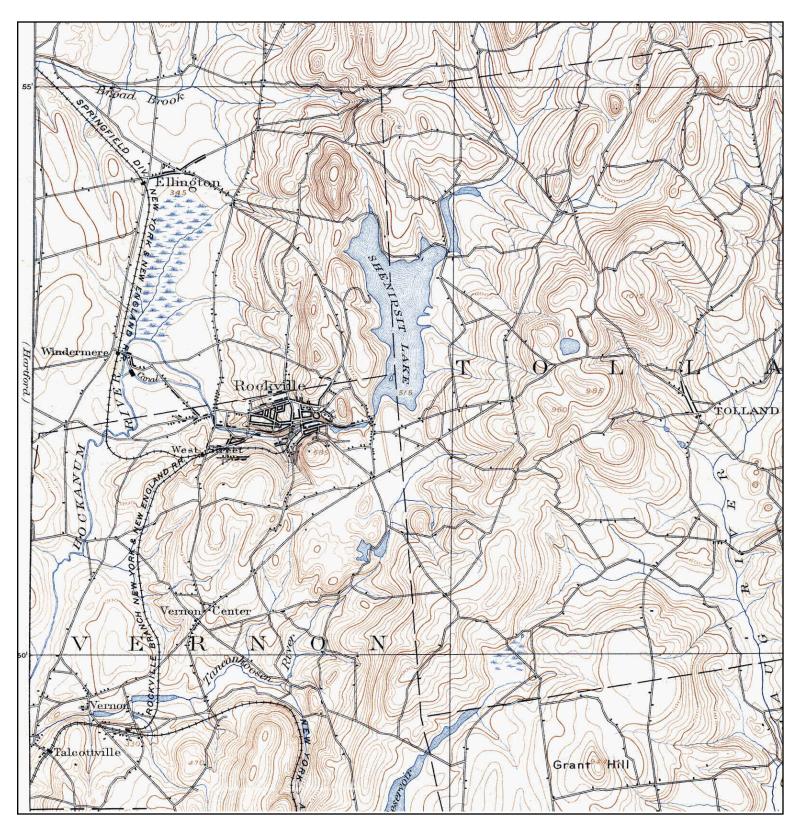
Thank you for your business. Please contact EDR at 1-800-352-0050 with any questions or comments.

Disclaimer - Copyright and Trademark Notice

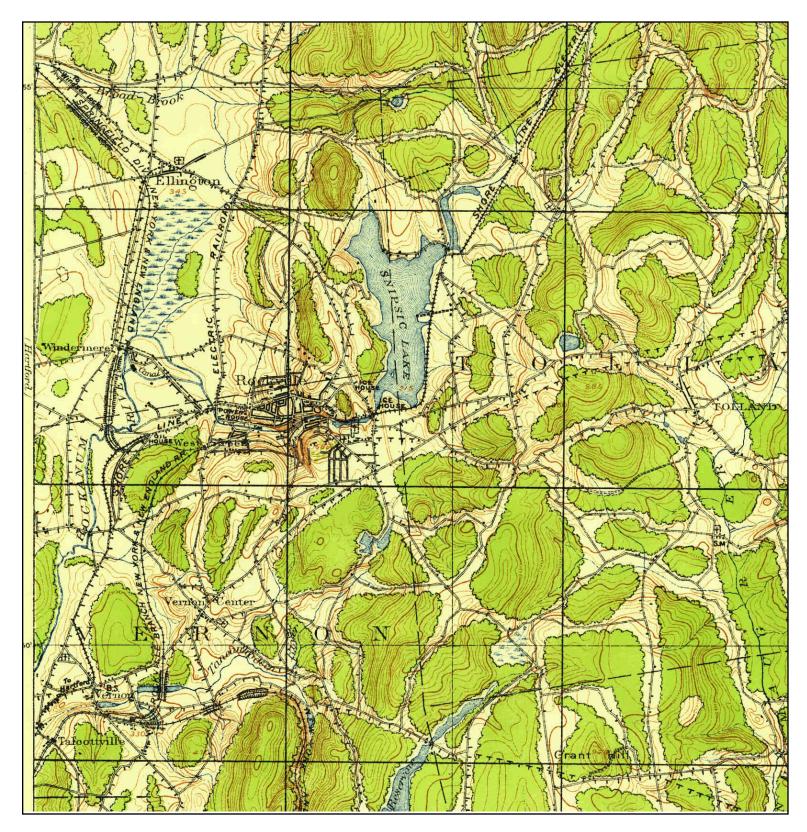
This Report contains certain information obtained from a variety of public and other sources reasonably available to Environmental Data Resources, Inc. It cannot be concluded from this Report that coverage information for the target and surrounding properties does not exist from other sources. **NO WARRANTY EXPRESSED OR IMPLIED, IS MADE WHATSOEVER IN CONNECTION WITH THIS REPORT. ENVIRONMENTAL DATA RESOURCES, INC. SPECIFICALLY DISCLAIMS THE MAKING OF ANY SUCH WARRANTIES, INCLUDING WITHOUT LIMITATION, MERCHANTABILITY OR FITNESS FOR A PARTICULAR USE OR PURPOSE. ALL RISK IS ASSUMED BY THE USER. IN NO EVENT SHALL ENVIRONMENTAL DATA RESOURCES, INC. BE LIABLE TO ANYONE, WHETHER ARISING OUT OF ERRORS OR OMISSIONS, NEGLIGENCE, ACCIDENT OR ANY OTHER CAUSE, FOR ANY LOSS OF DAMAGE, INCLUDING, WITHOUT LIMITATION, SPECIAL, INCIDENTAL, CONSEQUENTIAL, OR EXEMPLARY DAMAGES. ANY LIABILITY ON THE PART OF ENVIRONMENTAL DATA RESOURCES, INC. IS STRICTLY LIMITED TO A REFUND OF THE AMOUNT PAID FOR THIS REPORT.** Purchaser accepts this Report AS IS. Any analyses, estimates, ratings, environmental risk levels or risk codes provided in this Report are provided for illustrative purposes only, and are not intended to provide, nor should they be interpreted as providing any facts regarding, or prediction or forecast of, any environmental risk for any property. Only a Phase I Environmental Site Assessment performed by an environmental professional can provide information regarding the environmental risk for any property. Additionally, the information provided in this Report is not to be construed as legal advice.

Copyright 2015 by Environmental Data Resources, Inc. All rights reserved. Reproduction in any media or format, in whole or in part, of any report or map of Environmental Data Resources, Inc., or its affiliates, is prohibited without prior written permission.

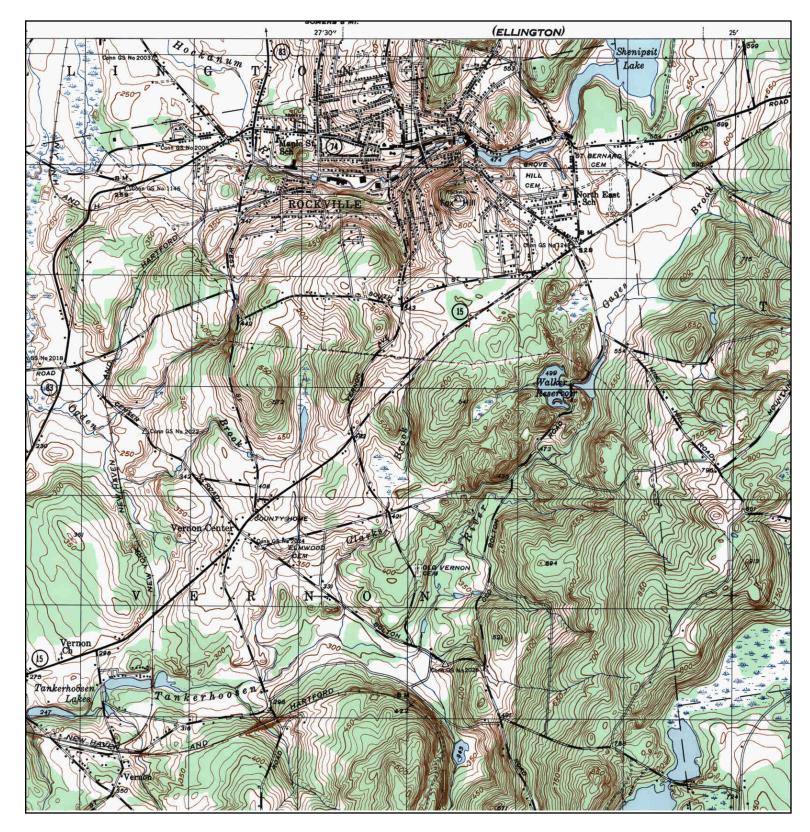
EDR and its logos (including Sanborn and Sanborn Map) are trademarks of Environmental Data Resources, Inc. or its affiliates. All other trademarks used herein are the property of their respective owners.



TARGET QUAD SITE NAME: Citizens Block CLIENT: Tighe & Bond Ν NAME: TOLLAND ADDRESS: 28-36 PARK PL CONTACT: Samantha Avis MAP YEAR: 1892 Vernon Rockville, CT 06066 INQUIRY#: 4453324.4 LAT/LONG: 41.8675 / -72.4493 RESEARCH DATE: 10/30/2015 SERIES: 15 1:62500 SCALE:



Tighe & Bond TARGET QUAD SITE NAME: Citizens Block CLIENT: Ν TOLLAND Samantha Avis NAME: ADDRESS: 28-36 PARK PL CONTACT: MAP YEAR: 1915 Vernon Rockville, CT 06066 INQUIRY#: 4453324.4 RESEARCH DATE: 10/30/2015 LAT/LONG: 41.8675 / -72.4493 SERIES: 15 SCALE: 1:62500

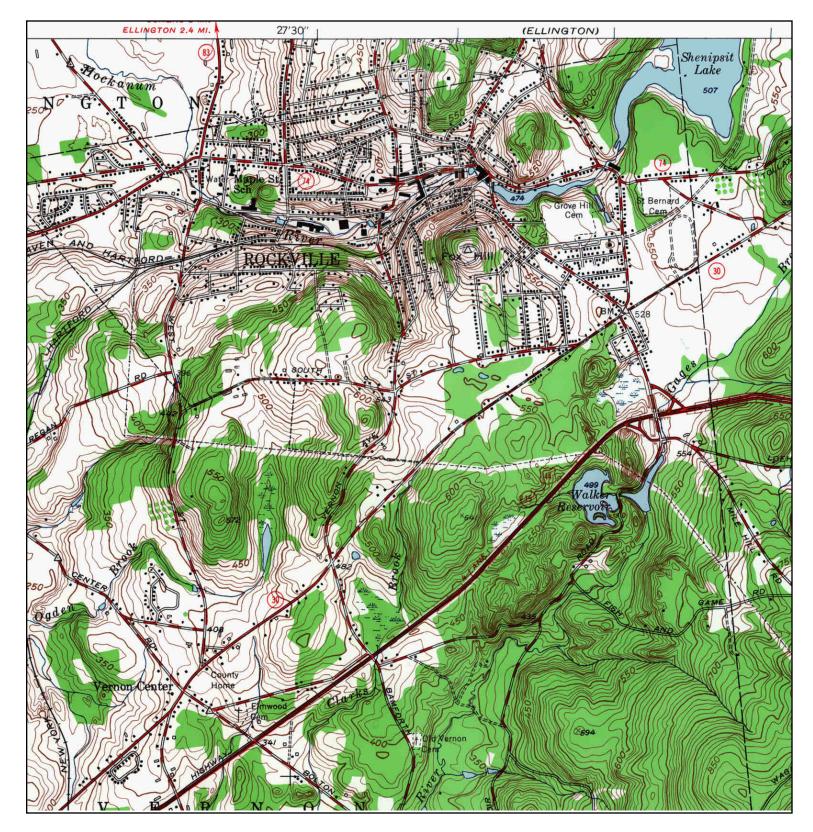


TARGET QUAD NAME: ROCKVILLE MAP YEAR: 1944

Ν

SERIES: 7.5 SCALE: 1:316

7.5 1:31680 SITE NAME: Citizens Block ADDRESS: 28-36 PARK PL Vernon Rockville, CT 06066 LAT/LONG: 41.8675 / -72.4493 CLIENT: Tighe & Bond CONTACT: Samantha Avis INQUIRY#: 4453324.4 RESEARCH DATE: 10/30/2015

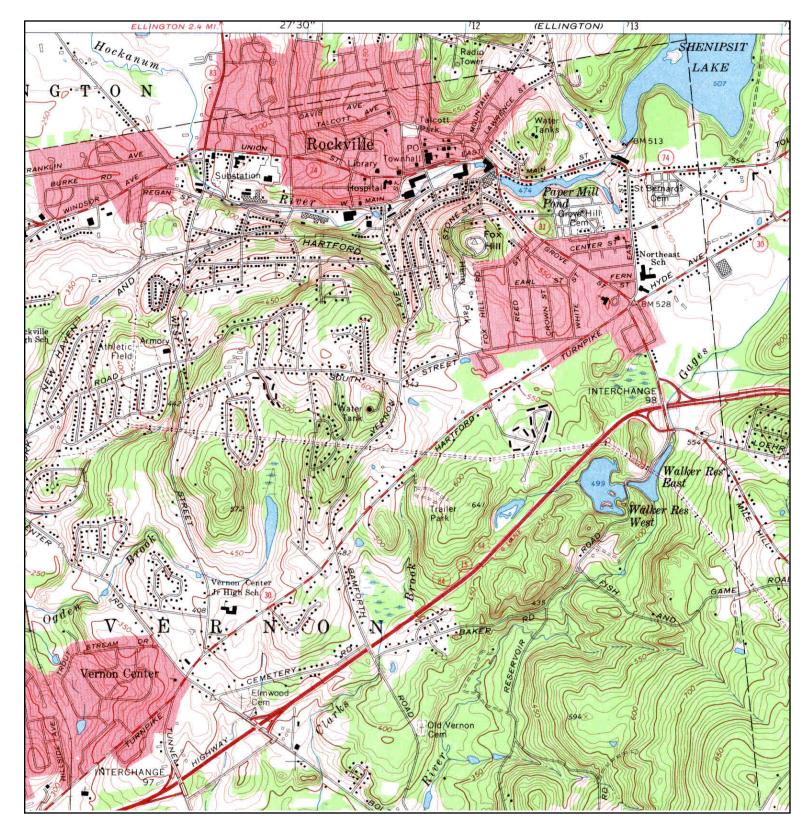


TARGET QUADNAME:ROCKVILLEMAP YEAR:1953

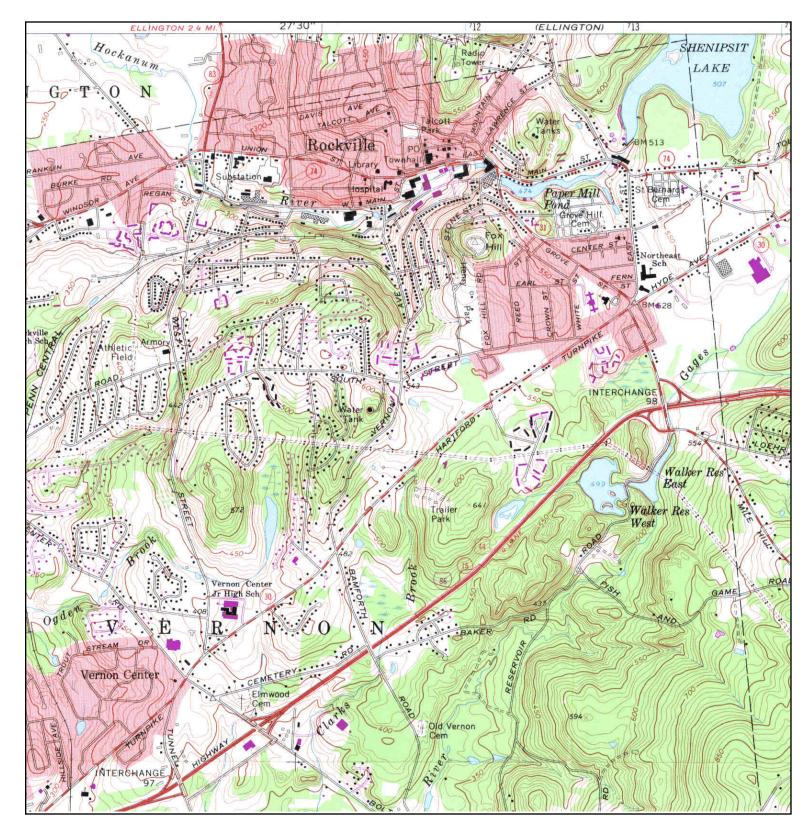
Ν

SERIES: 7.5 SCALE: 1:24

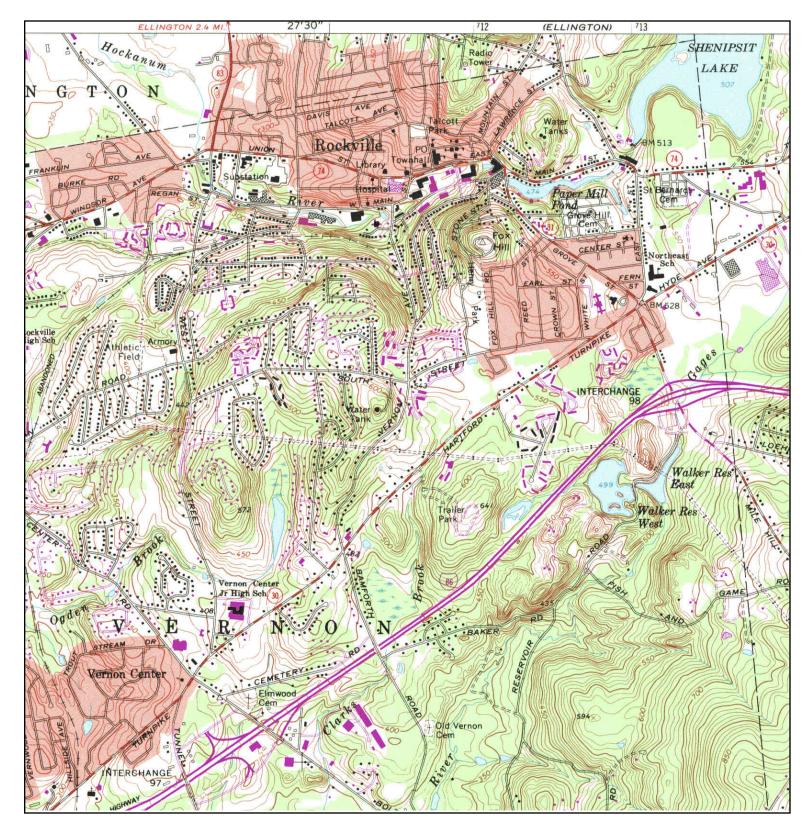
7.5 1:24000 SITE NAME: Citizens Block ADDRESS: 28-36 PARK PL Vernon Rockville, CT 06066 LAT/LONG: 41.8675 / -72.4493 CLIENT: Tighe & Bond CONTACT: Samantha Avis INQUIRY#: 4453324.4 RESEARCH DATE: 10/30/2015



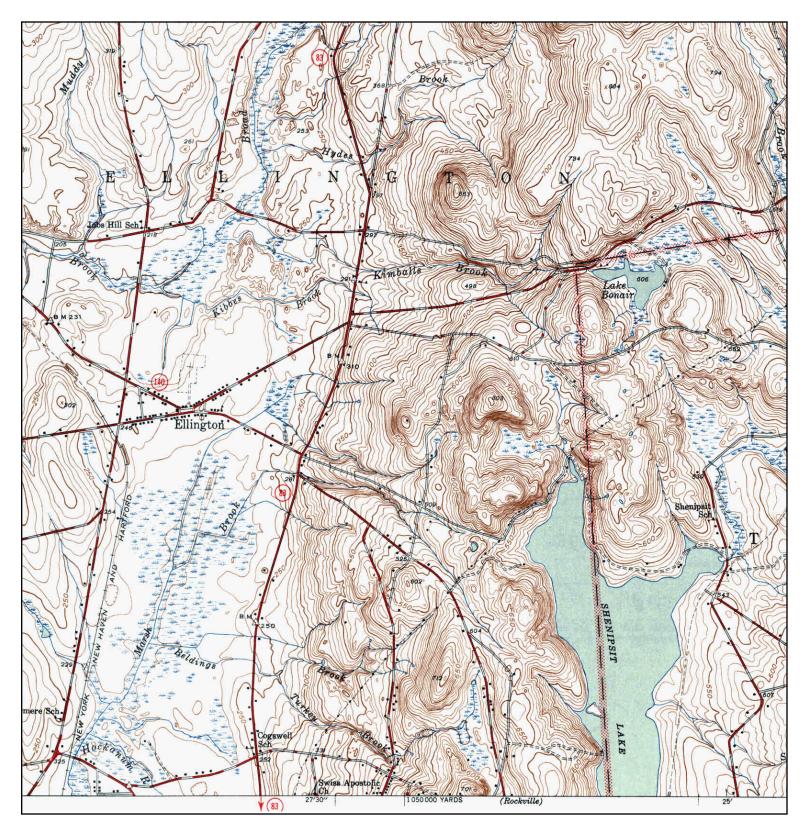
TARGET QUAD SITE NAME: Citizens Block Tighe & Bond CLIENT: Ν NAME: ROCKVILLE ADDRESS: 28-36 PARK PL CONTACT: Samantha Avis **MAP YEAR: 1967** Vernon Rockville, CT 06066 INQUIRY#: 4453324.4 **RESEARCH DATE: 10/30/2015** LAT/LONG: 41.8675 / -72.4493 SERIES: 7.5 SCALE: 1:24000



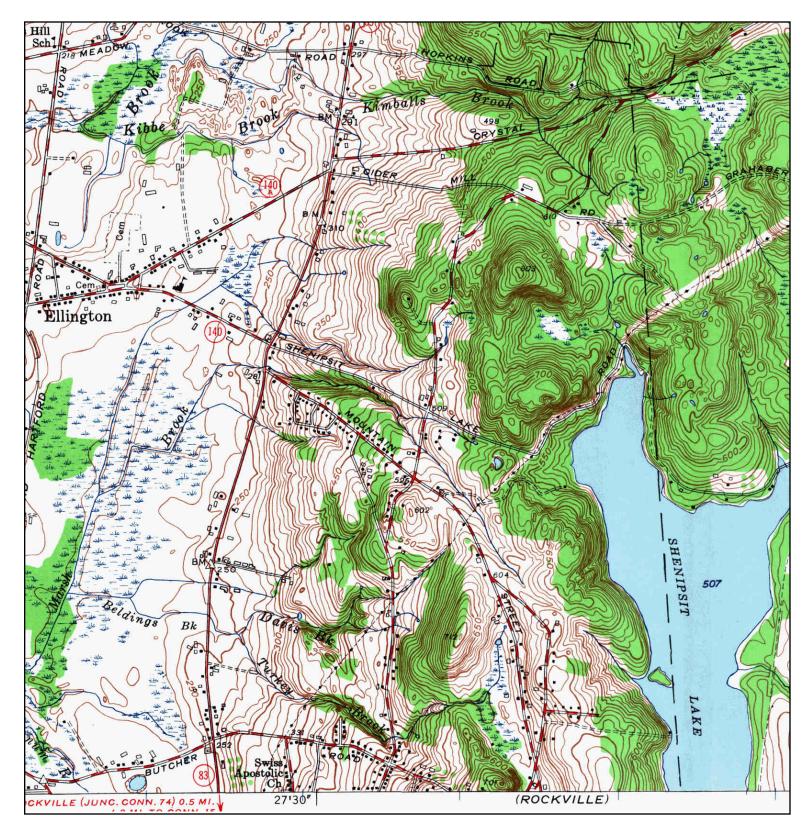
N NAME: ROCKVILLE ADDRESS: 28-36 PARK PL CONTACT: Samantha Avis MAP YEAR: 1972 Vernon Rockville, CT 06066 INQUIRY#: 4453324.4 PHOTOREVISED FROM :1967 LAT/LONG: 41.8675 / -72.4493 RESEARCH DATE: 10/30/2015 SERIES: 7.5 SCALE: 1:24000 1:24000 1:24000 1:24000	≥	P YEAR: 1972 DTOREVISED FROM :1967 RIES: 7.5		
---	----------	--	--	--



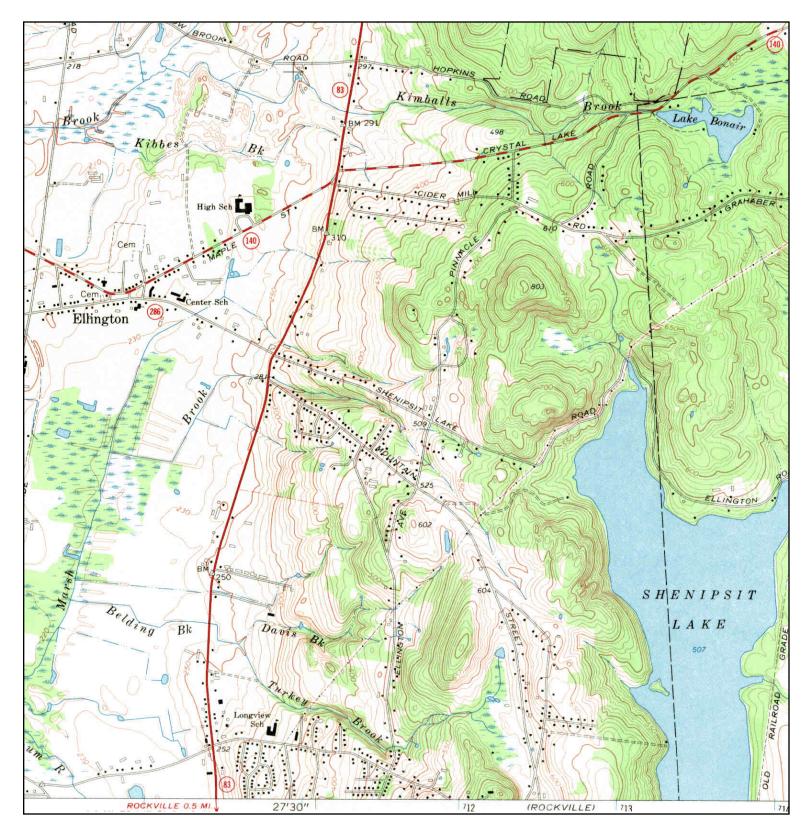
z	TARGET QU NAME: MAP YEAR: PHOTOREV SERIES: SCALE:	ROCKVILLE	ADDRESS:	Citizens Block 28-36 PARK PL Vernon Rockville, CT 06066 41.8675 / -72.4493	CLIENT: CONTACT: INQUIRY#: RESEARCH	Tighe & Bond Samantha Avis 4453324.4 DATE: 10/30/2015



ſ		ADJOINING	QUAD				
		NAME:	ELLINGTON	SITE NAME:	Citizens Block	CLIENT:	Tighe & Bond
	N	MAP YEAR:	1946	ADDRESS:	28-36 PARK PL	CONTACT:	Samantha Avis
					Vernon Rockville, CT 06066	INQUIRY#:	4453324.4
		SERIES:	7.5	LAT/LONG:	41.8675 / -72.4493	RESEARCH	DATE: 10/30/2015
	•	SCALE:	1:31680				



Γ		ADJOINING	QUAD				
		NAME:	ELLINGTON	SITE NAME:	Citizens Block	CLIENT:	Tighe & Bond
	N	MAP YEAR:	1953	ADDRESS:	28-36 PARK PL	CONTACT:	Samantha Avis
	▲				Vernon Rockville, CT 06066	INQUIRY#:	4453324.4
		SERIES:	7.5	LAT/LONG:	41.8675 / -72.4493	RESEARCH	DATE: 10/30/2015
		SCALE:	1:24000				



Γ		ADJOINING	QUAD				
		NAME:	ELLINGTON	SITE NAME:	Citizens Block	CLIENT:	Tighe & Bond
	N	MAP YEAR:	1967	ADDRESS:	28-36 PARK PL	CONTACT:	Samantha Avis
	▲				Vernon Rockville, CT 06066	INQUIRY#:	4453324.4
		SERIES:	7.5	LAT/LONG:	41.8675 / -72.4493	RESEARCH	DATE: 10/30/2015
		SCALE:	1:24000				



ADJOINING QUAD NAME: ELLINGTON SITE NAME: Citizens Block CLIENT: Tighe & Bond Ν MAP YEAR: 1972 ADDRESS: 28-36 PARK PL CONTACT: Samantha Avis PHOTOREVISED FROM :1967 Vernon Rockville, CT 06066 INQUIRY#: 4453324.4 SERIES: 7.5 LAT/LONG: RESEARCH DATE: 10/30/2015 41.8675 / -72.4493 SCALE: 1:24000



N	ADJOINING NAME: MAP YEAR:	ELLINGTON		Citizens Block 28-36 PARK PL	CLIENT: CONTACT:	Tighe & Bond Samantha Avis
	PHOTOREV SERIES: SCALE:	ISED FROM :1967 7.5 1:24000	LAT/LONG:	Vernon Rockville, CT 06066 41.8675 / -72.4493	INQUIRY#: RESEARCH I	4453324.4 DATE: 10/30/2015
	SCALL.	1.24000				

Citizens Block 28-36 PARK PL Vernon Rockville, CT 06066

Inquiry Number: 4453324.3 October 30, 2015

Certified Sanborn® Map Report



6 Armstrong Road, 4th Floor Shelton, Connecticut 06484 Toll Free: 800.352.0050 www.edrnet.com

Certified Sanborn® Map Report 10/30/15				
Site Name: Citizens Block 28-36 PARK PL Vernon Rockville, CT 06066	Client Name: Tighe & Bond 213 Court Street Middletown, CT 06457	EDR®		
EDR Inquiry # 4453324.3	Contact: Samantha Avis	•		

The Sanborn Library has been searched by EDR and maps covering the target property location as provided by Tighe & Bond were identified for the years listed below. The Sanborn Library is the largest, most complete collection of fire insurance maps. The collection includes maps from Sanborn, Bromley, Perris & Browne, Hopkins, Barlow, and others. Only Environmental Data Resources Inc. (EDR) is authorized to grant rights for commercial reproduction of maps by the Sanborn Library LLC, the copyright holder for the collection. Results can be authenticated by visiting www.edrnet.com/sanborn.

The Sanborn Library is continually enhanced with newly identified map archives. This report accesses all maps in the collection as of the day this report was generated.

Certified Sanborn Results:

Site Name:	Citizens Block
Address:	28-36 PARK PL
City, State, Zip:	Vernon Rockville, CT 06066
Cross Street:	
P.O. #	C1077
Project:	Citizens Block
Certification #	3C14-4102-AD0C

Maps Provided:

1961	1892
1946	1885
1921	
1911	
1903	
1897	

Sanborn® Library search results Certification # 3C14-4102-AD0C The Sanborn Library includes more than 1.2 million fire insurance maps from Sanborn, Bromley, Perris & Browne, Hopkins, Barlow and others which track historical property usage in approximately 12,000

Library of Congress
 University Publications of America
 EDR Private Collection

American cities and towns. Collections searched:

The Sanborn Library LLC Since 1866™

Limited Permission To Make Copies

Tighe & Bond (the client) is permitted to make up to FIVE photocopies of this Sanborn Map transmittal and each fire insurance map accompanying this report solely for the limited use of its customer. No one other than the client is authorized to make copies. Upon request made directly to an EDR Account Executive, the client may be permitted to make a limited number of additional photocopies. This permission is conditioned upon compliance by the client, its customer and their agents with EDR's copyright policy; a copy of which is available upon request.

Disclaimer - Copyright and Trademark notice

This Report contains certain information obtained from a variety of public and other sources reasonably available to Environmental Data Resources, Inc. It cannot be concluded from this Report that coverage information for the target and surrounding properties does not exist from other sources. NO WARRANTY EXPRESSED OR IMPLIED, IS MADE WHATSOEVER IN CONNECTION WITH THIS REPORT. ENVIRONMENTAL DATA RESOURCES, INC. SPECIFICALLY DISCLAIMS THE MAKING OF ANY SUCH WARRANTIES, INCLUDING WITHOUT LIMITATION, MERCHANTABILITY OR FITNESS FOR A PARTICULAR USE OR PURPOSE. ALL RISK IS ASSUMED BY THE USER. IN NO EVENT SHALL ENVIRONMENTAL DATA RESOURCES, INC. BE LIABLE TO ANYONE, WHETHER ARISING OUT OF ERRORS OR OMISSIONS, NEGLIGENCE, ACCIDENT OR ANY OTHER CAUSE, FOR ANY LOSS OF DAMAGE, INCLUDING, WITHOUT LIMITATION, SPECIAL, INCIDENTAL CONSEQUENTIAL, OR EXEMPLARY DAMAGES. ANY LIABILITY ON THE PART OF ENVIRONMENTAL DATA RESOURCES, INC. IS STRICTLY LIMITED TO A REFUND OF THE AMOUNT PAID FOR THIS REPORT. Purchaser accepts this Report "AS IS". Any analyses, estimates, ratings, environmental risk for any property. Only a Phase I Environmental Site Assessment performed by an environmental professional can provide information regarding the environmental risk for any property. Additionally, the information provided in this Report is not to be construed as legal advice.

Copyright 2015 by Environmental Data Resources, Inc. All rights reserved. Reproduction in any media or format, in whole or in part, of any report or map of Environmental Data Resources, Inc., or its affiliates, is prohibited without prior written permission.

EDR and its logos (including Sanborn and Sanborn Map) are trademarks of Environmental Data Resources, Inc. or its affiliates. All other trademarks used herein are the property of their respective owners.

Sanborn Sheet Thumbnails

This Certified Sanborn Map Report is based upon the following Sanborn Fire Insurance map sheets.



1961 Source Sheets







Volume 1, Sheet 2

10

Volume 1, Sheet 4

1946 Source Sheets







Volume 1, Sheet 2

Volume 1, Sheet 2

Volume 1, Sheet 3

Volume 1, Sheet 4


1921 Source Sheets



Volun

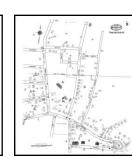
1911 Source Sheets



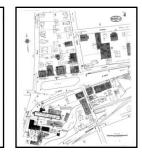


Volume 1, Sheet 4

Volume 1, Sheet 7



Volume 1, Sheet 9



Volume 1, Sheet 4

1903 Source Sheets





Volume 1, Sheet 4

Volume 1, Sheet 7

1897 Source Sheets





Volume 1, Sheet 3

Volume 1, Sheet 4

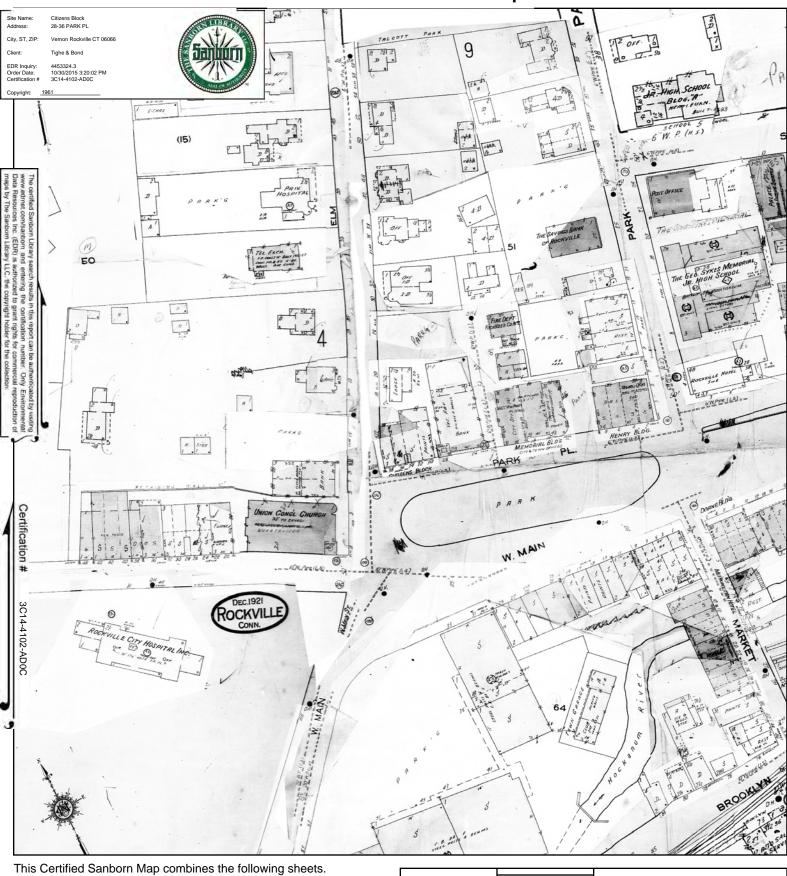
1892 Source Sheets

Volume 1, Sheet 3

1885 Source Sheets



Volume 1, Sheet 3

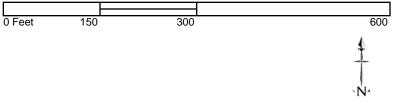


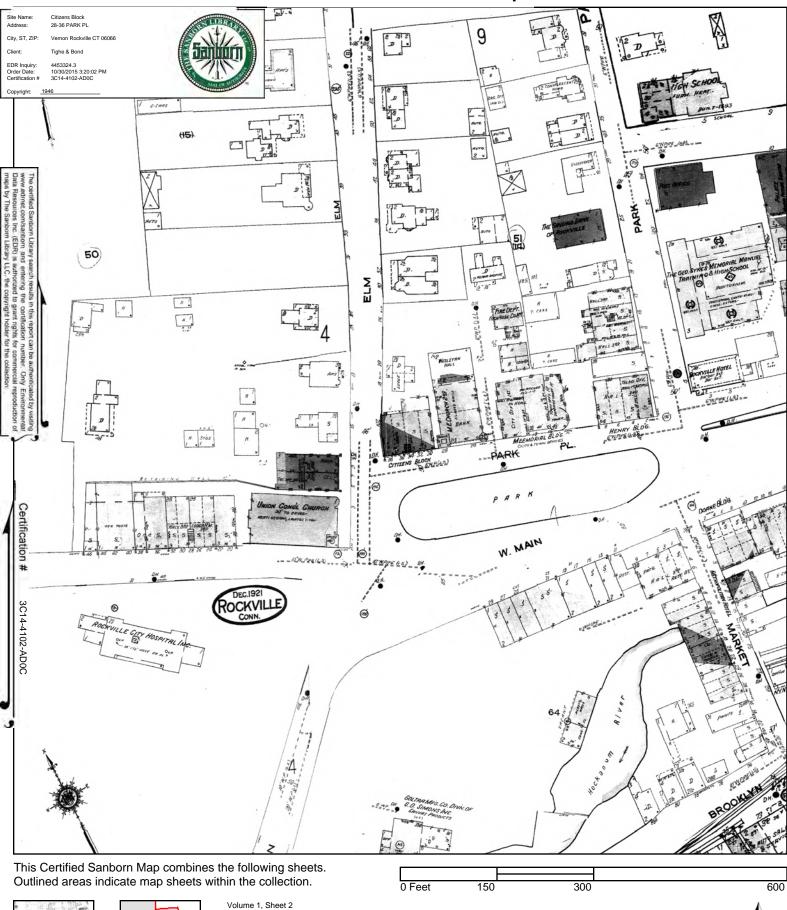
This Certified Sanborn Map combines the following sheets Outlined areas indicate map sheets within the collection.







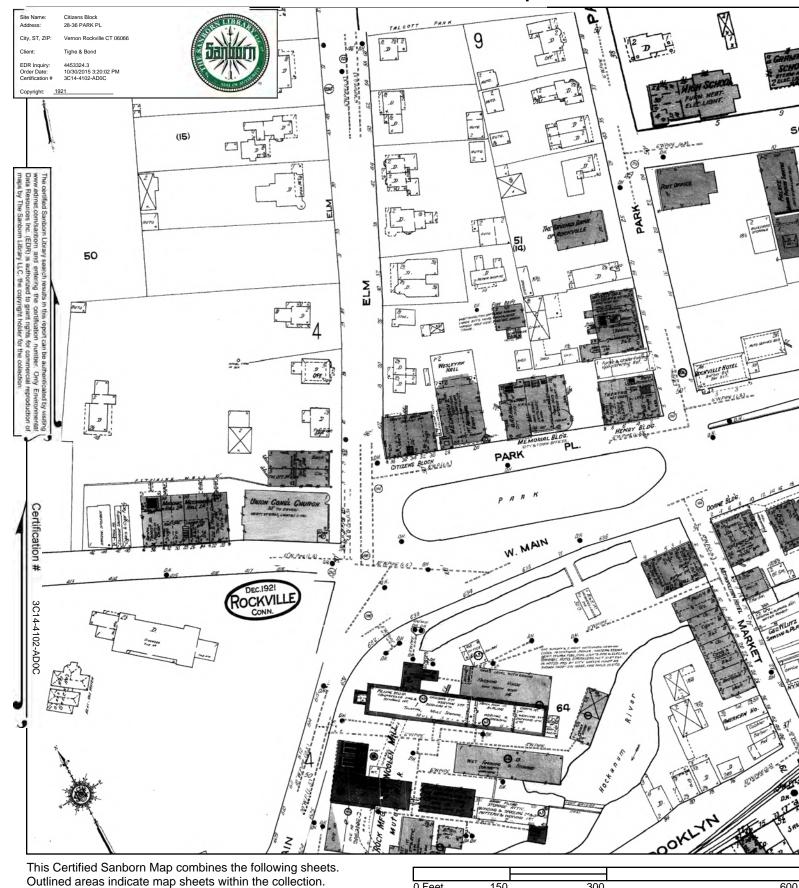






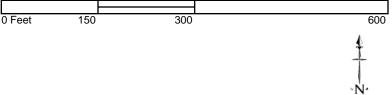
Volume 1, Sheet 2 Volume 1, Sheet 3 Volume 1, Sheet 4

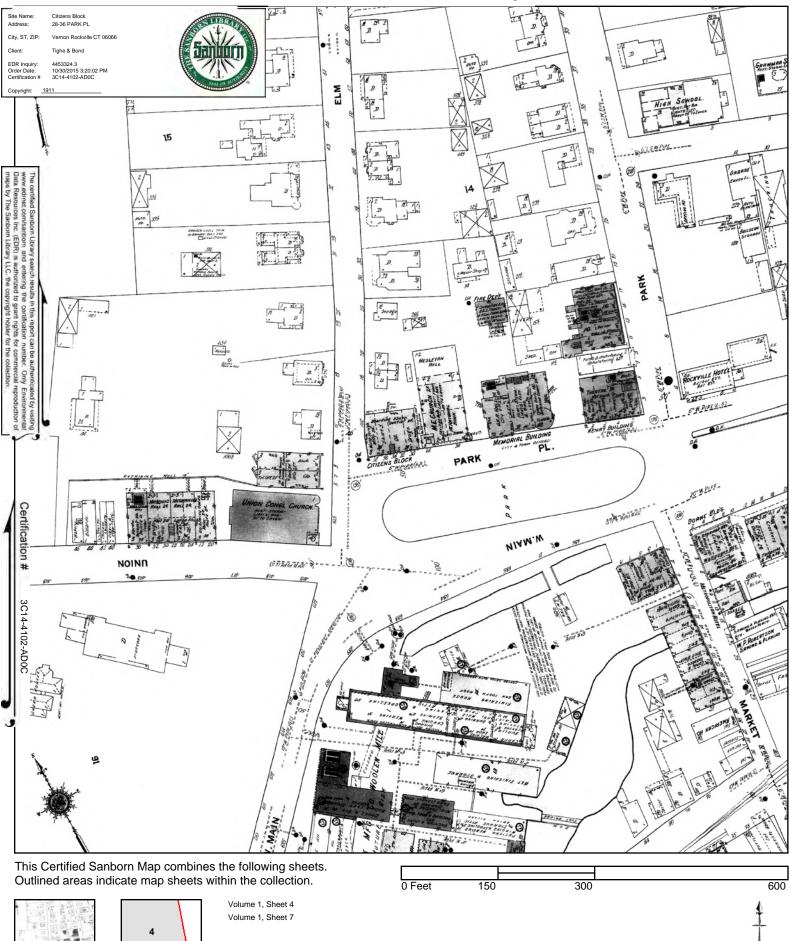
N





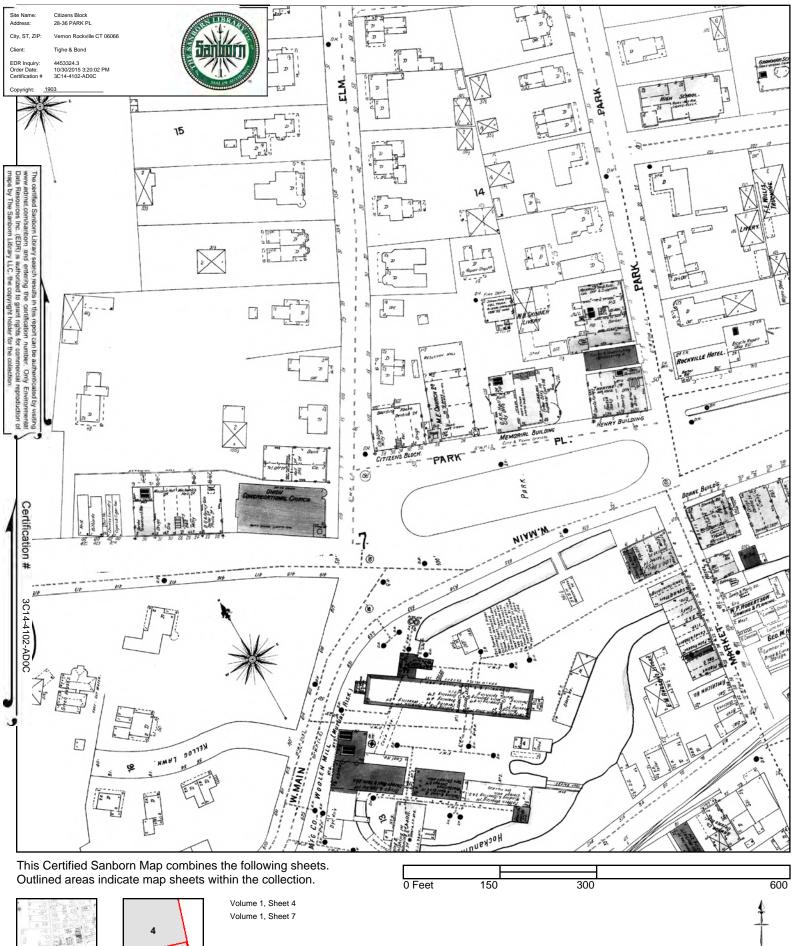






7

Ň



7

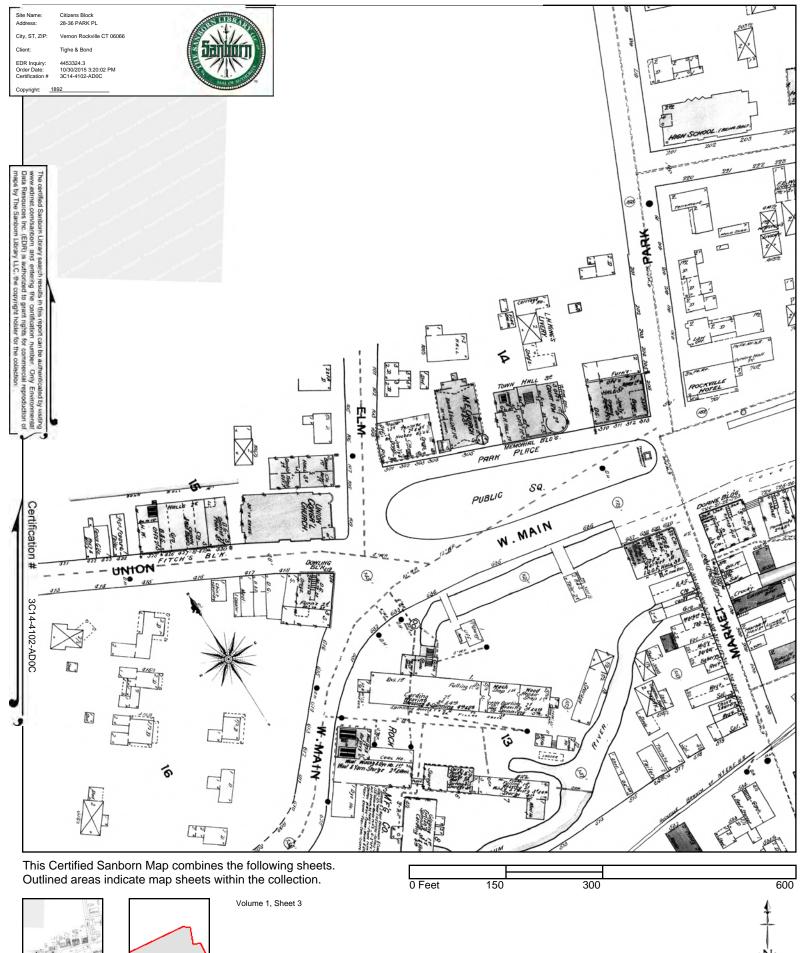
4453324 - 3 page 9

N.



4

3



3

